

# CHAMBLISS FARM

An Agricultural and Recreational Investment Opportunity

550± Total Acres | \$2,035,000.00 Jefferson County, Arkansas



### AGRICULTURE | RECREATION | TIMBERLAND

Traditional Brokerage + Sealed Bids + Consulting

LICENSED IN ARKANSAS, LOUISIANA, MISSISSIPPI, AND TENNESSEE



### CHAMBLISS FARM

#### QUICK FACTS

### Acreage

550± total acres

#### **Farmland**

371.44± tillable acres

#### Location

Jefferson County, Arkansas

### Irrigation

Four wells

#### Recreation

Deer, squirrel, and rabbit hunting with the potential for waterfowl hunting.

#### Access

County Line Road, McEntire Road, and Wheeler Chapel Road

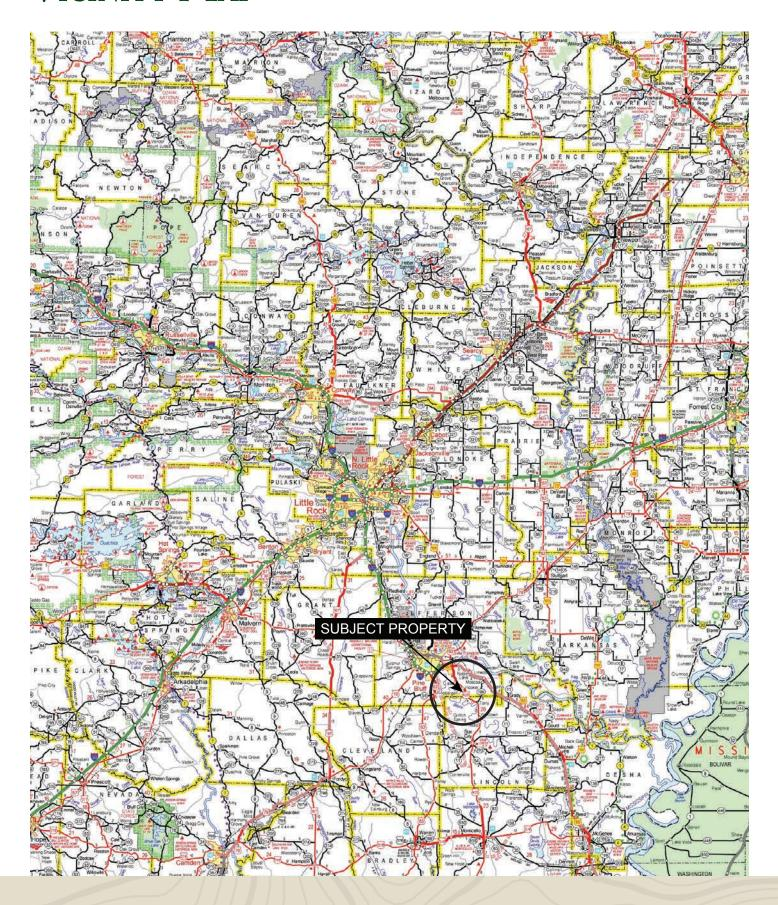
### **Offering Price**

\$2,035,000.00





# VICINITY MAP



### PROPERTY DESCRIPTION

#### CHAMBLISS FARM

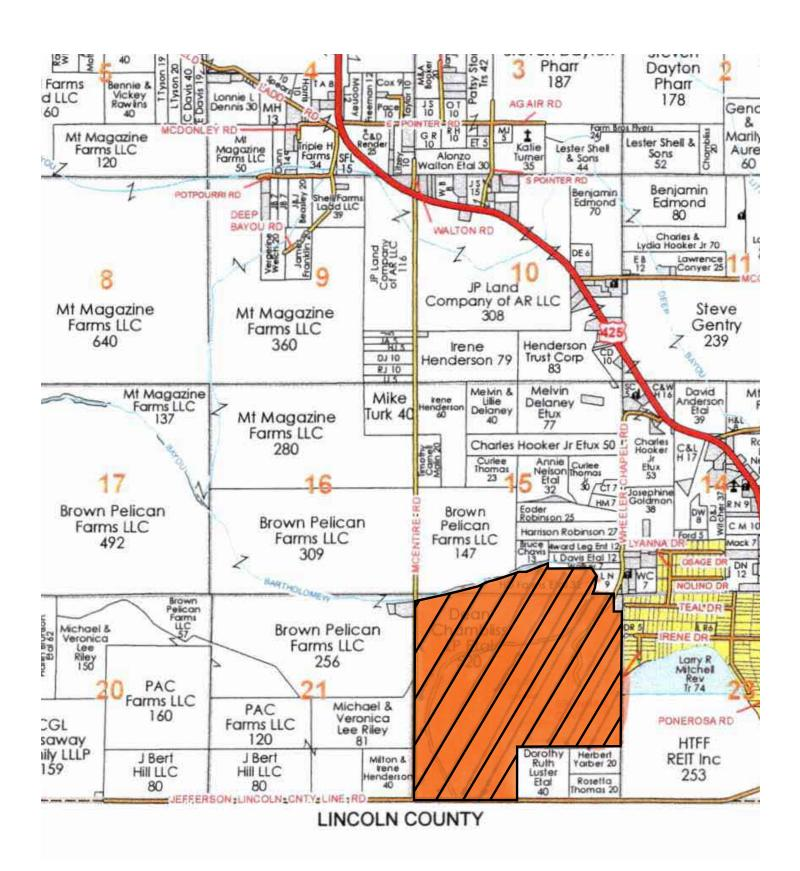
The Chambliss Farm consists of approximately 550± acres located in Jefferson County, Arkansas southeast of the town of Pine Bluff. The Farm Service Agency office reports a total of 371.44± cropland acres that are all irrigated except for 61.98± acres. The irrigation infrastructure consists of four diesel turbine wells, and Bayou Bartholomew bisects the farm which provides surface water opportunities. The tillable acreage has a historical crop rotation of corn, rice, and soybeans, and is leased to M & D Farm Partnership. The crop share is 80 / 20 with the landowner having no expense in the crop

and the contract expires December 31, 2026. There are also 20.83± acres enrolled in the Conservation Reserve Program that provides additional annual income to the landowner.

The farm has great access from County Line Road, McEntire Road and Wheeler Chapel Road. With just over 175± acres in hardwoods, bayou, and CRP the property offers good deer, squirrel, and rabbit hunting. Additionally, the fields could be improved to offer waterfowl hunting.

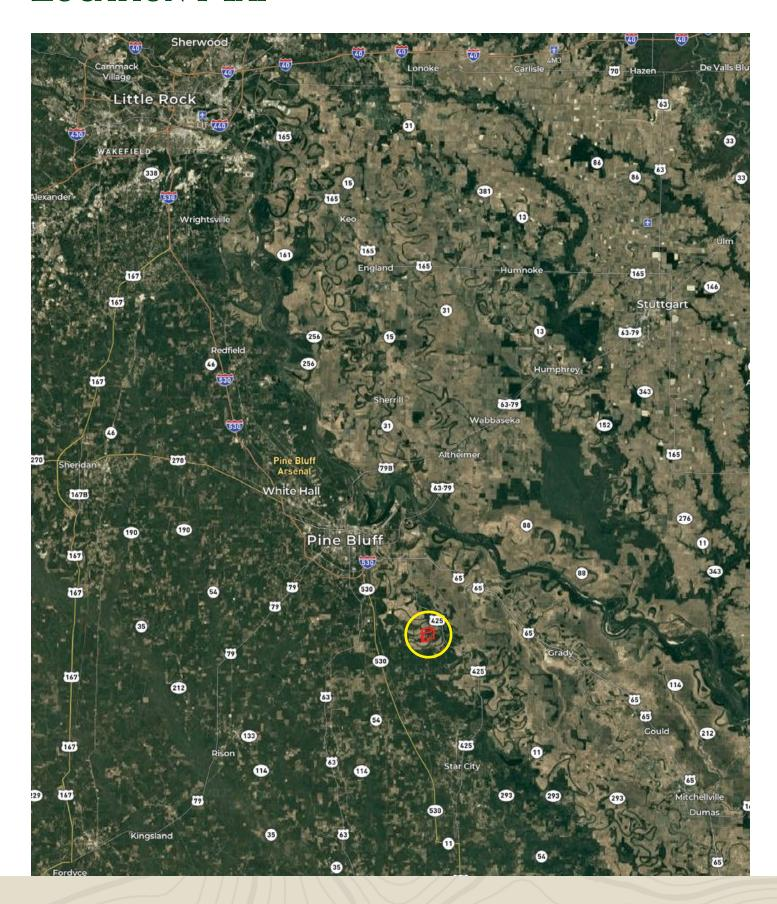


### OWNERSHIP MAP

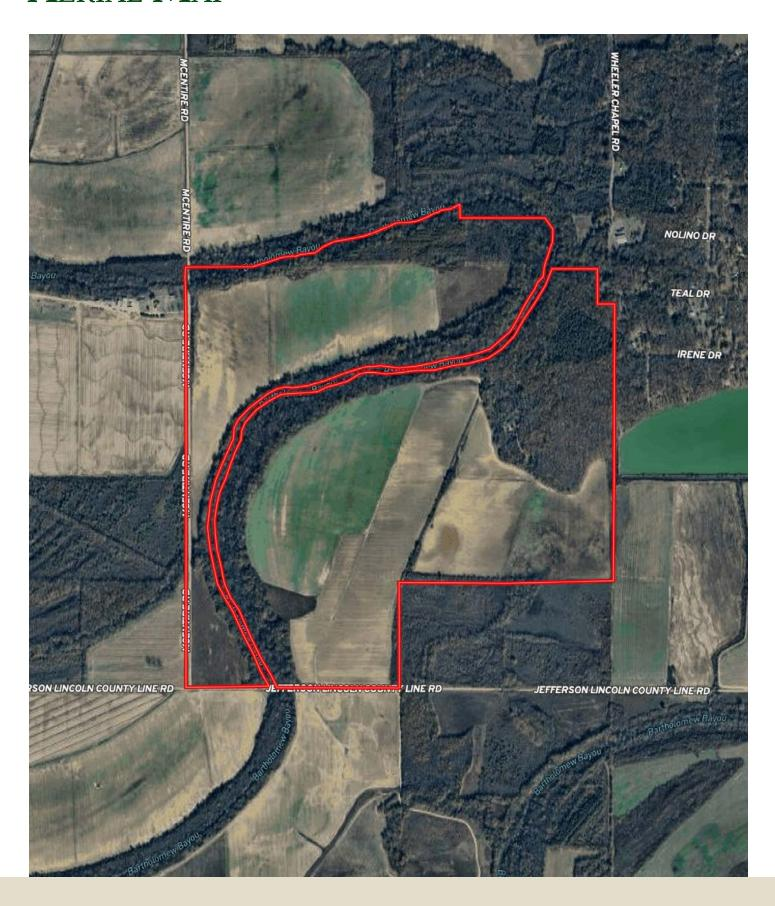




# LOCATION MAP



# AERIAL MAP





## LOCATION & ACCESS

Pine Bluff, Arkansas; Jefferson County; Eastern Region of Arkansas

Mileage Chart

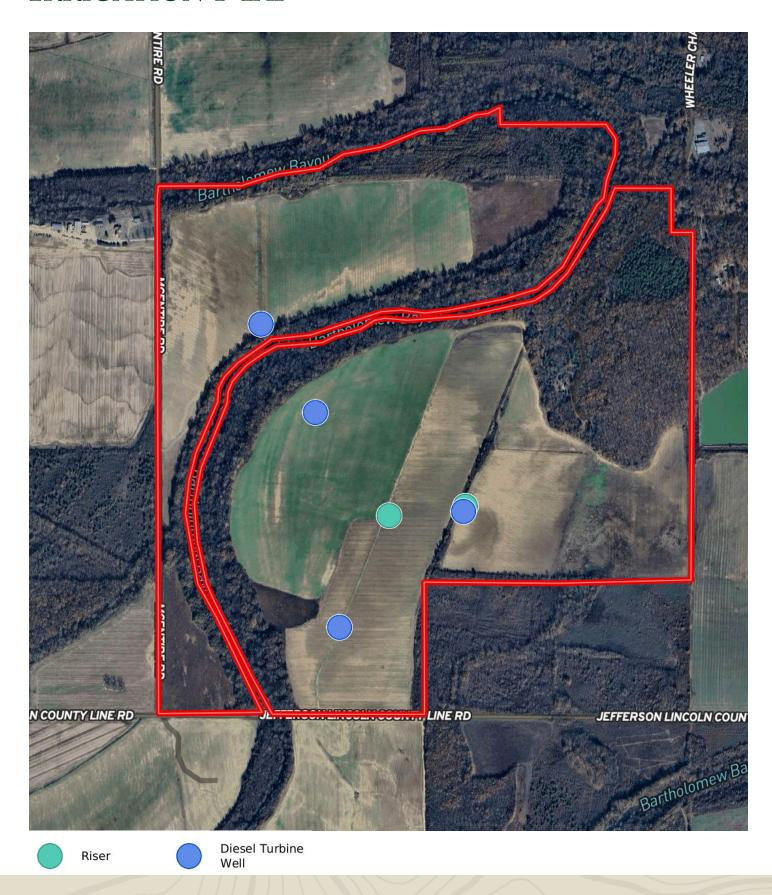
Pine Bluff 13 miles
Star City 15 miles
Stuttgart 40 miles
DeWitt 57 miles
Little Rock 60 miles


The farm has great access from County Line Road, McEntire Road, and Wheeler Chapel Road.





# IRRIGATION MAP







## FARM INFORMATION

#### Irrigation

The tillable acreage is irrigated by four wells, with the exception of 61.98± acres. See irrigation map within this offering brochure for more details.

#### Soils

Class II: 61% Class III: 39%

#### **Farm Bases**

Please see attached Farm Service Agency (FSA) 156EZ within this brochure.

#### **Farming Contract**

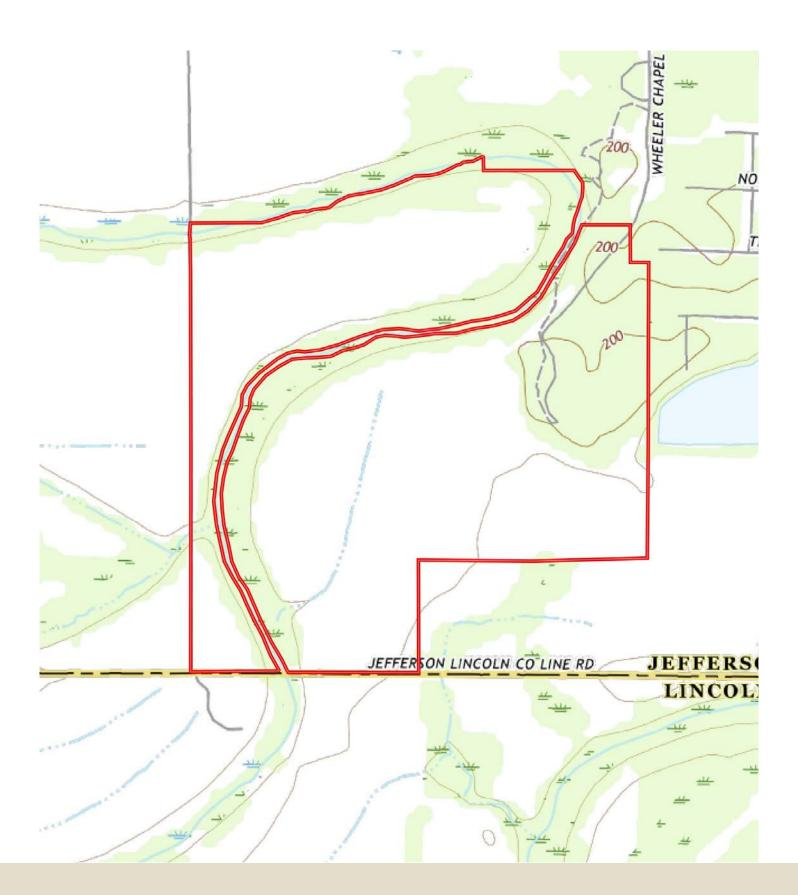
The tillable acreage is leased to M & D Farm Partnership on a crop share through a written lease that terminates on December 31st, 2026. The crop share is 80 / 20 with the landowner having no expense in the crop. A copy of the lease can be provided to qualified buyers.

#### Conservation Reserve Program (CRP)

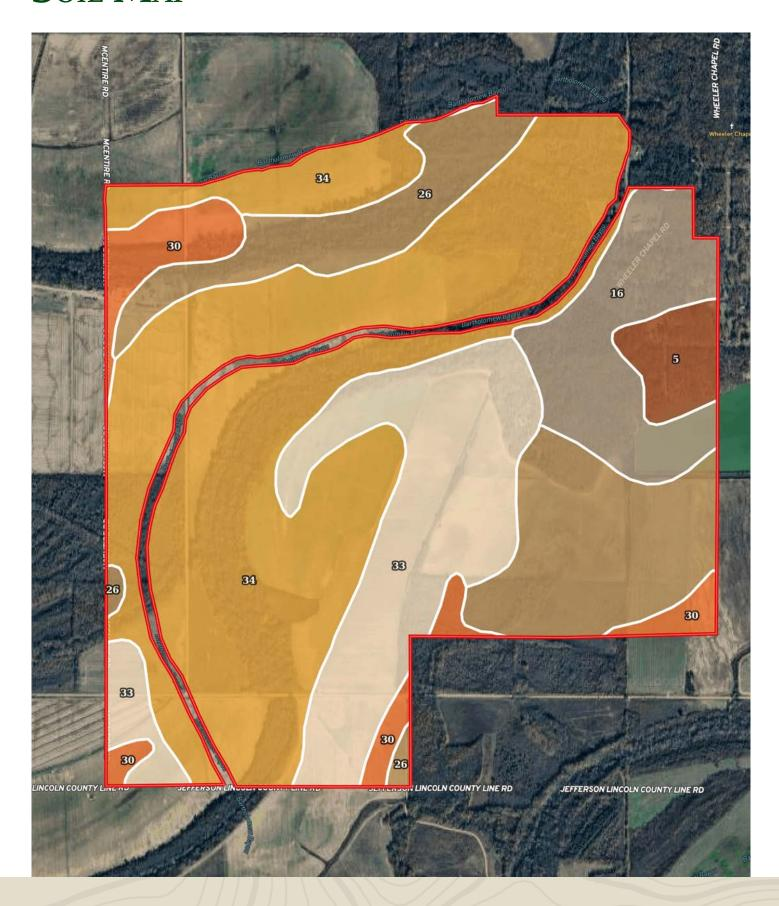
Farm Number	Tract Number	<b>Expiration Date</b>	Field Number	Acreage	Rental Rate	Payment
3097	8280	9/30/31	3	4.33	\$127.98	\$554.15
3097	8280	9/30/31	4	2.22	\$127.98	\$284.12
3097	8280	9/30/31	5	2.50	\$127.98	\$319.95
3097	7988	9/30/33	1	9.06	\$71.00	\$643.26
3097	1430	9/30/34	1	2.72	\$64.00	\$174.08
Total				20.83		\$1,975.56



## TOPOGRAPHY MAP



# SOIL MAP



### SOIL MAP KEY

SOIL CODE	SOIL DESCRIPTION	ACRES	%	CPI	NCCPI	CAP
34	Rilla silt loam, 1 to 3 percent slopes	267.2 8	46.32	0	86	2e
26	Perry clay, 0 to 1 percent slopes	105.0	18.2	0	48	3w
33	Rilla silt loam, 0 to 1 percent slopes	104.1 6	18.05	0	85	2e
16	Grenada silt loam, 3 to 8 percent slopes	54.02	9.36	0	57	Зе
30	Portland clay, 0 to 1 percent slopes	30.74	5.33	0	56	3w
5	Calloway silt loam, 1 to 3 percent slopes	15.77	2.73	0	63	2e
TOTALS		576.9 8(*)	100%	5 <b>-</b> 5	73.96	2.33

<sup>(\*)</sup> Total acres may differ in the second decimal compared to the sum of each acreage soil. This is due to a round error because we only show the acres of each soil with two decimal.



- (c) climatic limitations (e) susceptibility to erosion
- (s) soil limitations within the rooting zone (w) excess of water

## RESOURCES & PRICE

#### **Mineral Rights**

All mineral rights owned by the Seller, if any, shall transfer to the Buyer.

#### **Real Estate Taxes**

Parcel Number	Acreage	Est. Real Estate Tax
001-12330-000	519.67	\$4,707.89
001-12260-001	31.85	\$88.27
Total	551.52	\$4,796.16

#### **Offering Price**

\$2,035,000.00 (\$3,700.00 / acre)

To learn more about the Chambliss Farm or to schedule a property tour, contact Gar Lile or Gardner Lile of Lile Real Estate, Inc.

Gar Lile 501.920.7015 (m) glile@lilerealestate.com

Gardner Lile 501.658.9275 (m) gardner@lilerealestate.com





USDA United States Department of Agriculture Farm Service Agency

FARM: 3097

Prepared: 12/3/24 1:32 PM CST

Crop Year: 2025

Form: FSA-156EZ

See Page 3 for non-discriminatory Statements.

**Abbreviated 156 Farm Record** 

Operator Name : DEAN CHAMBLISS LIMITED PARTNERSHIP

CRP Contract Number(s) : 11078A, 11127A, 11252A, 11307A

**Recon ID** : 05-069-2011-26

Transferred From : None
ARCPLC G//F Eligibility : Eligible

	Farm Land Data								
Farmland	Cropland	DCP Cropland	WBP	EWP	WRP	GRP	Sugarcane	Farm Status	Number Of Tracts
35.63	20.83	20.83	0.00	0.00	0.00	0.00	0.0	Active	3
State Conservation	Other Conservation	Effective DCP	ctive DCP Cropland		Cropped	CRP	MPL	DCP Ag.Rel. Activity	SOD
0.00	0.00	0.00	ı	0.	00	20.83	0.00	0.00	0.00

Crop Election Choice					
ARC Individual ARC County Price Loss Coverage					
None	None	None			

DCP Crop Data								
Crop Name	Base Acres	CCC-505 CRP Reduction Acres	PLC Yield	HIP				
Wheat	0.00	1.30	0					
Soybeans	0.00	3.20	0					
Seed Cotton	0.00	4.50	0					

TOTAL 0.00 9.00

#### **NOTES**

Tract Number : 1430

Description : L/13

FSA Physical Location : ARKANSAS/JEFFERSON
ANSI Physical Location : ARKANSAS/JEFFERSON

BIA Unit Range Number :

**HEL Status** : HEL determinations not completed for all fields on the tract

Wetland Status : Wetland determinations not complete

WL Violations : None

Owners : DEAN CHAMBLISS LIMITED PARTNERSHIP

Other Producers : None Recon ID : None

	Tract Land Data							
Farm Land	Cropland	DCP Cropland	WBP	EWP	WRP	GRP	Sugarcane	
8.59	2.72	2.72	0.00	0.00	0.00	0.00	0.0	

United States Department of Agriculture
Farm Service Agency

**Abbreviated 156 Farm Record** 

Form: FSA-156EZ

FARM: 3097

Prepared: 12/3/24 1:32 PM CST

Crop Year: 2025

#### Tract 1430 Continued ...

State Conservation	Other Conservation	Effective DCP Cropland	Double Cropped	CRP	MPL	DCP Ag. Rel Activity	SOD
0.00	0.00	0.00	0.00	2.72	0.00	0.00	0.00

DCP Crop Data					
Crop Name	Base Acres	CCC-505 CRP Reduction Acres	PLC Yield		

#### **NOTES**

Tract Number : 7988

Description : L/13

FSA Physical Location : ARKANSAS/JEFFERSON
ANSI Physical Location : ARKANSAS/JEFFERSON

BIA Unit Range Number :

**HEL Status** : HEL determinations not completed for all fields on the tract

Wetland Status : Wetland determinations not complete

WL Violations : None

Owners : DEAN CHAMBLISS LIMITED PARTNERSHIP

Other Producers : None
Recon ID : None

	Tract Land Data							
Farm Land	Cropland	DCP Cropland	WBP	EWP	WRP	GRP	Sugarcane	
14.17	9.06	9.06	0.00	0.00	0.00	0.00	0.0	
State Conservation	Other Conservation	Effective DCP Cropland	Double Cropped	CRP	MPL	DCP Ag. Rel Activity	SOD	
0.00	0.00	0.00	0.00	9.06	0.00	0.00	0.00	

DCP Crop Data						
Crop Name	Base Acres	CCC-505 CRP Reduction Acres	PLC Yield			
Wheat	0.00	1.30	0			
Soybeans	0.00	3.20	0			
Seed Cotton	0.00	4.50	0			

TOTAL 0.00 9.00

#### NOTES

**United States Department of Agriculture** Farm Service Agency

**Abbreviated 156 Farm Record** 

Form: FSA-156EZ

**FARM: 3097** 

Prepared: 12/3/24 1:32 PM CST

Crop Year: 2025

: 8280 **Tract Number** 

Description

: ARKANSAS/JEFFERSON **FSA Physical Location ANSI Physical Location** : ARKANSAS/JEFFERSON

**BIA Unit Range Number** 

**HEL Status** : HEL determinations not completed for all fields on the tract

**Wetland Status** : Wetland determinations not complete

**WL Violations** 

DEAN CHAMBLISS LIMITED PARTNERSHIP Owners

Other Producers : None

: 05-069-2011-22 Recon ID

	Tract Land Data							
Farm Land	Cropland	DCP Cropland	WBP	EWP	WRP	GRP	Sugarcane	
12.87	9.05	9.05	0.00	0.00	0.00	0.00	0.0	
State Conservation	Other Conservation	Effective DCP Cropland	Double Cropped	CRP	MPL	DCP Ag. Rel Activity	SOD	
0.00	0.00	0.00	0.00	9.05	0.00	0.00	0.00	

DCP Crop Data							
Crop Name	Base Acres	CCC-505 CRP Reduction Acres	PLC Yield				

#### **NOTES**

In accordance with Federal civil rights law and U.S. Department of Agriculture (USDA) civil rights regulations and policies, the USDA, its Agencies, offices, and employees, and institutions participating in or administering USDA programs are prohibited from discriminating based on race, color, national origin, religion, sex, gender identity (including gender expression), sexual orientation, disability, age, marital status, family/parental status, income derived from a public assistance program, political beliefs, or reprisal or retaliation for prior civil rights activity, in any program or activity conducted or funded by USDA (not all bases apply to all programs). Remedies and complaint filing deadlines vary by program or incident.

Persons with disabilities who require alternative means of communication for program information (e.g., Braille, large print, audiotape, American Sign Language, etc.) should contact the responsible Agency or USDA's TARGET Center at (202) 720-2600 (voice and TTY) or contact USDA through the Federal Relay Service at (800) 877-8339. Additionally, program information may be made available in languages other than English.

To file a program discrimination complaint, complete the USDA Program Discrimination Complaint Form, AD-3027, found online at <a href="http://www.ascr.usda.gov/complaint-filing\_cust.html">http://www.ascr.usda.gov/complaint-filing\_cust.html</a> and at any USDA office or write a letter addressed to USDA and provide in the letter all of the information requested in the form. To request a copy of the complaint form, call (866) 632-9992. Submit your completed form or letter to USDA by: (1) mail: U.S. Department of Agriculture Office of the Assistant Secretary for Civil Rights 1400 Independence Avenue, SW Washington, D.C. 20250-9410; (2) fax: (202) 690-7442; or (3) e-mail: program.intake@usda.gov. USDA is an equal opportunity provider, employer, and lender.

USDA United States Department of Agriculture Farm Service Agency

FARM: 3837

Prepared: 12/3/24 1:32 PM CST

Crop Year: 2025

Form: FSA-156EZ

See Page 4 for non-discriminatory Statements.

**Abbreviated 156 Farm Record** 

Operator Name : M & D FARMS

CRP Contract Number(s) : None

Recon ID : 05-069-2021-52

Transferred From : None
ARCPLC G/I/F Eligibility : Eligible

Tract Number : 1984

Description : L/14

FSA Physical Location : ARKANSAS/JEFFERSON ANSI Physical Location : ARKANSAS/JEFFERSON

BIA Unit Range Number :

HEL Status : NHEL: No agricultural commodity planted on undetermined fields

Wetland Status : Tract contains a wetland or farmed wetland

WL Violations : None

Owners : DEAN CHAMBLISS LIMITED PARTNERSHIP

Other Producers : None Recon ID : None

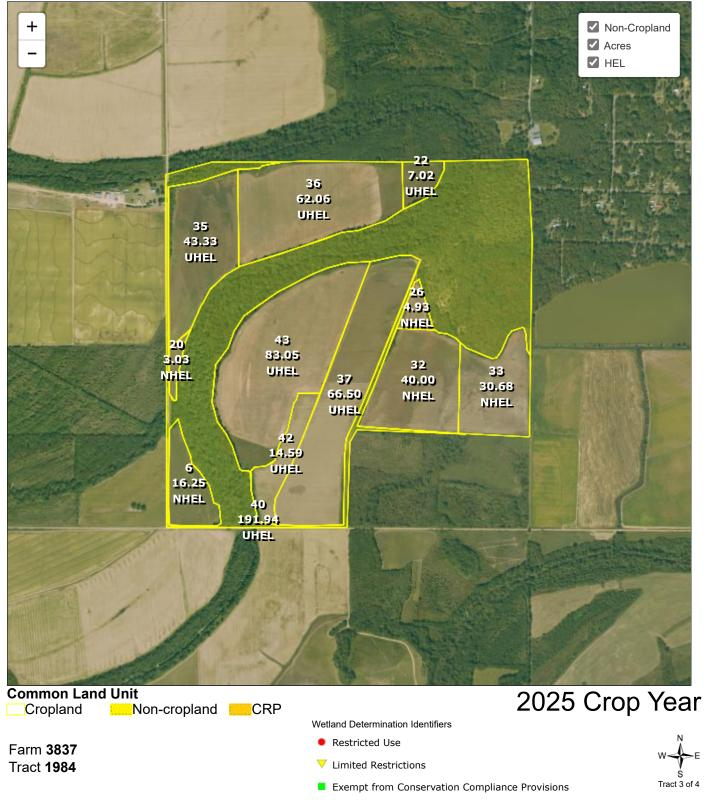
Tract Land Data								
Farm Land	Cropland	DCP Cropland	WBP	EWP	WRP	GRP	Sugarcane	
563.38	371.44	371.44	0.00	0.00	0.00	0.00	0.0	
State Conservation	Other Conservation	Effective DCP Cropland	Double Cropped	CRP	MPL	DCP Ag. Rel Activity	SOD	
0.00	0.00	371.44	5.10	0.00	0.00	0.00	0.00	

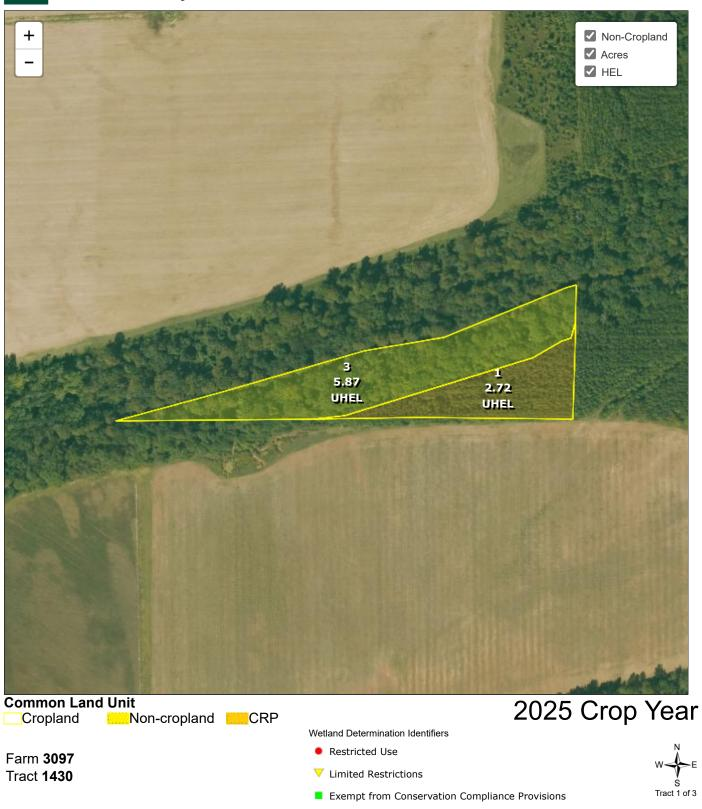
DCP Crop Data						
Crop Name	Base Acres	CCC-505 CRP Reduction Acres	PLC Yield			
Wheat	26.29	0.00	35			
Corn	1.72	0.00	87			
Grain Sorghum	2.23	0.00	54			
Soybeans	126.99	0.00	26			
Rice-Long Grain	186.60	0.00	5706			
Rice-Medium Grain	6.71	0.00	4588			

TOTAL 350.54 0.00

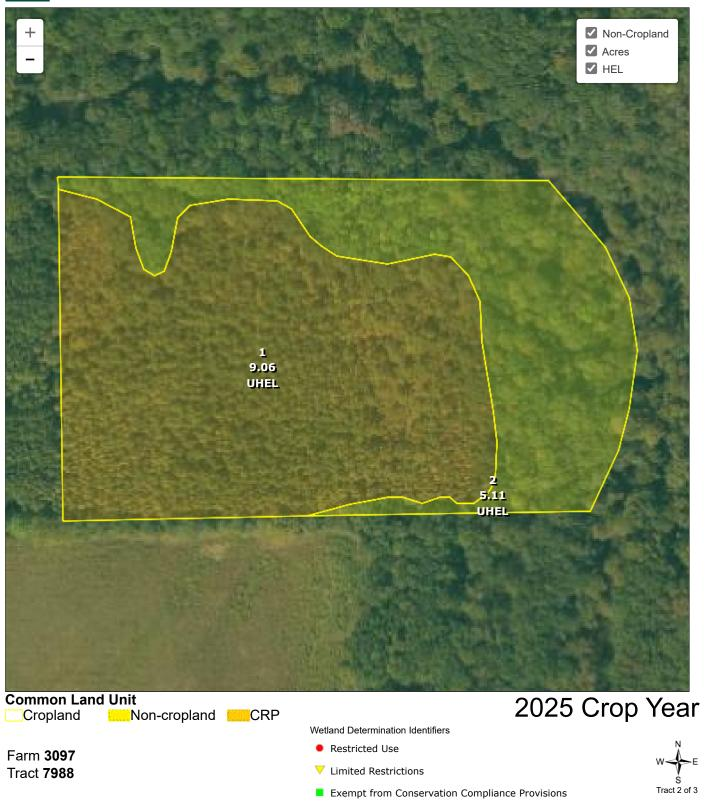
NOTES

## USDA Jefferson County, Arkansas





## USDA Jefferson County, Arkansas





DISCLOSURE STATEMENT: Lile Real Estate, Inc. is the listing agency for the owner of the property described within this offering brochure. A representative of Lile Real Estate, Inc. must be present to conduct a showing. The management of Lile Real Estate, Inc. respectfully requests that interested parties contact us in advance to schedule a proper showing and do not attempt to tour or trespass on the property on their own. Thank you for your cooperation. Some images shown within this offering brochure are used for representative purposes and may not have been taken on location at the subject property. This offering is subject to errors, omissions, change or withdrawal without notice. All information provided herein is intended as a general guideline and has been provided by sources

deemed reliable, but the accuracy of which we cannot guarantee.

## Connecting Land Buyers and Sellers Since 1993.

Lile Real Estate is a dedicated team of professionals with an in-depth understanding and a network of qualified buyers within the Mid-South and across the country. For over 30 years, we've connected land sellers with buyers in Arkansas, Louisiana, Mississippi, and Tennessee. In the last five years alone, we surpassed \$500 million in sales. You can be a part of that success story.









For more information or to schedule a property tour, contact:

GAR LILE

501.920.7015 (m) glile@lilerealestate.com

GARDNER LILE

501.658.9275 (m) gardner@lilerealestate.com Scan for more info





401 Autumn Road Little Rock, AR 72211

WWW.LILEREALESTATE.COM



501.374.3411 (Office) 501.421.0031 (Fax)

INFO@LILEREALESTATE.COM