


SILK **80**

An Agricultural and Recreational Investment Opportunity


80± Total Acres | \$600,000.00 Jefferson County, Arkansas



AGRICULTURE | RECREATION | TIMBERLAND

Traditional Brokerage + Sealed Bids + Consulting

LICENSED IN ARKANSAS, LOUISIANA, MISSISSIPPI, AND TENNESSEE



SILK 80

QUICK FACTS

Acreage

80± total acres
78± tillable acres

Location

Wabbaseka, Arkansas

Irrigation

One eight-inch electric submersible well

Notable Features & Improvements

- Bayou Meto WMA frontage
- Precision-leveled
- New irrigation well installed September 2024
- 16 ft. pit installed October 2024

Access

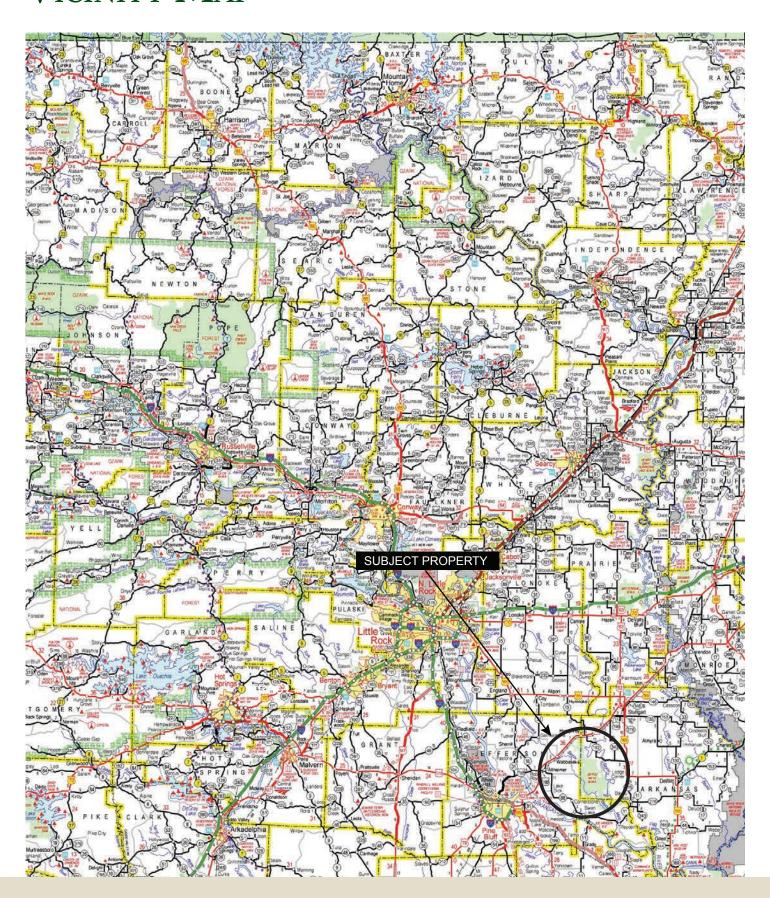
Mulberry Grove Road

Offering Price

\$600,000.00



VICINITY MAP



PROPERTY DESCRIPTION

SILK 80

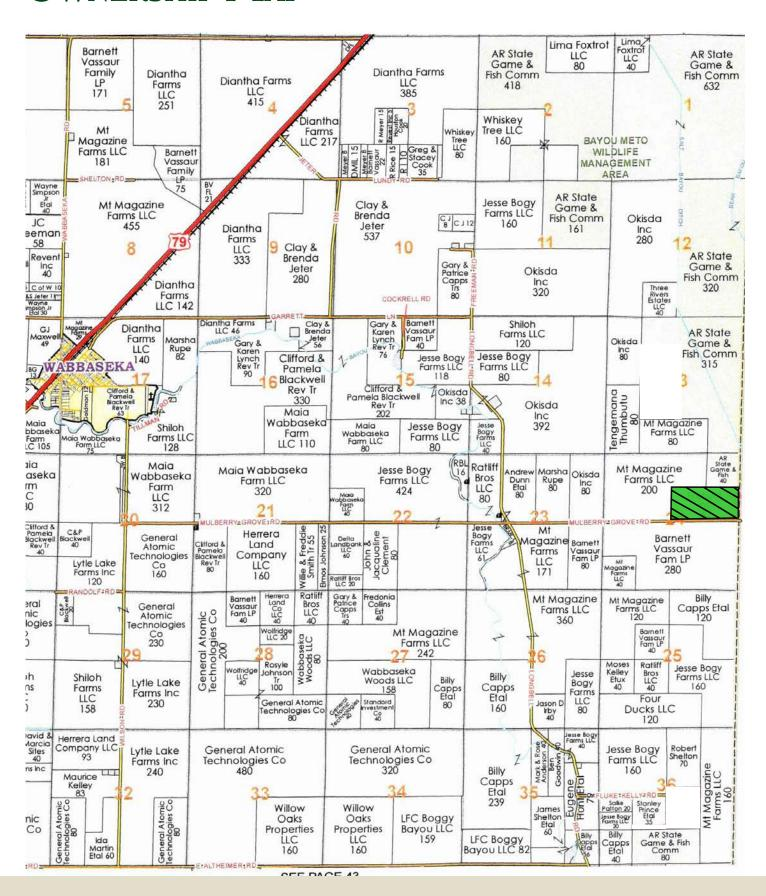
The Silk 80 is located in Jefferson County, Arkansas near Wabbaseka and offers an excellent agricultural and recreational investment opportunity. The tract offers a unique opportunity to acquire an improved, income producing farm located in an excellent waterfowl hunting area. Of the 80± acres, 78± are considered improved tillable acres and precision-leveled. All of the tillable acreage is irrigated with an eight-inch electric submersible well that was installed in September 2024. The well is located in the southwestern corner of the property.

Excellent waterfowl hunting opportunities exist on the property due to the half a mile of frontage along the Bayou Meto WMA

along the northeastern and eastern border of the property. The current owner has made several improvements to further improve hunting opportunities, including installing two 25 ft. steel pipes with steel water control structures and installing a 16 ft. pit for field hunting. Other improvements include re-ditching the exterior drainage ditches, building up existing road pads by approximately three ft., installing a 40 ft. gate at the entrance, and adding a graveled area for parking. Additionally, in February of 2025, approximately 700 – 1,000 cedar trees will be planted along the southern boundary / Mulberry Grove Road.



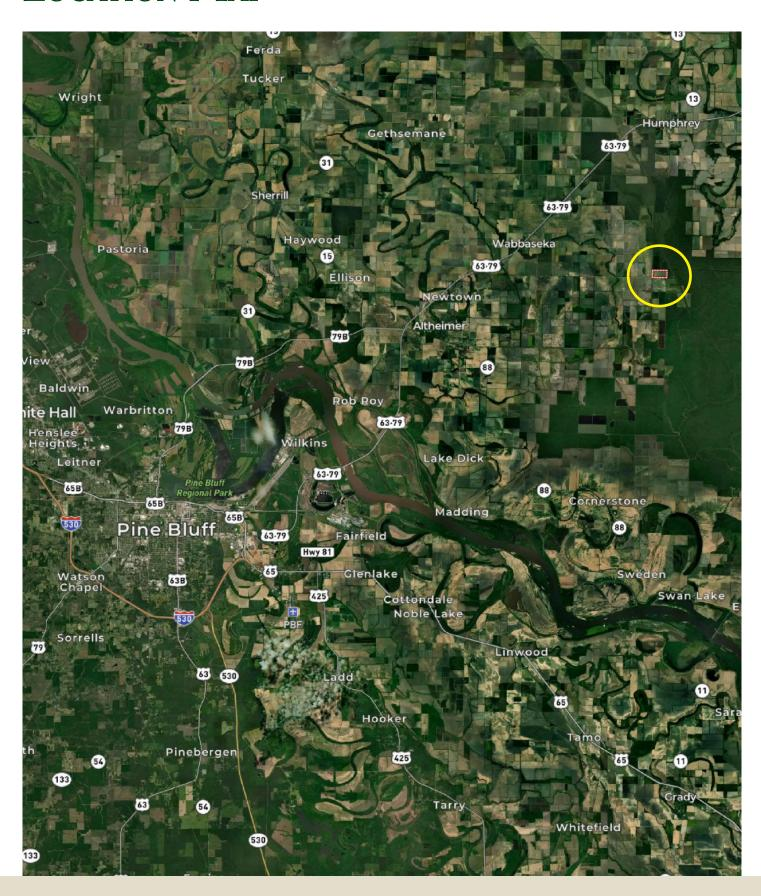
OWNERSHIP MAP







LOCATION MAP



AERIAL MAP







LOCATION & ACCESS

Wabbaseka, Jefferson County, Arkansas Eastern Region of Arkansas

Mileage Chart

Stuttgart, AR 18 Miles Little Rock, AR 112 Miles Memphis, TN 133 Miles

Excellent access via Mulberry Grove Road.













IMPROVEMENTS

All improvements were worked on from August 2024 through February 2025.

- Re-ditched exterior drainage ditches
- Built existing road pads on north, east, and south boundaries up by approximately three ft. – improving access, drainage and water control.
- Installed two 25 ft. steel pipes with steel water control structures
- Installed new eight-inch 40hp electric submersible well
- Installed new 16 ft. duck pit
- Installed new 40 ft. gate and gravel parking pad at southwest corner / property entrance
- 700 1,000 cedar trees will be planted on the south border along Mulberry Grove Road











FARM INFORMATION

Soils

Class II: 16% Class III: 5% Class IV: 79%

Irrigation

All of the tillable acres are irrigated with one eight-inch electric submersible well. See the irrigation map in this brochure for more information.

Farming Contract

Rented for the 2025 crop year on a crop share agreement with Jet Ag.


Farm Bases

Copies of the Farm Service Agency (FSA) 156EZ can be found in this brochure.





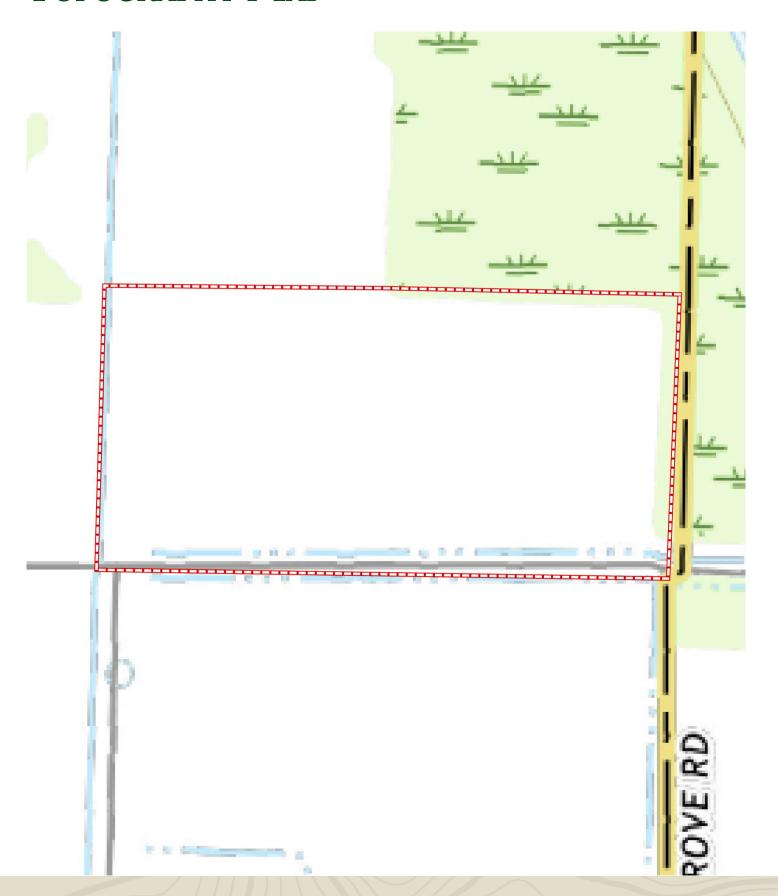
IRRIGATION MAP



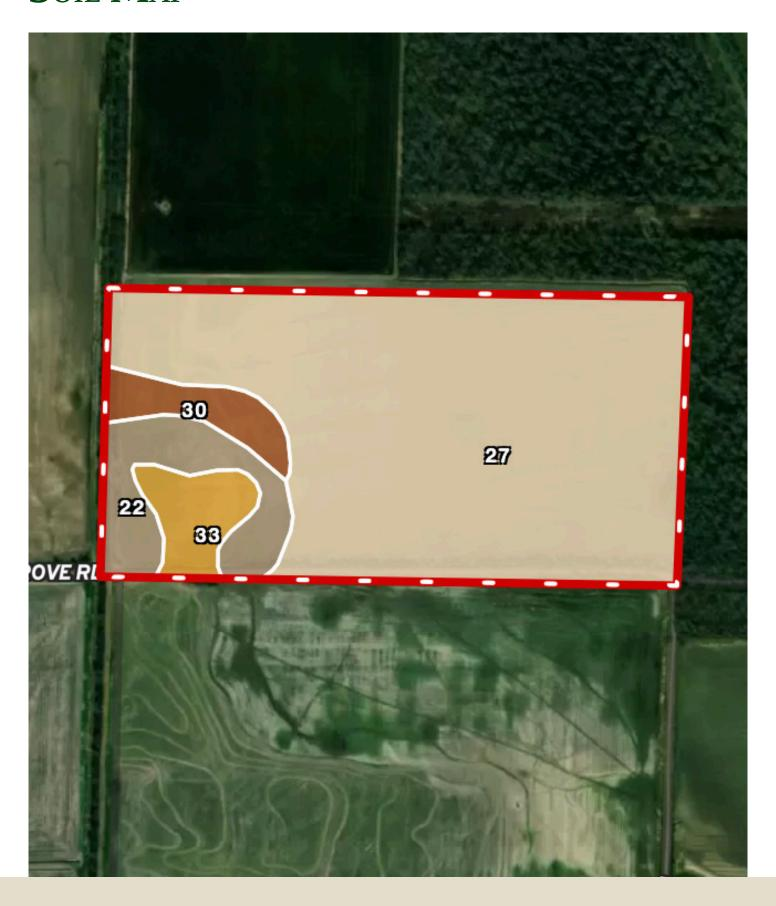




Topography Map



SOIL MAP




SOIL MAP KEY

SOIL CODE	SOIL DESCRIPTION	ACRES	%	СРІ	NCCPI	CAP
27	Perry clay, 0 to 1 percent slopes, occasionally flooded, Arkansas River	63.34	79.03	0	32	4w
22	McGehee silt loam, 0 to 1 percent slopes	8.4	10.48	0	72	2w
33	Rilla silt loam, 0 to 1 percent slopes	4.4	5.49	0	85	2e
30	Portland clay, 0 to 1 percent slopes	4.01	5.0	0	56	3w
TOTALS		80.15(*)	100%	-	40.3	3.63

(*) Total acres may differ in the second decimal compared to the sum of each acreage soil. This is due to a round error because we only show the acres of each soil with two decimal.









GAR LILE | 501.920.7015 GLILE@LILEREALESTATE.COM

Resources & Price

Mineral Rights

All mineral rights owned by the Seller, if any, shall transfer to the Buyer.

Real Estate Tax

\$840.00 (estimated)

Offering Price

\$600,000.00

To learn more about Silk 80 or to schedule a property tour, contact Gar Lile or Gardner Lile of Lile Real Estate, Inc.

Gar Lile 501-920-7015 (m) glile@lilerealestate.com

Gardner Lile 501-658-9275 (m) gardner@lilerealestate.com





FARM SERVICE AGENCY

ARKANSAS

JEFFERSON

USDA United States Department of Agriculture Farm Service Agency

FARM: 3425

Prepared: 1/5/24 8:21 AM CST

Crop Year: 2024

Form: FSA-156EZ

See Page 2 for non-discriminatory Statements.

Abbreviated 156 Farm Record

Operator Name : JET AG PLANTING COMPANY

CRP Contract Number(s) : None

Recon ID : 05-069-2016-56

Transferred From : None
ARCPLC G/l/F Eligibility : Eligible

Farm Land Data									
Farmland	Cropland	DCP Cropland	WBP	EWP	WRP	GRP	Sugarcane	Farm Status	Number Of Tracts
81.37	78.02	78.02	0.00	0.00	0.00	0.00	0.0	Active	1
State Conservation	Other Conservation	Effective DCP	Cropland	Double	Cropped	CRP	MPL	DCP Ag.Rel. Activity	SOD
0.00	0.00	78.02		2.	40	0.00	0.00	0.00	0.00

Crop Election Choice					
ARC Individual	ARC County	Price Loss Coverage			
None	SOYBN	RICE-LGR, RICE-MGR			

DCP Crop Data								
Crop Name	Base Acres	CCC-505 CRP Reduction Acres	PLC Yield	HIP				
Soybeans	20.52	0.00	51	100				
Rice-Long Grain	54.70	0.00	6901					
Rice-Medium Grain	5.20	0.00	4893					

TOTAL 80.42 0.00

NOTES

Tract Number : 2187

Description : R/6

FSA Physical Location : ARKANSAS/JEFFERSON ANSI Physical Location : ARKANSAS/JEFFERSON

BIA Unit Range Number

HEL Status : NHEL: No agricultural commodity planted on undetermined fields

Wetland Status : Tract does not contain a wetland

WL Violations : None

Owners : FIREHUNT INC

Other Producers : None
Recon ID : None

	Tract Land Data								
Farm Land	Cropland	DCP Cropland	WBP	EWP	WRP	GRP	Sugarcane		
81.37	78.02	78.02	0.00	0.00	0.00	0.00	0.0		

FARM SERVICE AGENCY

ARKANSAS JEFFERSON

United States Department of Agriculture Farm Service Agency FARM: 3425

Prepared: 1/5/24 8:21 AM CST

Crop Year: 2024

Form: FSA-156EZ

Abbreviated 156 Farm Record

	 -			V-21/200	
Trac	87	Con	m	ea	580

State Conservation	Other Conservation	Effective DCP Cropland	Double Cropped	CRP	MPL	DCP Ag. Rel Activity	SOD
0.00	0.00	78.02	2.40	0.00	0.00	0.00	0.00

DCP Crop Data							
Crop Name	Base Acres	CCC-505 CRP Reduction Acres	PLC Yield				
Soybeans	20.52	0.00	51				
Rice-Long Grain	54.70	0.00	6901				
Rice-Medium Grain	5.20	0.00	4893				

TOTAL 80.42 0.00

NOTES

In accordance with Federal civil rights law and U.S. Department of Agriculture (USDA) civil rights regulations and policies, the USDA, its Agencies, offices, and employees, and institutions participating in or administering USDA programs are prohibited from discriminating based on race, color, national origin, religion, sex, gender identity (including gender expression), sexual orientation, disability, age, marital status, income derived from a public assistance program, political beliefs, or reprisal or retaliation for prior civil rights activity, in any program or activity conducted or funded by USDA (not all bases apply to all programs). Remedies and complaint filing deadlines vary by program or incident.

Persons with disabilities who require alternative means of communication for program information (e.g., Braille, large print, audiotape, American Sign Language, etc.) should contact the responsible Agency or USDA's TARGET Center at (202) 720-2600 (voice and TTY) or contact USDA through the Federal Relay Service at (800) 877-8339. Additionally, program information may be made available in languages other than English.

To file a program discrimination complaint, complete the USDA Program Discrimination Complaint Form, AD-3027, found online at https://www.ascr.usda.gov/complaint_filing_cust.html and at any USDA office or write a letter addressed to USDA and provide in the letter all of the information requested in the form. To request a copy of the complaint form, call (866) 632-9892. Submit your completed form or letter to USDA by: (1) mail: U.S. Department of Agriculture Office of the Assistant Secretary for Civil Rights 1400 Independence Avenue, SW Washington, D.C. 20250-9410; (2) fax: (202) 690-7442; or (3) e-mail: program_intake@usda.gov. USDA is an equal opportunity provider, employer, and lender.

FARM SERVICE AGENCY



Jefferson County, Arkansas



Common Land Unit

Non-Cropland; Cropland Tract Boundary Imagery Year: 2021

2023 Program Year
Map Created March 16, 2023

Farm **3425** Tract **2187**

Wetland Determination Identifiers

■ Restricted Use▼ Limited Restrictions

Exempt from Conservation Compliance Provisions

Tract Cropland Total: 78.02 acres

United States Department of Agriculture (USDA) Farm Service Agency (FSA) maps are for FSA Program administration only. This map does not represent a legal survey or reflect actual ownership; rather it depicts the information provided directly from the producer and/or National Agricultural Imagery Program (NAIP) imagery. The producer accepts the data 'as is' and assumes all risks associated with its use. USDA-FSA assumes no responsibility for actual or consequential damage incurred as a result of any user's reliance on this data outside FSA Programs. Wetland identifiers do not represent the size, shape, or specific determination of the area. Refer to your original determination (CPA-026 and attached maps) for exact boundaries and determinations or contact USDA Natural Resources Conservation Service (NRCS).



DISCLOSURE STATEMENT: Lile Real Estate, Inc. is the listing agency for the owner of the property described within this offering brochure. A representative of Lile Real Estate, Inc. must be present to conduct a showing.

The management of Lile Real Estate, Inc. respectfully requests that interested parties contact us in advance to schedule a proper showing and do not attempt to tour or trespass on the property on their own. Thank you for your cooperation.

Some images shown within this offering brochure are used for representative purposes and may not have been taken on location at the subject property. This offering is subject to errors, omissions, change or withdrawal without notice. All information provided herein is intended as a general guideline and has been provided by sources deemed reliable, but the accuracy of which we cannot guarantee.

Connecting Land Buyers and Sellers Since 1993.

Lile Real Estate is a dedicated team of professionals with an in-depth understanding and a network of qualified buyers within the Mid-South and across the country. For over 30 years, we've connected land sellers with buyers in Arkansas, Louisiana, Mississippi, and Tennessee. In the last five years alone, we surpassed \$500 million in sales. You can be a part of that success story.









For more information or to schedule a property tour, contact:

GAR LILE

501.920.7015 (m) glile@lilerealestate.com

GARDNER LILE

501.658.9275 (m) gardner@lilerealestate.com

Scan for more info





401 Autumn Road Little Rock, AR 72211

WWW.LILEREALESTATE.COM



501.374.3411 (Office) 501.421.0031 (Fax)

INFO@LILEREALESTATE.COM