


HOLLYWOOD WEST

An Agricultural and Recreational Investment Opportunity


995 ± Total Acres | \$3,900,000.00 Drew and Desha County, Arkansas



AGRICULTURE | RECREATION | TIMBERLAND

Traditional Brokerage + Sealed Bids + Consulting

LICENSED IN ARKANSAS, LOUISIANA, MISSISSIPPI, AND TENNESSEE





Hollywood West

QUICK FACTS

Acreage 995± total acres

Location Winchester, Arkansas

Irrigation Tillable acreage is fully irrigated

Recreation Waterfowl, deer, turkey, and fishing

Improvements Drainage system Lodge site Internal roads Duck blinds Deer stands

Access Arkansas State Highway 138

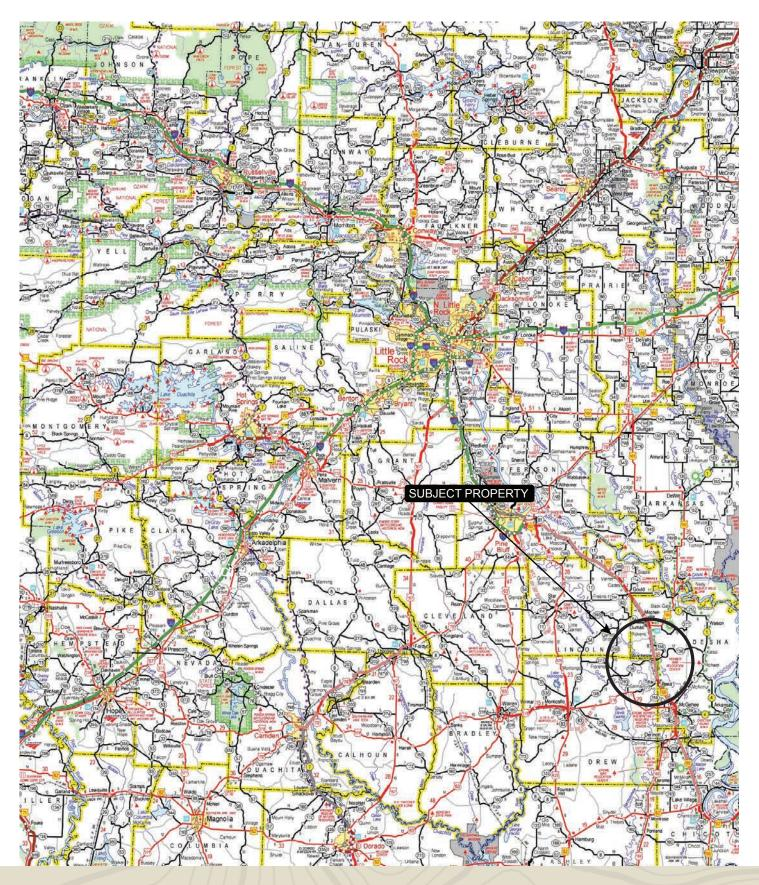
Farming Contract Leased for 2025

Offering Price \$3,900,000.00





VICINITY MAP



PROPERTY DESCRIPTION

HOLLYWOOD WEST

The Hollywood West Farm consists of 995± acres located in Drew and Desha County, Arkansas near Winchester. The property offers an excellent agricultural and recreational opportunity with many notable features. Of the 995± acres, 648.33± acres are Bayou Bartholomew, cypress brakes, and overflow woods, 169.50± acres are enrolled in the Conservation Reserve Program (CRP), 117.17± are tillable, and there are 60± acres of shallow water reservoir.

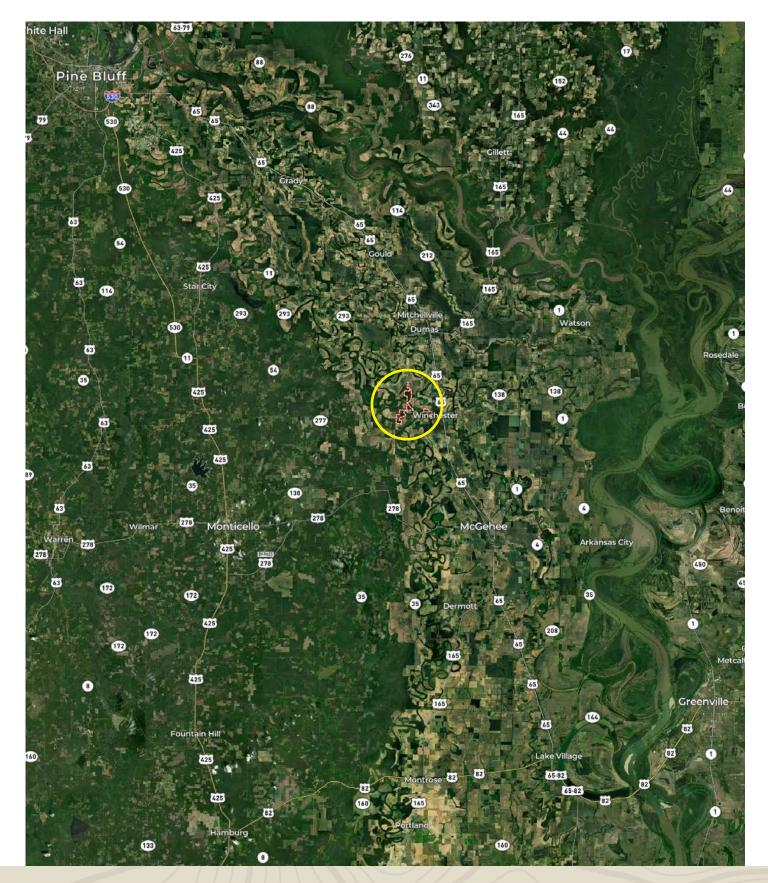
Some of the property's notable features includes over two (2) miles of frontage along Bayou Bartholomew and Eastman Brake frontage which is an old growth cypress, black gum, and water tupelo brake. Additionally there is an excellent location to build a lodge on the southern portion of the property, with all weather access from Arkansas State Highway 138. The Farm Service Agency reports a total of 117.17± tillable acres which is fully irrigated and comprised of excellent well draining soils. The irrigation system consists of one (1) eightinch gearhead well. The acreage is historically planted in a cotton, corn, and soybean rotation. There is 169.50± acres enrolled in the CRP which will provide approximately \$17,500.00 in additional income annually. One of the CRP contracts runs through September 30, 2026 while the remaining two will expire September 30, 2028. Copies of the contracts can be found in this brochure.

The upside of the recreational hunting is unlimited with this ownership hosting some of the most diverse habitat located within the region. Recreational opportunities include waterfowl, deer, and turkey hunting, as well as fishing. There are several duck hunting blinds and deer stands in place that will convey with the property.

The Hollywood West property is a true generational asset that can truly be used year-round for numerous outdoor activities.




LOCATION MAP



Aerial Map







LOCATION & ACCESS

Winchester Arkansas; Drew and Desha County; Southeastern Region of Arkansas


Mileage Chart Dumas, AR Monticello, AR Greenville, MS Stuttgart, AR Monroe, LA

12 Miles 20 Miles 59 Miles 71 Miles 111 Miles

Access is considered excellent with frontage along Arkansas State Highway 138.









FARM INFORMATION

Irrigation One eight-inch discharge gearhead well.

Farming Contract

The farm is leased for 2025 with a 80 / 20 crop share.

Farm Bases

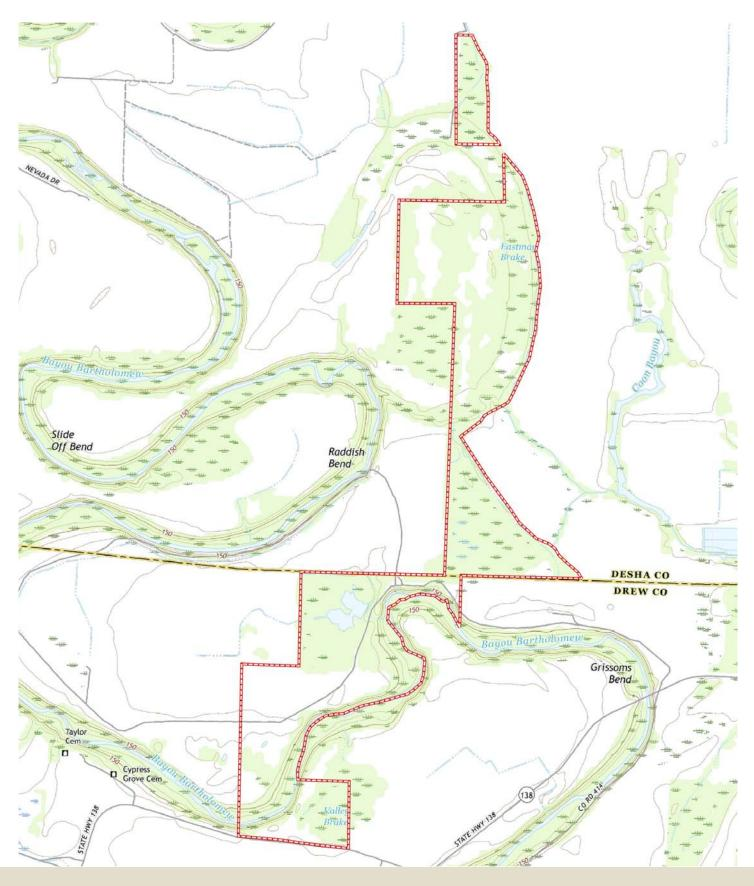
Copies of the Farm Service Agency (FSA) 156EZ can be found in this brochure.



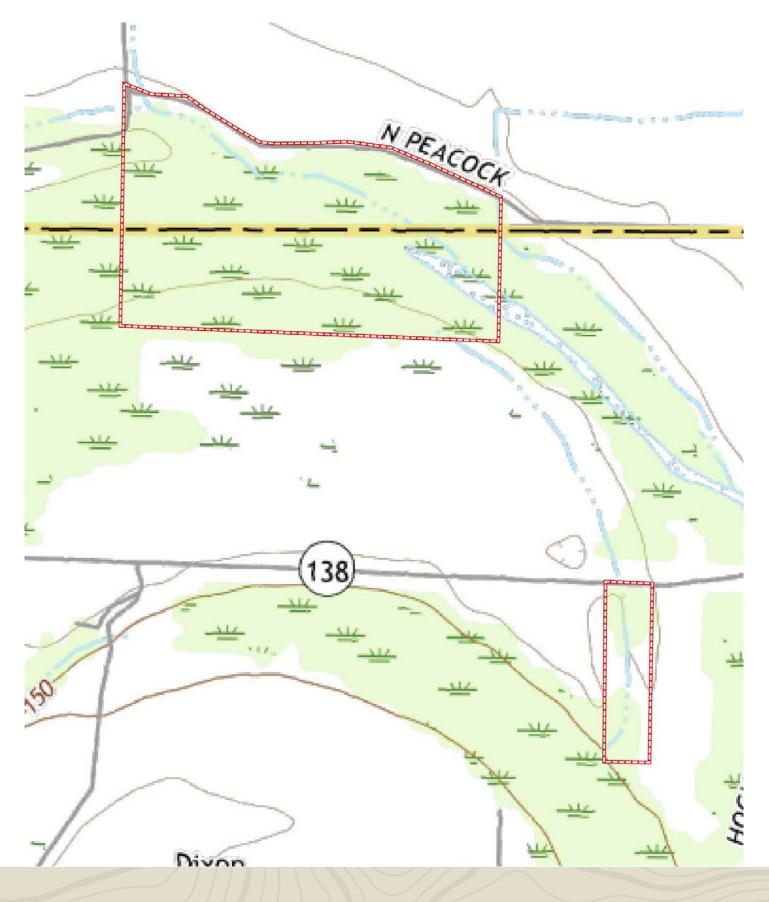





Topography Map



Topography Map





Soil Map



Soil Map



Soil Map Key

SOIL CODE	SOIL DESCRIPTION	ACRES	%	CPI	NCCPI	CAP
Pe	Perry clay, 0 to 1 percent slopes	242.8	24.55	0	48	Зw
Pr	Portland clay, 0 to 1 percent slopes	177.8	17.98	0	56	Зw
RsA	Rilla silt loam, 0 to 1 percent slopes	144.4 5	14.6	0	85	2e
FI	Fluvaquents, 0 to 1 percent slopes, frequently flooded	120.4	12.17	0	54	6w
RbB	Rilla silt loam, 3 to 5 percent slopes	95.79	9.68	0	85	2e
W	Water	75.48	7.63	0	-	8
Ha	Hebert silt loam, 0 to 1 percent slopes	64.39	6.51	0	86	2w
Po	Portland silt loam, 0 to 1 percent slopes	31.84	3.22	0	57	Зw
Мс	McGehee silt loam, 0 to 1 percent slopes	17.33	1.75	0	72	2w
RaA	Rilla silt loam, 0 to 1 percent slopes	11.62	1.17	0	85	2e
RsB	Rilla silt loam, 1 to 3 percent slopes	4.47	0.45	0	86	2e
Tw	Tutwiler silt loam	2.73	0.28	0	79	1
TOTALS		989.1(*)	100%	-	59.37	3.4

(*) Total acres may differ in the second decimal compared to the sum of each acreage soil. This is due to a round error because we only show the acres of each soil with two decimal.

Capability Legend

Increased Limitations and Hazards

Decreased Adaptability and Freedom of Choice Users

1	2	3	4	5	6	7	8
٠	•	•		•	•	٠	٠
	•					٠	
					•	۰	
	•				•		
•		•					
٠	•						
٠	•						
٠	٠						
٠							
	• • • • • • • • • • • • • • • • • • • •		1 2 3 • • • • • • • • • • • • • • • • • • • • • • • • • • • • • • • • •	1 2 3 4 • • • • • • • • • • • • • • • • • • • • • • • • • • • • • • • • • • • • • • • •	1 2 3 4 5 • • • • • • • • • • • • • • • • • • • • • • • • • • • • • • • • • • • • • • • • • • • • • • • • • • • • • • • • • • • • • • • • • • • • • • • • • • • • • • • • • • • • • • • • • • • • • <td>1 2 3 4 5 6 • • • • • • • • • • • • • • • • • • • • • • • • • • • • • • • • • • <td< td=""><td>1 2 3 4 5 6 7 • • • • • • • • • • • • • • • • • • • • • • • • • • • • • • • • • • • • • • • • • • • • • • • • • • •</td></td<></td>	1 2 3 4 5 6 • • • • • • • • • • • • • • • • • • • • • • • • • • • • • • • • • • <td< td=""><td>1 2 3 4 5 6 7 • • • • • • • • • • • • • • • • • • • • • • • • • • • • • • • • • • • • • • • • • • • • • • • • • • •</td></td<>	1 2 3 4 5 6 7 • • • • • • • • • • • • • • • • • • • • • • • • • • • • • • • • • • • • • • • • • • • • • • • • • • •

Grazing Cultivation

(c) climatic limitations (e) susceptibility to erosion(s) soil limitations within the rooting zone (w) excess of water

Resources & Price

Mineral Rights

All mineral rights owned by the Seller, if any, shall transfer to the Buyer.

Offering Price

\$3,900,000.00

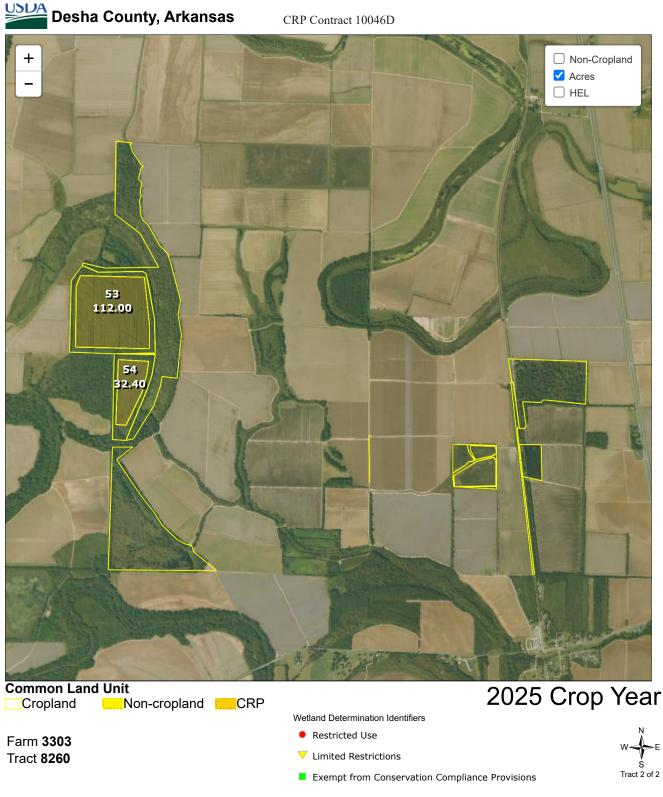
To learn more about Hollywood West or to schedule a property tour, contact Brandon Stafford of Lile Real Estate, Inc.

Brandon Stafford 501.416.9748 (m) bstafford@lilerealestate.com



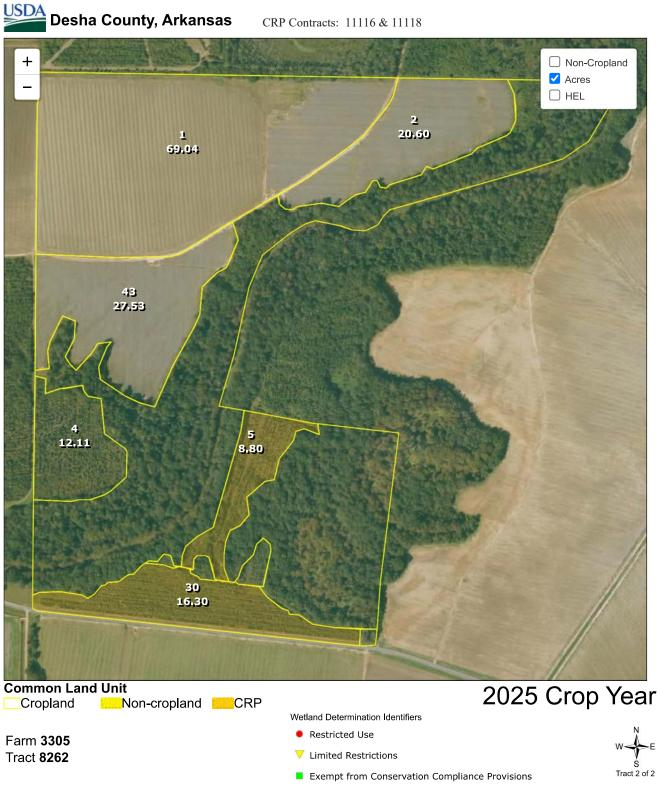


FARM SERVICE AGENCY



United States Department of Agriculture (USDA) Farm Service Agency (FSA) maps are for FSA Program administration only. This map does not represent a legal survey or reflect actual ownership; rather it depicts the information provided directly from the producer and/or National Agricultural Imagery Program (INAIP) imagery. The producer accepts the data 'as is' and assumes all risks associated with its use. USDA-FSA assumes no responsibility for actual or consequential damage incurred as a result of any user's reliance on this data outside FSA Programs. Wetland identifiers do not represent the size, shape, or specific determination of the area. Refer to your original determination (CPA-026 and attached maps) for exact boundaries and determinations or contact USDA Natural Resources Conservation Service (NRCS).

FARM SERVICE AGENCY



United States Department of Agriculture (USDA) Farm Service Agency (FSA) maps are for FSA Program administration only. This map does not represent a legal survey or reflect actual ownership; rather it depicts the information provided directly from the producer and/or National Agricultural Imagery Program (INAIP) imagery. The producer accepts the data 'as is' and assumes all risks associated with its use. USDA-FSA assumes no responsibility for actual or consequential damage incurred as a result of any user's reliance on this data outside FSA Programs. Wetland identifiers do not represent the size, shape, or specific determination of the area. Refer to your original determination (CPA-026 and attached maps) for exact boundaries and determinations or contact USDA Natural Resources Conservation Service (NRCS).

CONSERVATION RESERVE PROGRAM

					Page 1 of 1	
CRP-1 U.S. DEPARTMENT OF AGRICULTURE			O. CODE & /	2. SIGN-UP NUMBER		
(01-08-24) Commodity Credit Corporation		05	44			
CONSERVATION RESERVE PROGRAM CONTRACT			RACT NUMBE	4. ACRES FOR ENROLLMENT 144.40		
5A. COUNTY FSA OFFICE ADDRESS (Include Zip Code)			NUMBER	7 CONTRACT PERIOD		
DESHA COUNTY FARM SERVICE AGENCY 3303 HIGHWAY 65 NORTH MCGEHEE, AR71654-0000			260	FROM: (MM-DD-YYYY) 10-01-2013	TO: (MM-DD-YYYY) 09-30-2028	
		8. SIGNU				
5B. COUNTY FSA OFFICE PHONE NUMBER (Include Area Code): (870)222-4867 x2	Contin	luous				
(referred to as "the Participant".) The Participant agrees to pl. CCC for the stipulated contract period from the date the Contr acreage the Conservation Plan developed for such acreage ar comply with the terms and conditions contained in this Contra Program Contract (referred to as "Appendix"). By signing bel applicable contract period. The terms and conditions of this c thereto. BY SIGNING THIS CONTRACT PARTICIPANTS ACKN addendum thereto; and, CRP-2, CRP-2C, CRP-2G, or CRP-2C3 9A. Rental Rate Per Acre \$ 108.01	act is executed by t ad approved by the act, including the Aj ow, the Participant contract are contain OWLEDGE RECEIP 10, as applicable.	the CCC. The Part CCC and the Parti opendix to this Co acknowledges rec ed in this Form Cl T OF THE FOLLO	icipant also a cipant. Addit ntract, entitle elpt of a copy RP-1 and in th WING FORMS	ngrees to implement on s ionally, the Participant a d Appendix to CRP-1, Co of the Appendix/Appen e CRP-1 Appendix and a	uch designated nd CCC agree to onservation Reserve dices for the ny addendum	
					E. Total Estimated	
9B. Annual Contract Payment \$15,597.00	A. Tract No.	B. Field No.	C. Practice		Cost-Share	
9C. First Year Payment \$	8260	0053	CP23		\$ 0.00	
(Item 9C is applicable only when the first year payment is prorated.)	8260	0054	CP23	32.40	\$ 0.00	
11. PARTICIPANTS (If more than three individua						
12. CCC USE ONLY A. SIGNATURE OF CCC REF					B. DATE (MM-DD-YYYY)	
 NOTE: The following statement is made in accordance with the Privacy Act of 1974 (5 USC 552a - as amended). The authority for requesting the information identified on this form is the Commodity Credit Corporation Charter Act (15 U.S.C. 714 et seq.), the Food Security Act of 1985 (16 U.S.C. 3801 et seq.), the Agricultural Act of 2014 (16 U.S.C. 3831 et seq.), the Agricultural Improvement Act of 2018 (Pub. L. 115-334), the Fourier Continuing Appropriations and Other Extensions Act. 2024 (Pub. L. 118-22), and the Conservation Reserve Program 7 CFR Part 1410. The information will be used to determine eligibility to participate in and receive benefits under the Conservation Reserve Program. The information collected on this form may be disclosed to other Federal, State, Local government agencies, Tribal agencies, and nongovernmental entities that have been authorized access to the information by statute or regulation and/or as described in applicable Routine Uses identified in the System of Records Notice for USDA/FSA-2, Farm Records File (Automated). Providing the requested information is voluntary. However, failure to furnish the requested information will result in a determination of ineligibility to participate in and receive benefits under the Conservation Reserve Program. Papework Reduction Act (PRA) Statement: The information location is exempted from PRA as specified in 16 U.S.C. 3846(b)(1). The provisions of appropriate criminal and civil fraud, privacy, and other statutes may be applicable to the information provided. RETURN THIS COMPLETED FORM TO YOUR COUNTY FSA OFFICE. In accordance with Federal civil rights law and U.S. Department of Agriculture (USDA) civil rights regulations and policies, the USDA, its Agencies, offices, and employees, and 						
institutions participating in or administering USDA programs are prohibit expression), sexual orientation, disability, age, marital status, family/par civil rights activity, in any program or activity conducted or funded by US Persons with disabilities who require alternative means of communica the responsible Agency or USDA's TARGET Center at (202) 720-2600 information may be made available in languages other than English.	ted from discriminating ental status, income de SDA (not all bases app tion for program inform	based on race, color erived from a public a ly to all programs). R nation (e.g., Braille, l	r, national origin assistance prog emedies and co arge print, aud	n, religion, sex, gender identi ram, political beliefs, or repri omplaint filing deadlines vary iotape, American Sign Lang	ty (including gender sal or retaliation for prior v by program or incident. uage, etc.) should contact	

To file a program discrimination complaint, complete the USDA Program Discrimination Complaint Form, AD-3027, found online at http://www.ascr.usda.gov/complaint_filing_cust.html and at any USDA office or write a letter addressed to USDA and provide in the letter all of the information requested in the form. To request a copy of the complaint form, call (866) 632-9992. Submit your completed form or letter to USDA by: (1) mail: U.S. Department of Agriculture Office of the Assistant Secretary for Civil Rights 1400 Independence Avenue, SW Washington, D.C. 20250-9410; (2) fax: (202) 690-7442; or (3) email: program.intake@usda.gov. USDA is an equal opportunity provider, employer, and lender.

CONSERVATION RESERVE PROGRAM

					Page 1 of 1	
CRP-1 U.S. DEPARTMENT OF AGRICULTUR	RE	1. ST. & C		ADMIN. LOCATION	2. SIGN-UP NUMBER	
(01-08-24) Commodity Credit Corporation			05	45		
CONSERVATION RESERVE PROGRAM CONTRACT			ACT NUMBE	4. ACRES FOR ENROLLMENT		
			NL 87		16.30	
5A. COUNTY FSA OFFICE ADDRESS (Include Zip Code) DESHA COUNTY FARM SERVICE AGENCY		6. TRACT	NUMBER	7. CONTRACT PEF FROM: (MM-DD-YYY	CITING AND INC.	
3303 HIGHWAY 65 NORTH MCGEHEE, AR71654-0000		82	262	10-01-2013		
		8. SIGNUE				
5B. COUNTY FSA OFFICE PHONE NUMBER (Include Area Code): (870)222-4867 x2	Genera	1⊥				
THIS CONTRACT is entered into between the Commodity Cr. (referred to as "the Participant".) The Participant agrees to µ CCC for the stipulated contract period from the date the Con acreage the Conservation Plan developed for such acreage a comply with the terms and conditions contained in this Com Program Contract (referred to as "Appendix"). By signing be applicable contract period. The terms and conditions of this thereto. BY SIGNING THIS CONTRACT PARTICIPANTS ACK addendum thereto; and, CRP-2, CRP-2C, CRP-2G, or CRP-2C	blace the designated a tract is executed by t and approved by the ract, including the Aj elow, the Participant contract are contain NOWLEDGE RECEIP C30, as applicable.	acreage into the C the CCC. The Part CCC and the Partic opendix to this Co acknowledges rec ed in this Form CF T OF THE FOLLOV	onservation icipant also a cipant. Addit ntract, entitle eipt of a copy RP-1 and in th WING FORMS	Reserve Program (*C agrees to implement ionally, the Participa of Appendix to CRP-4 v of the Appendix/Ap te CRP-1 Appendix a c CRP-1; CRP-1 Appendix	RP") or other use set by on such designated nt and CCC agree to I, Conservation Reserve pendices for the nd any addendum endix and any	
9A. Rental Rate Per Acre \$70.04	10. Identificatio	on of CRP Land ((See Page)	2 for additional spa		
9B. Annual Contract Payment \$1,142.00	A. Tract No.	B. Field No.	C. Practice	e No. D. Acres	E. Total Estimated Cost-Share	
9C. First Year Payment \$	8262	30	CP3F	16.30	\$ 0.00	
(Item 9C is applicable only when the first year payment is						
prorated.)						
11. PARTICIPANTS (If more than three individu	als are signing, s	ee Page 3.)				
12. CCC USE ONLY A. SIGNATURE OF CCC RE NOTE: The following statement is made in accordance with the Priv.		552a - as amended).	The authority	for requesting the inforr	B. DATE (MM-DD-YYYY) nation identified on this	
form is the Commodity Credit Corporation Charter Act (15 U.S.C. 714 et seq.), the Food Security Act of 1985 (16 U.S.C. 3801 et seq.), the Agricultural Act of 2014 (16 U.S.C. 3801 et seq.), the Agricultural Improvement Act of 2018 (Pub. L. 115-334), the Further Continuing Appropriations and Other Extensions Act, 2024 (Pub. L. 118-22), and the Conservation Reserve Program 7 CFR Part 1410. The information will be used to determine eligibility to participate in and receive benefits under the Conservation Reserve Program. The information collected on this form may be disclosed to other Federal, State, Local government agencies, Tribal agencies, and nongovernmental entities that have been authorized access to the information by statute or regulation and/or as described in applicable Routine Uses identified in the System of Records Notice for USDA/FSA-2, Farm Records File (Automated). Providing the requested information is voluntary. However, failure to furnish the requested information will result in a determination of ineligibility to participate in and receive benefits under the Conservation Reserve Program. Paperwork Reduction Act (PRA) Statement: The information provided recursive from PRA as specified in 16 U.S.C. 3846(b)(1). The provisions of appropriate criminal and civil fraud, privacy, and other statutes may be applicable to the information provided. RETURN THIS COMPLETED FORM TO YOUR COUNTY FSA OFFICE. In accordance with Federal civil rights law and U.S. Department of Agriculture (USDA) civil rights regulations and policies, the USDA, its Agencies, offices, and employees, and institutions participating in or administering USDA programs are prohibited from discriminating based on race, color, national origin, religion, sex, gender identity (including gender expression), sexual orientation, disability, age, marital status, family/parental status, income derived from a public assistance program, political beliefs, or reprisal or relatiation for prior ricking in an a procession or relatiation for prior rickin						
civil rights activity, in any program or activity conducted or funded by 0 Persons with disabilities who require alternative means of communic the responsible Agency or USDA's TARGET Center at (202) 720-260 information may be made available in languages other than English. To file a program discrimination complaint, complete the USDA Progra	ation for program inform 00 (voice and TTY) or c	nation (e.g., Braille, la ontact USDA through	arge print, aud. the Federal R	iotape, American Sign I Relay Service at (800) 8	anguage, etc.) should contact 77-8339. Additionally, program	

and at any USDA office or write a lefter addressed to USDA and provide in the lefter all of the information requested in the form. To request a copy of the complaint form, call (866) 632-9992. Submit your completed form or lefter to USDA by: (1) mail: U.S. Department of Agriculture Office of the Assistant Secretary for Civil Rights 1400 Independence Avenue, SW Washington, D.C. 20250-9410; (2) fax: (202) 690-7442; or (3) email: program.intake@usda.gov. USDA is an equal opportunity provider, employer, and lender.

CONSERVATION RESERVE PROGRAM

					Page 1 of 1	
CRP-1 U.S. DEPARTMENT OF AGRICULTUR	E	1. ST. & C	CO. CODE & ADMIN.	LOCATION	2. SIGN-UP	
(01-08-24) Commodity Credit Corporation			05 041	NUMBER 41		
CONSERVATION RESERVE PROGRAM CONTRACT			RACT NUMBER 11116C	4. ACRES FOR ENROLLMENT 8.80		
5A. COUNTY FSA OFFICE ADDRESS (Include Zip Code)		6. TRACT	NUMBER 🛛 🖗 . CO	NTRACT PERIOD		
DESHA COUNTY FARM SERVICE AGENCY 3303 HIGHWAY 65 NORTH MCGEHEE, AR71654-0000		82	167	l:(MM-DD-YYYY) 0-01-2011	TO: (MM-DD-YYYY) 09-30-2026	
		8. SIGNUI				
5B. COUNTY FSA OFFICE PHONE NUMBER (Include Area Code): (870)222-4867 x2	Genera	al				
THIS CONTRACT is entered into between the Commodity Cre- (referred to as "the Participant".) The Participant agrees to pl CCC for the stipulated contract period from the date the Cont- acreage the Conservation Plan developed for such acreage ai comply with the terms and conditions contained in this Contr- Program Contract (referred to as "Appendix"). By signing bei applicable contract period. The terms and conditions of this thereto. BY SIGNING THIS CONTRACT PARTICIPANTS ACKN addendum thereto; and, CRP-2, CRP-2C, CRP-2G, or CRP-2C.	ace the designated a ract is executed by th nd approved by the C act, including the Ap low, the Participant a contract are containe IOWLEDGE RECEIPT	creage into the C he CCC. The Part CCC and the Parti pendix to this Co cknowledges rec ed in this Form Cl	conservation Reserve icipant also agrees t cipant. Additionally, ntract, entitled Appe eipt of a copy of the RP-1 and in the CRP-	e Program ("CRP") o implement on su the Participant an ndix to CRP-1, Coi Appendix/Append 1 Appendix and ar	or other use set by ich designated d CCC agree to iservation Reserve ices for the ny addendum	
9A. Rental Rate Per Acre \$ 88.12	10. Identificatio	n of CRP Land	(See Page 2 for ad	ditional space)		
9B. Annual Contract Payment \$775.00	A. Tract No.	B. Field No.	C. Practice No.	D. Acres	E. Total Estimated Cost-Share	
9C. First Year Payment \$	8262	5	CP3A	8.80	\$ 0.00	
(Item 9C is applicable only when the first year payment is						
prorated.)						
11. PARTICIPANTS (If more than three individua	als are signing, se	e Page 3.)				
12. CCC USE ONLY A. SIGNATURE OF CCC REF	PRESENTATIVE				B. DATE	
NOTE: The following statement is made in accordance with the Priva	av 4 + + 1074 / EUSC 4				(MM-DD-YYYY)	
 NOTE: The following statement is made in accordance with the Privacy Act of 1974 (5 USC 552a - as amended). The authority for requesting the information identified on this form is the Commodity Credit Corporation Charter Act (15 U.S.C. 714 et seq.), the Food Security Act of 1985 (16 U.S.C. 3801 et seq.), the Agricultural Act of 2014 (16 U.S.C. 3831 et seq.), the Agricultural Improvement Act of 2018 (Pub. L. 115-334), the Further Continuing Appropriations and Other Extensions Act, 2024 (Pub. L. 118-22), and the Conservation Reserve Program 7 CFR Part 1410. The information will be used to determine eligibility to participate in and receive benefits under the Conservation Reserve Program. The information by be disclosed to other Federal, State, Local government agencies, Tribal agencies, and nongovernmental entities that have been authorized access to the information by statute or regulation and/or as described in applicable Routine Uses identified in the System of Records Notice for USDA/FSA-2, Farm Records File (Automated). Providing the requested information Reserve Program. Paperwork Reduction Act (PRA) Statement: The information collection is exempted from PRA as specified in 16 U.S.C. 3846(b)(1). The provisions of appropriate criminal and civil fraud, privacy, and other statutes may be applicable to the information provided. RETURN THIS COMPLETED FORM TO YOUR COUNTY FSA OFFICE. 						
In accordance with Federal civil rights law and U.S. Department of Agri	culture (USDA) civil righ	ts regulations and p	olicies, the USDA, its Ag	gencies, offices, and o	employees, and	
institutions participating in or administering USDA programs are prohibi expression), sexual orientation, disability, age, marital status, family/pai civil rights activity, in any program or activity conducted or funded by US	rental status, income de	rived from a public a	assistance program, poli	tical beliefs, or reprise	al or retaliation for prior	
Persons with disabilities who require alternative means of communication for program information (e.g., Braille, large print, audiotape, American Sign Language, etc.) should contact the responsible Agency or USDA's TARGET Center at (202) 720-2600 (voice and TTY) or contact USDA through the Federal Relay Service at (800) 877-8339. Additionally, program information may be made available in languages other than English.						
To file a program discrimination complaint, complete the USDA Progran and at any USDA office or write a letter addressed to USDA and provid						

and at any USDA office or write a lefter addressed to USDA and provide in the lefter all of the information requested in the form. To request a copy of the complaint form, call (866) 632-9992. Submit your completed form or lefter to USDA by: (1) mail: U.S. Department of Agriculture Office of the Assistant Secretary for Civil Rights 1400 Independence Avenue, SW Washington, D.C. 20250-9410; (2) fax: (202) 690-7442; or (3) email: program.intake@usda.gov. USDA is an equal opportunity provider, employer, and lender.



DISCLOSURE STATEMENT: Lile Real Estate, Inc. is the listing agency for the owner of the property described within this offering brochure. A representative of Lile Real Estate, Inc. must be present to conduct a showing.

The management of Lile Real Estate, Inc. respectfully requests that interested parties contact us in advance to schedule a proper showing and do not attempt to tour or trespass on the property on their own. Thank you for your cooperation.

Some images shown within this offering brochure are used for representative purposes and may not have been taken on location at the subject property. This offering is subject to errors, omissions, change or withdrawal without notice. All information provided herein is intended as a general guideline and has been provided by sources deemed reliable, but the accuracy of which we cannot guarantee.

Connecting Land Buyers and Sellers Since 1993.

Lile Real Estate is a dedicated team of professionals with an in-depth understanding and a network of qualified buyers within the Mid-South and across the country. For over 30 years, we've connected land sellers with buyers in Arkansas, Louisiana, Mississippi, and Tennessee. In the last five years alone, we surpassed **\$500 million in sales**. You can be a part of that success story.







For more information or to schedule a property tour, contact:



BRANDON STAFFORD

501.416.9748 (m) bstafford@lilerealestate.com Scan for more info





401 Autumn Road Little Rock, AR 72211

WWW.LILEREALESTATE.COM



501.374.3411 (Office) 501.421.0031 (Fax)

INFO@LILEREALESTATE.COM