

Monroe Farm

An Agricultural Investment Opportunity


307± Total Acres | \$1,669,495.00 Monroe County, Arkansas



AGRICULTURE | RECREATION | TIMBERLAND

Traditional Brokerage + Sealed Bids + Consulting

LICENSED IN ARKANSAS, LOUISIANA, MISSISSIPPI, AND TENNESSEE





Monroe Farm

QUICK FACTS

Acreage

307± total acres 282.59± tillable acres

Location

Monroe, Arkansas

Irrigation

Fully irrigated, except for 34.3± acres

Soils

Class II: 23% Class III: 77%

Access

Arkansas State Highway 39 and 79, Minnow Farm Road, and Smale Road

Farming Contract

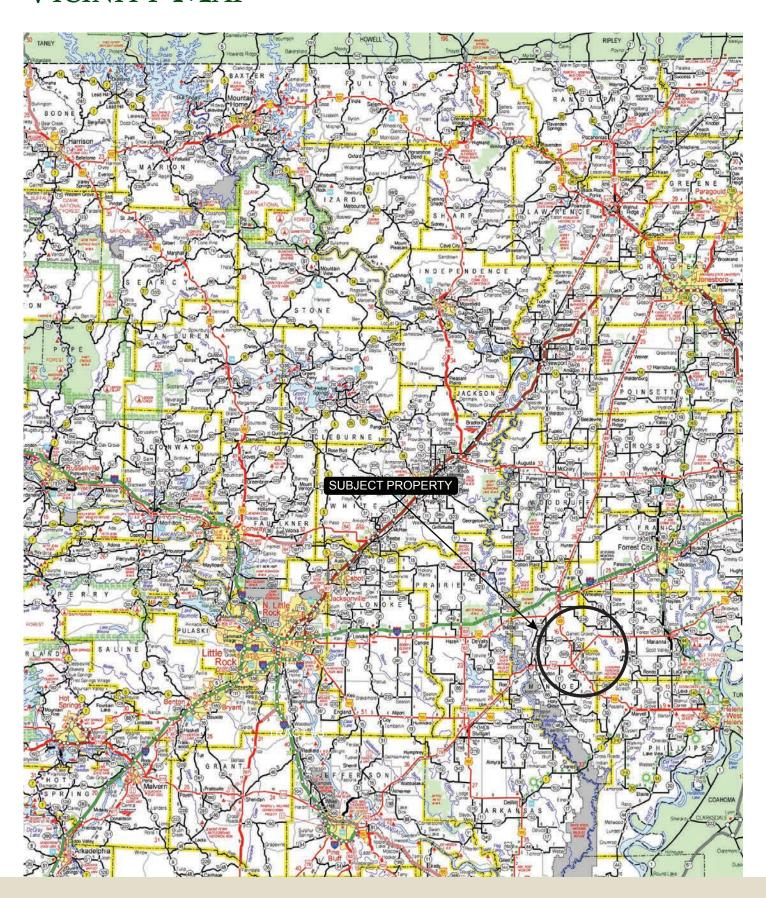
Leased through December 31, 2026

Offering Price

\$1,669,495.00



VICINITY MAP



PROPERTY DESCRIPTION

MONROE FARM

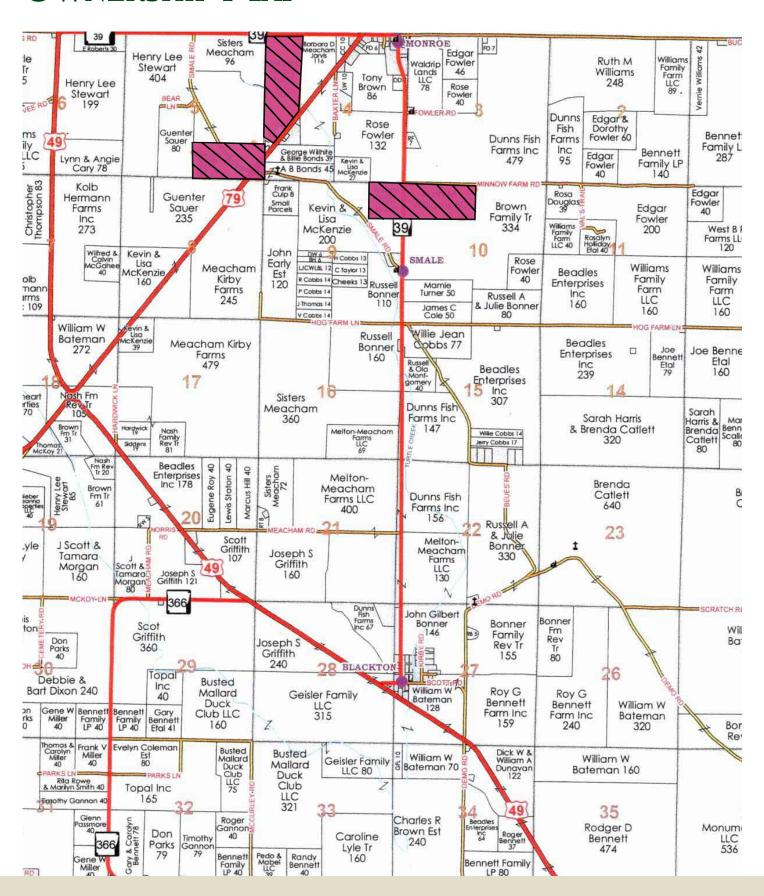
The Monroe Farm consists of approximately 307± acres, in three (3) non-contiguous tracts, located in Monroe County, Arkansas just east of the community of Monroe. The Farm Service Agency office reports a total of 282.59± cropland acres that are all irrigated, with the exception of 34.3± acres. The irrigation infrastructure consists of six (6) electric submersible wells and a network of underground pipe.

The tillable acreage has a historical crop rotation of rice and soybeans and is leased to J and

B Farms Partnership on a crop share through a written lease that expires on December 31st, 2026. The crop share is 75 / 25 with the landowner being responsible for 25% of the fertilizer expense. The west tract has good access from Arkansas State Highway 79 & Smale Road, the north tract has good access from Arkansas State Highways 79 & 39, and the east tract is accessed from both Arkansas State Highway 39 & Minnow Farm Road.



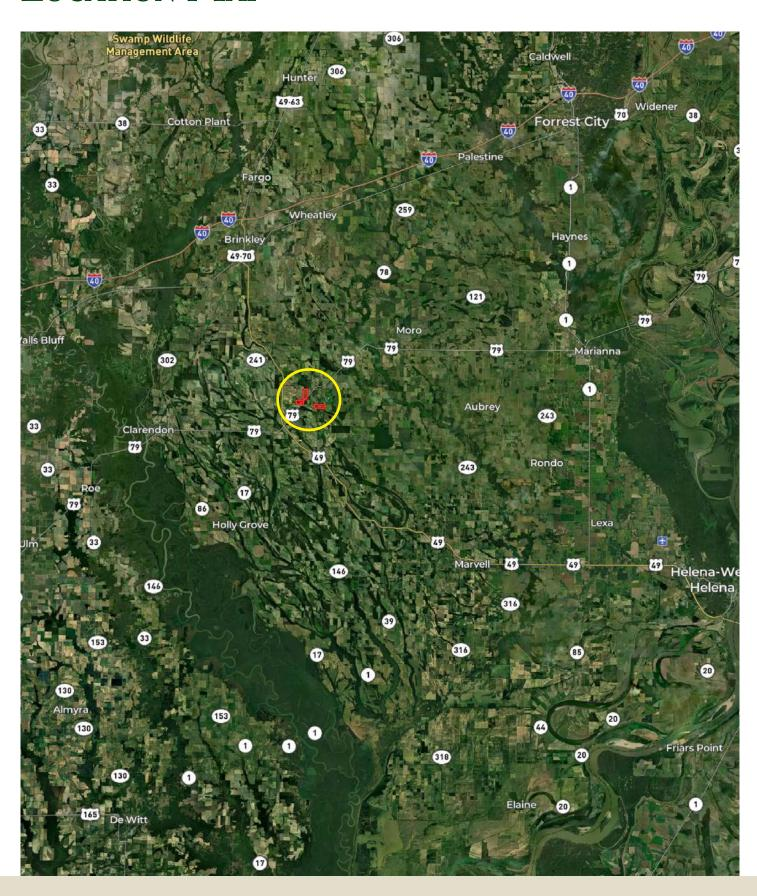
OWNERSHIP MAP



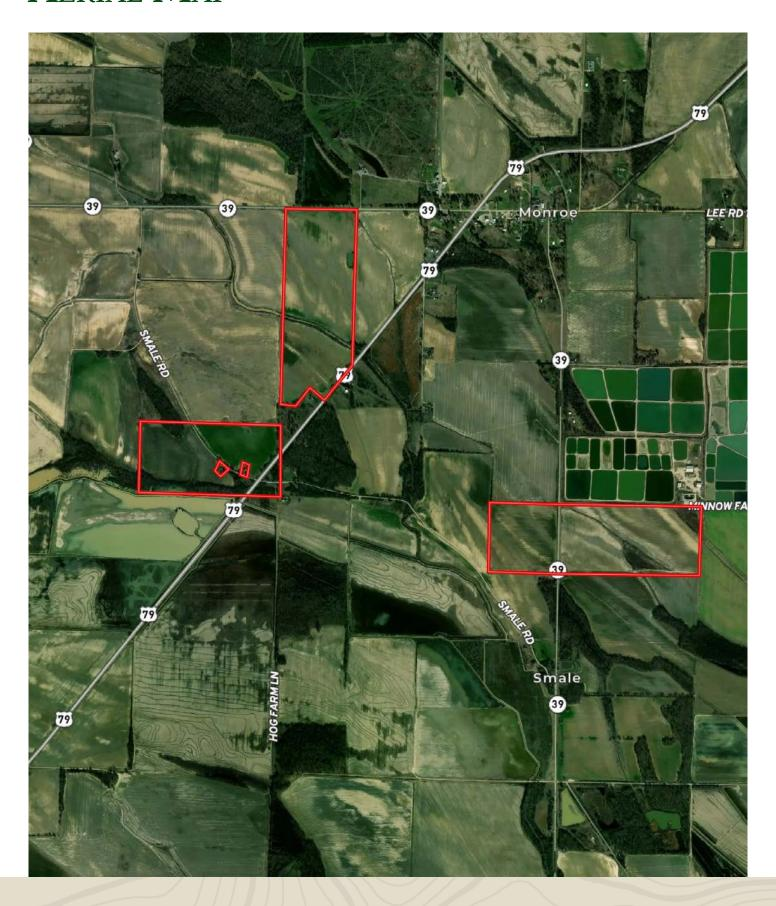




LOCATION MAP



AERIAL MAP



AERIAL MAP



AERIAL MAP









LOCATION & ACCESS

Monroe, Arkansas; Monroe County; Eastern Region of Arkansas

Mileage Chart

Brinkley, AR 15 Mile
Marianna, AR 20 Miles
Stuttgart, AR 34 Miles
Helena, AR 40 Miles
Searcy, AR 71 Miles
Memphis, TN 79 Miles
Little Rock, AR 80 Miles

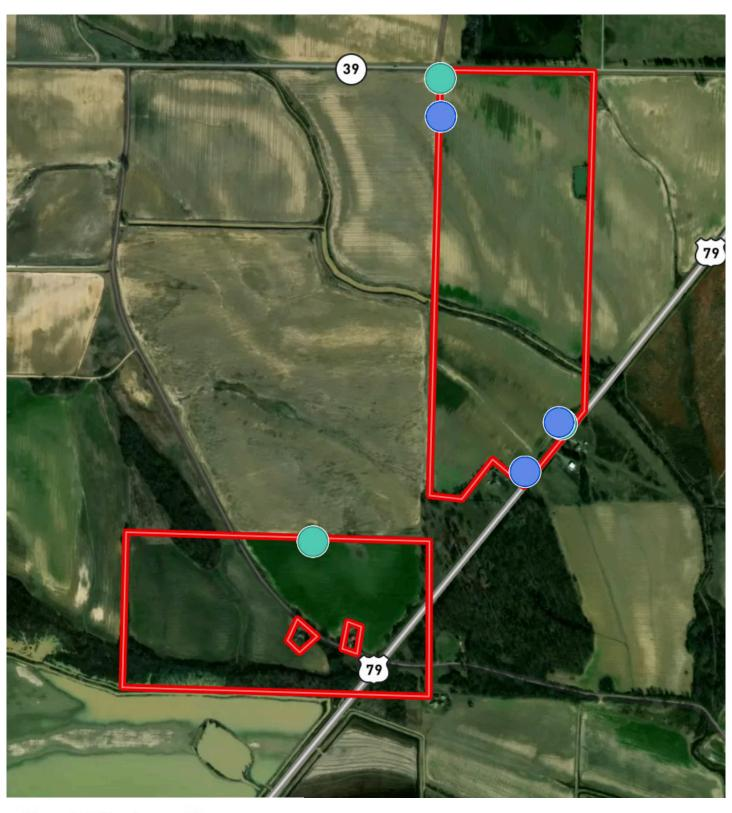
All three (3) tracts have good access.

- West Tract: Arkansas State Highway 79 & Smale Road
- North Tract: Arkansas State Highways 79 & 39
- East Tract: Arkansas State Highway 39 &





IRRIGATION MAP





6 " Electric Submersible



Risers

IRRIGATION MAP



6 " Electric Submersible



Risers



FARM INFORMATION

Soils

Class II: 23% Class III: 77%

Irrigation

All of the cropland acres are irrigated, with the exception of 34.3± acres. The irrigation infrastructure consists of six (6) electric submersible wells and a network of underground pipe. See the irrigation map in this brochure for more information.

Farming Contract

The tillable acreage is leased to J and B Farms Partnership on a crop share through a written lease that expires on December 31st, 2026. The crop share is 75 / 25 with the landowner being responsible for 25% of the fertilizer expense. A copy of the lease can be provided to qualified buyers.

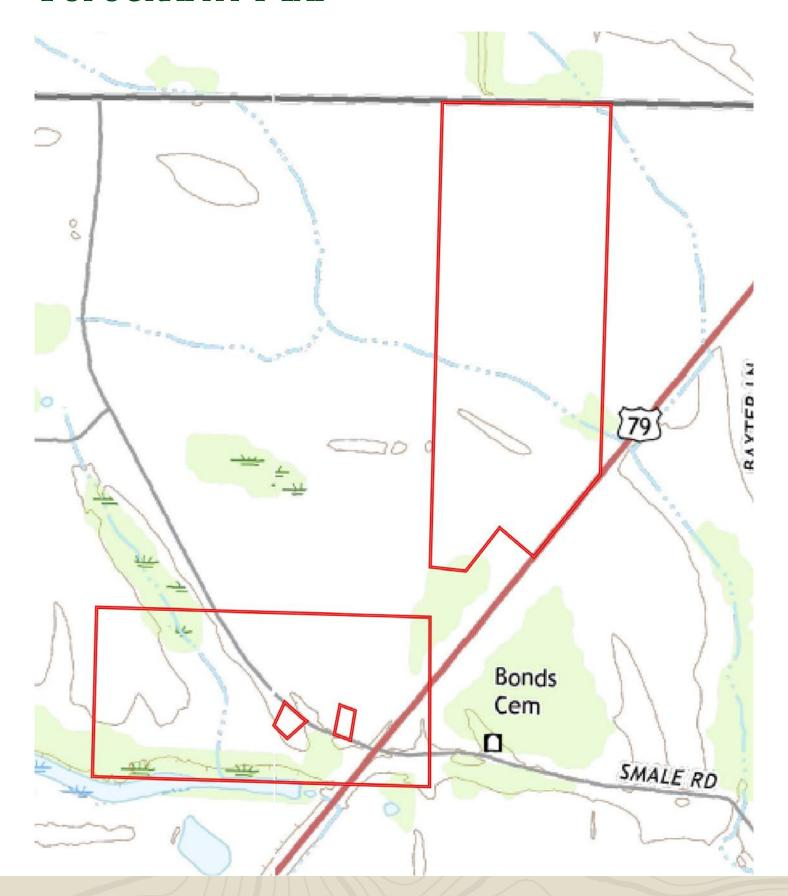
Farm Bases

Copies of the Farm Service Agency (FSA) 156EZ can be found in this brochure.

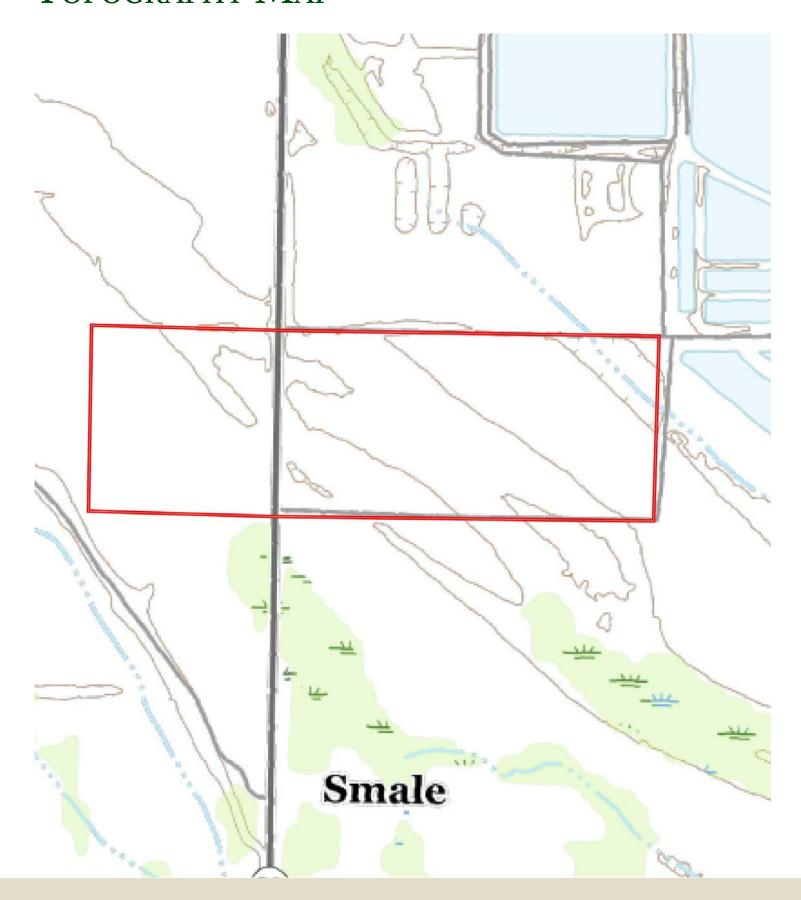




Topography Map



Topography Map







SOIL MAP




SOIL MAP



SOIL MAP KEY

| SOIL CODE | SOIL DESCRIPTION | ACRES | % | CPI | NCCPI | CAP |
|-----------|---|---------------|-------|-----|-------|------|
| Fo | Foley-Calhoun-Bonn complex | 240.7 | 76.77 | 0 | 74 | 3w |
| GrB | Grenada silt loam, 1 to 3 percent slopes | 66.19 | 21.11 | 0 | 62 | 2e |
| GrA | Grenada silt loam, 0 to 1 percent slopes | 5.26 | 1.68 | 0 | 61 | 2w |
| Cb | Calloway silt loam, 0 to 1 percent slopes | 1.41 | 0.45 | 0 | 58 | 2w |
| TOTALS | | 313.5 6(*) | 100% | - | 71.18 | 2.77 |

(*) Total acres may differ in the second decimal compared to the sum of each acreage soil. This is due to a round error because we only show the acres of each soil with two decimal.



RESOURCES & PRICE

Mineral Rights

All mineral rights owned by the Seller, if any, shall transfer to the Buyer.

Offering Price

\$1,669,495.00 (\$4,750.00 / acre)

Estimated Real Estate Taxes

| Parcel Number | Acreage | Estimated Tax |
|----------------|---------|----------------------|
| 0001-00089-000 | 79.00 | \$599.06 |
| 0001-00059-000 | 108.01 | \$1,032.65 |
| 0001-00117-000 | 40.00 | \$366.00 |
| 0001-00136-000 | 80.00 | \$750.94 |
| Total | 307.01 | \$2,748.65 |

To learn more about Monroe Farm or to schedule a property tour, contact Gar Lile or Gardner Lile of Lile Real Estate, Inc.

Gar Lile 501-920-7015 (m) glile@lilerealestate.com

Gardner Lile 501-658-9275 (m) gardner@lilerealestate.com



ARKANSAS MONROE

USDA United States Department of Agriculture Farm Service Agency

FARM: 3488

Crop Year: 2025

Prepared: 11/12/24 10:53 AM CST

Form: FSA-156EZ
See Page 3 for non-discriminatory Statements.

Abbreviated 156 Farm Record

Operator Name

Recon ID

: J & B FARMS PARTNERSHIP

CRP Contract Number(s) : None

: 05-095-2016-18

Transferred From : None
ARCPLC G/I/F Eligibility : Eligible

| | | | F | arm Land D | ata | | | | |
|-----------------------|-----------------------|---------------|----------|------------|---------|------|-----------|-------------------------|---------------------|
| Farmland | Cropland | DCP Cropland | WBP | EWP | WRP | GRP | Sugarcane | Farm Status | Number Of Tracts |
| 195.76 | 178.96 | 178.96 | 0.00 | 0.00 | 0.00 | 0.00 | 0.0 | Active | 2 |
| State Conservation | Other Conservation | Effective DCP | Cropland | Double | Cropped | CRP | MPL | DCP Ag.Rel. Activity | SOD |
| 0.00 | 0.00 | 178.96 | 3 | 28 | .10 | 0.00 | 0.00 | 0.00 | 0.00 |

| | Crop Election Choice | |
|----------------|----------------------|---------------------------|
| ARC Individual | ARC County | Price Loss Coverage |
| None | SOYBN | WHEAT, RICE-LGR, RICE-MGR |

| DCP Crop Data | | | | | | | | | |
|-------------------|------------|--------------------------------|-----------|-----|--|--|--|--|--|
| Crop Name | Base Acres | CCC-505 CRP Reduction Acres | PLC Yield | HIP | | | | | |
| Wheat | 43.50 | 0.00 | 38 | | | | | | |
| Soybeans | 79.20 | 0.00 | 28 | 100 | | | | | |
| Rice-Long Grain | 55.40 | 0.00 | 4661 | | | | | | |
| Rice-Medium Grain | 5.30 | 0.00 | 4661 | | | | | | |

TOTAL 183.40 0.00

NOTES

Tract Number : 1127

Description : I10,2B

FSA Physical Location : ARKANSAS/MONROE

ANSI Physical Location : ARKANSAS/MONROE

BIA Unit Range Number :

HEL Status

: NHEL: No agricultural commodity planted on undetermined fields

Wetland Status : Tract contains a wetland or farmed wetland

WL Violations : None

Owners : WILLIAMS FAMILY FARM LLC

Other Producers : None
Recon ID : None

| | | | Tract Land Dat | ta | | | |
|-----------|----------|--------------|----------------|------|------|------|-----------|
| Farm Land | Cropland | DCP Cropland | WBP | EWP | WRP | GRP | Sugarcane |
| 77.16 | 61.59 | 61.59 | 0.00 | 0.00 | 0.00 | 0.00 | 0.0 |

ARKANSAS MONROE

USDA

United States Department of Agriculture Farm Service Agency

FARM: 3488

Prepared: 11/12/24 10:53 AM CST

Crop Year: 2025

Form: FSA-156EZ

Abbreviated 156 Farm Record

| Tract | 1127 | Cont | hound | |
|-------|------|------|-------|--|
| ITact | 1121 | COIL | muea | |

| State Conservation | Other Conservation | Effective DCP Cropland | Double Cropped | CRP | MPL | DCP Ag. Rel Activity | SOD |
|-----------------------|-----------------------|------------------------|----------------|------|------|----------------------|------|
| 0.00 | 0.00 | 61.59 | 9.80 | 0.00 | 0.00 | 0.00 | 0.00 |

| DCP Crop Data | | | | | | | |
|-------------------|------------|-----------------------------|-----------|--|--|--|--|
| Crop Name | Base Acres | CCC-505 CRP Reduction Acres | PLC Yield | | | | |
| Wheat | 12.50 | 0.00 | 38 | | | | |
| Soybeans | 22.70 | 0.00 | 28 | | | | |
| Rice-Long Grain | 15.90 | 0.00 | 4661 | | | | |
| Rice-Medium Grain | 1.50 | 0.00 | 4661 | | | | |

TOTAL 52.60 0.00

NOTES

Tract Number : 1333

Description : J11,2A

FSA Physical Location : ARKANSAS/MONROE

ANSI Physical Location : ARKANSAS/MONROE

BIA Unit Range Number :

HEL Status : NHEL: No agricultural commodity planted on undetermined fields

Wetland Status : Tract contains a wetland or farmed wetland

WL Violations : None

Owners : WILLIAMS FAMILY FARM LLC

Other Producers : None Recon ID : None

| Tract Land Data | | | | | | | | | |
|-----------------------|-----------------------|------------------------|----------------|------|------|----------------------|-----------|--|--|
| Farm Land | Cropland | DCP Cropland | WBP | EWP | WRP | GRP | Sugarcane | | |
| 118.60 | 117.37 | 117.37 | 0.00 | 0.00 | 0.00 | 0.00 | 0.0 | | |
| State Conservation | Other Conservation | Effective DCP Cropland | Double Cropped | CRP | MPL | DCP Ag. Rel Activity | SOD | | |
| 0.00 | 0.00 | 117.37 | 18.30 | 0.00 | 0.00 | 0.00 | 0.00 | | |

| DCP Crop Data | | | | | | | |
|-------------------|------------|-----------------------------|-----------|--|--|--|--|
| Crop Name | Base Acres | CCC-505 CRP Reduction Acres | PLC Yield | | | | |
| Wheat | 31.00 | 0.00 | 38 | | | | |
| Soybeans | 56.50 | 0.00 | 28 | | | | |
| Rice-Long Grain | 39.50 | 0.00 | 4661 | | | | |
| Rice-Medium Grain | 3.80 | 0.00 | 4661 | | | | |

TOTAL 130.80 0.00

ARKANSAS MONROE

USDA

United States Department of Agriculture Farm Service Agency

FARM: 2402

Prepared: 11/12/24 10:52 AM CST

Crop Year: 2025

Form: FSA-156EZ

Abbreviated 156 Farm Record

Tract Number : 1317

Description : J10,1B

FSA Physical Location : ARKANSAS/MONROE
ANSI Physical Location : ARKANSAS/MONROE

BIA Unit Range Number :

HEL Status : NHEL: No agricultural commodity planted on undetermined fields

Wetland Status : Tract does not contain a wetland

WL Violations : None

Owners : WILLIAMS FAMILY FARM LLC

Other Producers : None Recon ID : None

| Tract Land Data | | | | | | | | | |
|-----------------------|-----------------------|------------------------|----------------|------|------|----------------------|-----------|--|--|
| Farm Land | Cropland | DCP Cropland | WBP | EWP | WRP | GRP | Sugarcane | | |
| 117.93 | 104.98 | 104.98 | 0.00 | 0.00 | 0.00 | 0.00 | 0.0 | | |
| State Conservation | Other Conservation | Effective DCP Cropland | Double Cropped | CRP | MPL | DCP Ag. Rel Activity | SOD | | |
| 0.00 | 0.00 | 104.98 | 26.90 | 0.00 | 0.00 | 0.00 | 0.00 | | |

| DCP Crop Data | | | |
|-------------------------|------------|-----------------------------|-----------|
| Crop Name | Base Acres | CCC-505 CRP Reduction Acres | PLC Yield |
| Wheat | 7.20 | 0.00 | 50 |
| Corn | 5.50 | 0.00 | 118 |
| Soybeans | 70.09 | 0.00 | 33 |
| Seed Cotton | 4.72 | 0.00 | 1344 |
| Unassigned Generic Base | 1.18 | 0.00 | 0 |
| Rice-Long Grain | 33.20 | 0.00 | 6512 |

TOTAL 121.89 0.00

NOTES



Monroe County, Arkansas



Common Land Unit

Non-Cropland; Cropland Tract Boundary

Wetland Determination Identifiers

- Restricted Use
- Limited Restrictions
- Exempt from Conservation Compliance Provisions

Imagery Year: 2023

2024 Program Year Map Created April 18, 2024

Farm **3488** Tract 1127

Tract Cropland Total: 61.59 acres

United States Department of Agriculture (USDA) Farm Service Agency (FSA) maps are for FSA Program administration only. This map does not represent a legal survey or reflect actual ownership; rather it depicts the information provided directly from the producer and/or National Agricultural Imagery Program (NAIP) imagery. The producer accepts the data 'as is' and assumes all risks associated with its use. USDA-FSA assumes no responsibility for actual or consequential damage incurred as a result of any user's reliance on this data outside FSA Programs. Wetland identifiers do not represent the size, shape, or specific determination of the area. Refer to your original determination (CPA-026 and attached maps) for exact boundaries and determinations or contact USDA Natural Resources Conservation Service (NRCS).



Monroe County, Arkansas



Common Land Unit

Non-Cropland; Cropland
Tract Boundary

Wetland Determination Identifiers

- Restricted Use
- ▼ Limited Restrictions
- Exempt from Conservation Compliance Provisions

Imagery Year: 2023

2024 Program Year
Map Created April 18, 2024

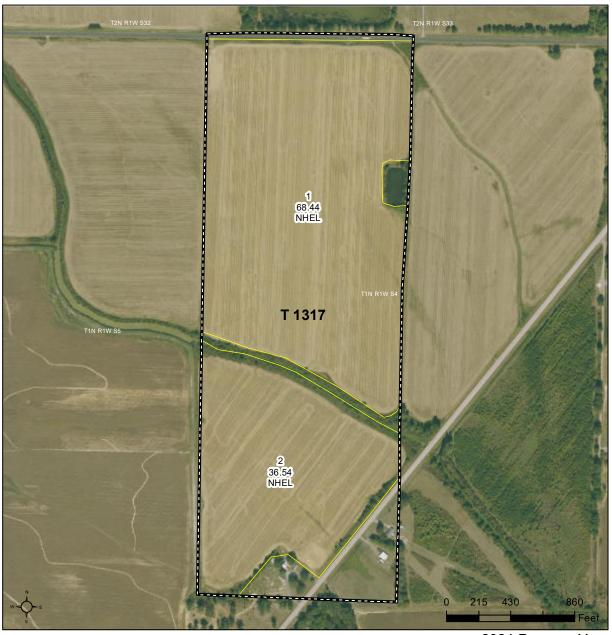
Farm **3488** Tract **1333**

Tract Cropland Total: 117.37 acres

United States Department of Agriculture (USDA) Farm Service Agency (FSA) maps are for FSA Program administration only. This map does not represent a legal survey or reflect actual ownership; rather it depicts the information provided directly from the producer and/or National Agricultural Imagery Program (NAIP) imagery. The producer accepts the data 'as is' and assumes all risks associated with its use. USDA-FSA assumes no responsibility for actual or consequential damage incurred as a result of any user's reliance on this data outside FSA Programs. Wetland identifiers do not represent the size, shape, or specific determination of the area. Refer to your original determination (CPA-026 and attached maps) for exact boundaries and determinations or contact USDA Natural Resources Conservation Service (NRCS).



Monroe County, Arkansas



Common Land Unit

Non-Cropland; Cropland
Tract Boundary

Wetland Determination Identifiers

- Restricted Use
- Limited Restrictions
- Exempt from Conservation Compliance Provisions

Imagery Year: 2023

2024 Program Year
Map Created April 18, 2024

Farm **2402** Tract **1317**

Tract Cropland Total: 104.98 acres

United States Department of Agriculture (USDA) Farm Service Agency (FSA) maps are for FSA Program administration only. This map does not represent a legal survey or reflect actual ownership; rather it depicts the information provided directly from the producer and/or National Agricultural Imagery Program (NAIP) imagery. The producer accepts the data 'as is' and assumes all risks associated with its use. USDA-FSA assumes no responsibility for actual or consequential damage incurred as a result of any user's reliance on this data outside FSA Programs. Wetland identifiers do not represent the size, shape, or specific determination of the area. Refer to your original determination (CPA-026 and attached maps) for exact boundaries and determinations or contact USDA Natural Resources Conservation Service (NRCS).



DISCLOSURE STATEMENT: Lile Real Estate, Inc. is the listing agency for the owner of the property described within this offering brochure. A representative of Lile Real Estate, Inc. must be present to conduct a showing.

The management of Lile Real Estate, Inc. respectfully requests that interested parties contact us in advance to schedule a proper showing and do not attempt to tour or trespass on the property on their own. Thank you for your cooperation.

Some images shown within this offering brochure are used for representative purposes and may not have been taken on location at the subject property. This offering is subject to errors, omissions, change or withdrawal without notice. All information provided herein is intended as a general guideline and has been provided by sources deemed reliable, but the accuracy of which we cannot guarantee.

Connecting Land Buyers and Sellers Since 1993.

Lile Real Estate is a dedicated team of professionals with an in-depth understanding and a network of qualified buyers within the Mid-South and across the country. For over 30 years, we've connected land sellers with buyers in Arkansas, Louisiana, Mississippi, and Tennessee. In the last five years alone, we surpassed \$500 million in sales. You can be a part of that success story.









For more information or to schedule a property tour, contact:

GAR LILE

501.920.7015 (m) glile@lilerealestate.com

GARDNER LILE

501.658.9275 (m) gardner@lilerealestate.com

Scan for more info





401 Autumn Road Little Rock, AR 72211

WWW.LILEREALESTATE.COM



501.374.3411 (Office) 501.421.0031 (Fax)

INFO@LILEREALESTATE.COM