TURNER ROAD FARM

An Agricultural Investment Opportunity

160± Total Acres • \$1,032,000.00 • Chicot County, Arkansas

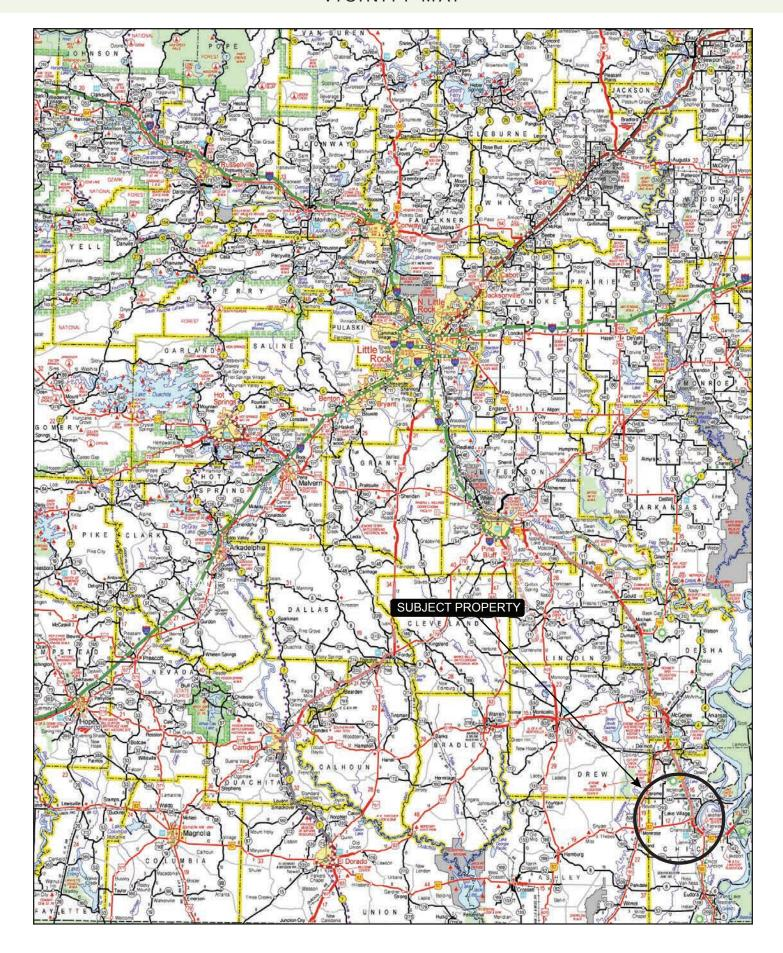




AGRICULTURE | RECREATION | TIMBERLAND

Traditional Brokerage + Sealed Bids + Consulting

LICENSED IN ARKANSAS, LOUISIANA, MISSISSIPPI, AND TENNESSEE



PROPERTY SUMMARY

Description:

The Turner Road Farm consists of 160± acres offering an agricultural investment opportunity located just outside of Lake Village, Arkansas. The Farm Service Agency reports a total of 156.5± acres with 150.92± acres being tillable. The tillable acreage has historically been planted in rice and soybeans. The farm is in close proximity to multiple grain elevators, tractor dealerships, seed and chemical depots, and strong farm tenant community. The tract has frontage along the Big Bayou.

There is county road frontage and all-weather access from Shelton-Turner Road. Included in the offering is a brick home that is currently unoccupied but has potential to be remodeled and used as a residence or a hunting camp. Additionally there is a mobile home on the property.

Location:

Lake Village; Chicot County, Arkansas; Southern Region of Arkansas

Mileage Chart

Lake Village, AR 9 Miles Greenville, MS 29 Miles Monticello, AR 44 Miles Monroe, LA 83 Miles

Acreage: 160± total acres

Access: County road frontage and all-weather access from Shelton-Turner Road

Recreation: Waterfowl hunting opportunities exist on the property.

Hunting Lease: Open for 2025-2026 season

Irrigation: One (1) 8" discharge gearhead well

Farming Contract: Open for 2025

Farm Bases: Farm Service Agency (FSA) 156EZ documents and field maps can be

found in this brochure.

Disclosure: There is a mobile home on the property that is currently occupied.

All parties shall recognize that individuals residing in the mobile home shall have to a date (to be determined) in the Spring of 2025 to remove all personal items from the mobile home located on these lands. The mobile home has been flagged / surveyed out and additional verbiage is forthcoming per the removal of these items and

length of term to do so, from Sellers legal council.

PROPERTY SUMMARY

Real Estate Taxes:	Parcel Number	Acreage	Estimated Tax
	010-05052-000	90.77	
	010-05048-000	29.23	
	010-05166-000	40	
		160.00	

Mineral Rights: All mineral rights owned by the Seller, if any, shall transfer to the Buyer.

Offering Price: \$1,032,000 (\$6,450.00 per acre)

To learn more about Turner Road Farm or to schedule a property tour, contact Brandon Stafford of Lile Real Estate, Inc.

Brandon Stafford 501-416-9748 (m) | bstafford@lilerealestate.com

DATA SCOUT PARCEL CARD INFORMATION



1) SEAMAN JIMMY ETUX DIANNE

Address: 337 SHELTON TURNER RD

Legal: PT NW1/4 SE1/4 MPDA BEG @ POINT 264' N OF SE COR OF SD NW1/4 SE1/4 OF SD SEC 8-16-3 TH RUN W PARALLEL WITH S BDRY LINE OF SD SEC 825' TH N PARALLEL WITH E BDRY LINE OF SD SEC FOR 264' TH E PARALLEL WITH S BDRY LINE OF SD NW1/4 SE1/4 OF SD SEC 8 FOR 825' TO PT ON E BDRY LN OF SD NW1/4 SE1/4 OF SEC 8 TH S AL E BDRY LN OF SD SEC FOR 264' TO POB BEING SAME LAND CONVEYED TO JEWELL ROWLAND & RICHARD C ROWLAND IN DEED RECORD BOOK R-9 PG 471 CONTAINING 5 AC MOL, ALSO ALL NW1/4 SE1/4 , PT NW1/4 SP1/4 MPDA BEG @ NW COR NW1/4 SE1/4 OF SD SEC TH RUN E A N BDRY NW1/4 SE1/4 SD SEC FOR 1320' TO NE COR TH RUN S AL E BDRY LINES OF SD SEC FOR 264'TH PARALLELL WITH N BDRY LINE OF SD SEC FOR 1320' TH N AL W BDRY LINE OF SD SEC FOR 264' TO POB CONTAINING 8 AC MOL,

Parcel: 010-05048-000 RPID: 5943 Acres: 29.23

2) SEAMAN LINDA DIANE TURNER

Address: 333 SHELTON TURNER RD

Legal: SW1/4 SE1/4; NE1/4 SW1/4; 264X495 SW COR NW4 SE4 & 264X1320' OFF S SD SW4 SE4

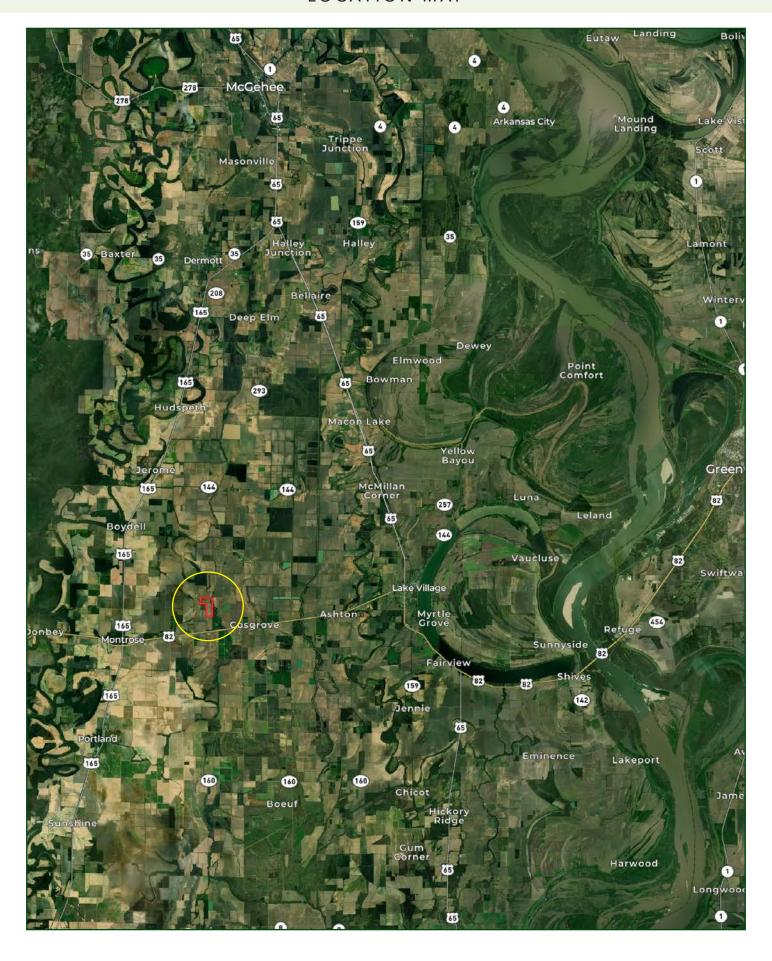
Parcel: 010-05052-000 RPID: 5948 Acres: 90.77

3) SEAMAN LINDA DIANE TURNER

Address: N/A Legal: NW1/4 NE1/4

Parcel: 010-05166-000 RPID: 6067 Acres: 40

LOCATION MAP




AERIAL MAP





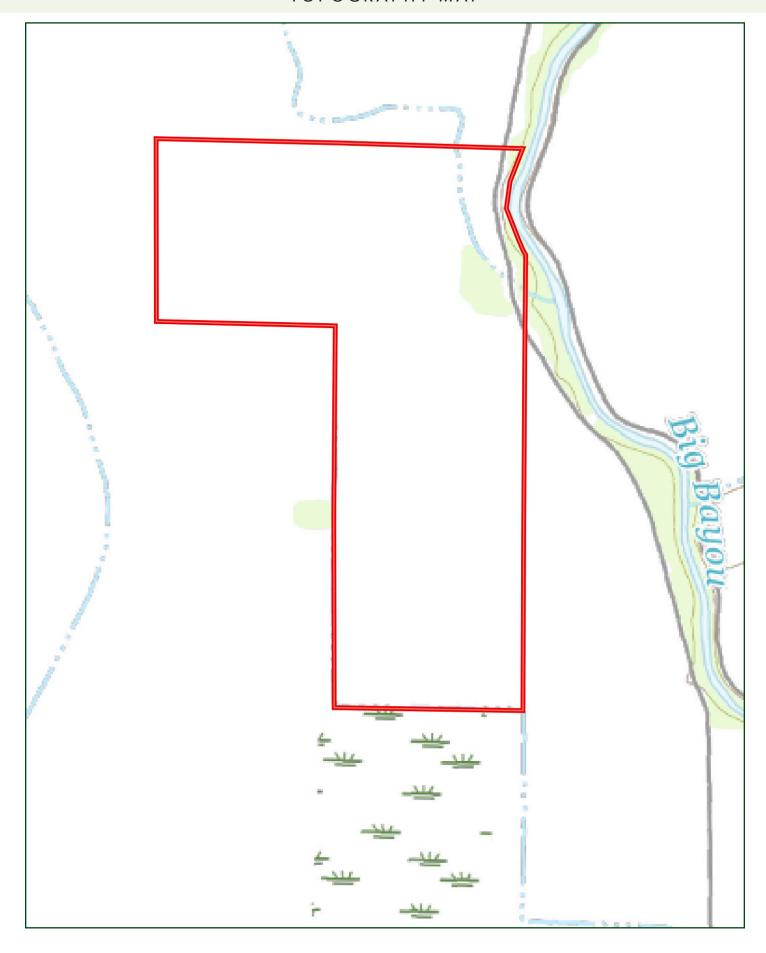


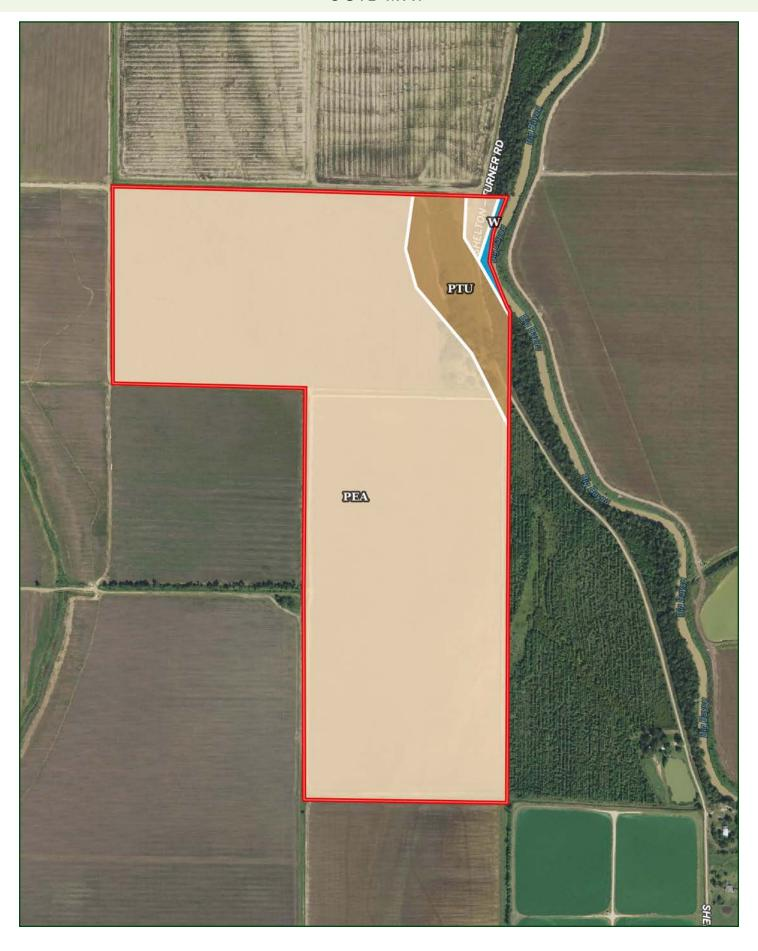












SOIL MAP KEY

SOIL CODE	SOIL DESCRIPTION	ACRES	%	CPI	NCCPI	CAP
PeA	Perry clay, 0 to 1 percent slopes	145.8 4	92.45	0	48	3w
PtU	Portland clay, 0 to 3 percent slopes	11.12	7.05	0	57	3w
W	Water	0.78	0.49	0	302	940
TOTALS		157.7 4(*)	100%	-	48.39	3.0

(*) Total acres may differ in the second decimal compared to the sum of each acreage soil. This is due to a round error because we only show the acres of each soil with two decimal.



Grazing Cultivation

- (c) climatic limitations (e) susceptibility to erosion
- (s) soil limitations within the rooting zone (w) excess of water

FARM SERVICE AGENCY

ARKANSAS

CHICOT

United States Department of Agriculture
Farm Service Agency

FARM: 3007

Prepared: 8/20/24 9:29 AM CST

Crop Year: 2024

Form: FSA-156EZ

See Page 4 for non-discriminatory Statements.

Abbreviated 156 Farm Record

Operator Name : PHILLIP M BAUGH

CRP Contract Number(s) : None

Recon ID : 05-017-2009-23

Transferred From : None
ARCPLC G/l/F Eligibility : Eligible

Farm Land Data									
Farmland	Cropland	DCP Cropland	WBP	EWP	WRP	GRP	Sugarcane	Farm Status	Number Of Tracts
156.50	150.92	150.92	0.00	0.00	0.00	0.00	0.0	Active	3
State Conservation	Other Conservation	Effective DCP	Cropland	Double	Cropped	CRP	MPL	DCP Ag.Rel. Activity	SOD
0.00	0.00	150.92		0.	00	0.00	0.00	0.00	0.00

Crop Election Choice				
ARC Individual	ARC County	Price Loss Coverage		
None	WHEAT, SORGH, SOYBN	RICE-LGR, RICE-MGR		

DCP Crop Data					
Crop Name	Base Acres	CCC-505 CRP Reduction Acres	PLC Yield	HIP	
Wheat	25.30	0.00	35	0	
Grain Sorghum	22.40	0.00	48		
Soybeans	2.60	0.00	28	100	
Rice-Long Grain	92.30	0.00	4978		
Rice-Medium Grain	4.80	0.00	4978		

TOTAL 147.40 0.00

NOTES

Tract Number : 1604

Description : B9

FSA Physical Location : ARKANSAS/CHICOT

ANSI Physical Location : ARKANSAS/CHICOT

BIA Unit Range Number

HEL Status : NHEL: No agricultural commodity planted on undetermined fields

Wetland Status : Wetland determinations not complete

WL Violations : None

Owners : DIANNET SEAMAN

Other Producers : ELLIOTT BROTHERS FARM PARTNERSHIP

Recon ID : None

FARM SERVICE AGENCY

ARKANSAS CHICOT

United States Department of Agriculture
Farm Service Agency

Crop Year: 2024

FARM: 3007

Prepared: 8/20/24 9:29 AM CST

Form: FSA-156EZ

Abbreviated 156 Farm Record

Tract	

act 1604 Conti	nued						
Farm Land	Cropland	DCP Cropland	WBP	EWP	WRP	GRP	Sugarcane
119.74	119.74	119.74	0.00	0.00	0.00	0.00	0.0
State Conservation	Other Conservation	Effective DCP Cropland	Double Cropped	CRP	MPL	DCP Ag. Rel Activity	SOD
0.00	0.00	119.74	0.00	0.00	0.00	0.00	0.00

DCP Crop Data					
Crop Name	Base Acres	CCC-505 CRP Reduction Acres	PLC Yield		
Wheat	17.40	0.00	35		
Grain Sorghum	19.90	0.00	48		
Soybeans	2.60	0.00	28		
Rice-Long Grain	73.50	0.00	4978		
Rice-Medium Grain	3.30	0.00	4978		

TOTAL 116.70 0.00

NOTES

Tract Number : 2141

Description : B9

FSA Physical Location : ARKANSAS/CHICOT

ANSI Physical Location : ARKANSAS/CHICOT

BIA Unit Range Number :

HEL Status : NHEL: No agricultural commodity planted on undetermined fields

Wetland Status : Wetland determinations not complete

WL Violations : None

Owners : DIANNET SEAMAN, JIMMY SEAMAN
Other Producers : ELLIOTT BROTHERS FARM PARTNERSHIP

Recon ID : None

Tract Land Data							
Farm Land	Cropland	DCP Cropland	WBP	EWP	WRP	GRP	Sugarcane
8.30	8.30	8.30	0.00	0.00	0.00	0.00	0.0
State Conservation	Other Conservation	Effective DCP Cropland	Double Cropped	CRP	MPL	DCP Ag. Rel Activity	SOD
0.00	0.00	8.30	0.00	0.00	0.00	0.00	0.00

	DC	P Crop Data	
Crop Name	Base Acres	CCC-505 CRP Reduction Acres	PLC Yield

FARM SERVICE AGENCY

ARKANSAS

Form: FSA-156EZ

СНІСОТ

USDA United States Department of Agriculture Farm Service Agency

FARM: 3007 Prepared: 8/20/24

Prepared: 8/20/24 9:29 AM CST

Crop Year: 2024

Abbreviated 156 Farm Record

			and the state of t	
Tract	2141	Conti	inued	

Wheat	2.10	0.00	36
Grain Sorghum	0.60	0.00	43
Rice-Long Grain	4.80	0.00	4978
Rice-Medium Grain	0.50	0.00	4978

TOTAL 8.00 0.00

NOTES

Tract Number : 2142

Description : B9

FSA Physical Location : ARKANSAS/CHICOT

ANSI Physical Location : ARKANSAS/CHICOT

BIA Unit Range Number :

HEL Status : NHEL: No agricultural commodity planted on undetermined fields

Wetland Status : Wetland determinations not complete

WL Violations : None

Owners : DIANNET SEAMAN, JIMMY SEAMAN
Other Producers : ELLIOTT BROTHERS FARM PARTNERSHIP

Recon ID : None

Tract Land Data							
Farm Land	Cropland	DCP Cropland	WBP	EWP	WRP	GRP	Sugarcane
28.46	22.88	22.88	0.00	0.00	0.00	0.00	0.0
State Conservation	Other Conservation	Effective DCP Cropland	Double Cropped	CRP	MPL	DCP Ag. Rel Activity	SOD
0.00	0.00	22.88	0.00	0.00	0.00	0.00	0.00

DCP Crop Data							
Crop Name	Base Acres	CCC-505 CRP Reduction Acres	PLC Yield				
Wheat	5.80	0.00	35				
Grain Sorghum	1.90	0.00	48				
Rice-Long Grain	14.00	0.00	4978				
Rice-Medium Grain	1.00	0.00	4978				

TOTAL 22.70 0.00

NOTES



Chicot County, Arkansas



Common Land Unit

Non-Cropland; Cropland
Tract Boundary

Wetland Determination Identifiers

Restricted Use

7 Limited Restrictions

Exempt from Conservation Compliance Provisions

Imagery Year: 2023

2024 Program Year
Map Created April 17, 2024

Farm **3007** Tract **1604**

Tract Cropland Total: 119.74 acres

United States Department of Agriculture (USDA) Farm Service Agency (FSA) maps are for FSA Program administration only. This map does not represent a legal survey or reflect actual ownership; rather it depicts the information provided directly from the producer and/or National Agricultural Imagery Program (NAIP) imagery. The producer accepts the data 'as is' and assumes all risks associated with its use. USDA-FSA assumes no responsibility for actual or consequential damage incurred as a result of any user's reliance on this data outside FSA Programs. Wetland identifiers do not represent the size, shape, or specific determination of the area. Refer to your original determination (CPA-026 and attached maps) for exact boundaries and determinations or contact USDA Natural Resources Conservation Service (NRCS).



Chicot County, Arkansas



Common Land Unit

Non-Cropland; Cropland
Tract Boundary

Wetland Determination Identifiers

- Restricted Use
 - 7 Limited Restrictions
- Exempt from Conservation Compliance Provisions

Imagery Year: 2023

2024 Program Year
Map Created April 17, 2024

Farm **3007** Tract **2141**

Tract Cropland Total: 8.30 acres

United States Department of Agriculture (USDA) Farm Service Agency (FSA) maps are for FSA Program administration only. This map does not represent a legal survey or reflect actual ownership; rather it depicts the information provided directly from the producer and/or National Agricultural Imagery Program (NAIP) imagery. The producer accepts the data 'as is' and assumes all risks associated with its use. USDA-FSA assumes no responsibility for actual or consequential damage incurred as a result of any user's reliance on this data outside FSA Programs. Wetland identifiers do not represent the size, shape, or specific determination of the area. Refer to your original determination (CPA-026 and attached maps) for exact boundaries and determinations or contact USDA Natural Resources Conservation Service (NRCS).



Chicot County, Arkansas



Common Land Unit

Non-Cropland; Cropland
Tract Boundary

Wetland Determination Identifiers

- Restricted Use
- Limited Restrictions
- Exempt from Conservation Compliance Provisions

Imagery Year: 2023

2024 Program Year
Map Created April 17, 2024

Farm **3007** Tract **2142**

Tract Cropland Total: 22.88 acres

United States Department of Agriculture (USDA) Farm Service Agency (FSA) maps are for FSA Program administration only. This map does not represent a legal survey or reflect actual ownership; rather it depicts the information provided directly from the producer and/or National Agricultural Imagery Program (NAIP) imagery. The producer accepts the data 'as is' and assumes all risks associated with its use. USDA-FSA assumes no responsibility for actual or consequential damage incurred as a result of any user's reliance on this data outside FSA Programs. Wetland identifiers do not represent the size, shape, or specific determination of the area. Refer to your original determination (CPA-026 and attached maps) for exact boundaries and determinations or contact USDA Natural Resources Conservation Service (NRCS).

ILILIA ESTATE

DISCLOSURE STATEMENT

Lile Real Estate, Inc. is the listing agency for the owner of the property described within this offering brochure.

A representative of Lile Real Estate, Inc. must be present to conduct a showing. The management of Lile Real Estate, Inc. respectfully requests that interested parties contact us in advance to schedule a proper showing and do not attempt to tour or trespass on the property on their own. Thank you for your cooperation.

Some images shown within this offering brochure are used for representative purposes and may not have been taken on location at the subject property.

This offering is subject to errors, omissions, change or withdrawal without notice. All information provided herein is intended as a general guideline and has been provided by sources deemed reliable, but the accuracy of which we cannot guarantee.





401 Autumn Road | Little Rock, AR 72211 501.374.3411 (office) | 501.421.0031 (fax)

info@lilerealestate.com | www.lilerealestate.com



AGRICULTURE | RECREATION | TIMBERLAND

Traditional Brokerage + Sealed Bids + Consulting