BEEDEVILLE FARM

An Agricultural and Recreational Investment Opportunity

720± Total Acres • \$4,860,000.00 • Jackson County, Arkansas





AGRICULTURE | RECREATION | TIMBERLAND

Traditional Brokerage + Sealed Bids + Consulting

LICENSED IN ARKANSAS, LOUISIANA, MISSISSIPPI, AND TENNESSEE

ILILIA ESTATE

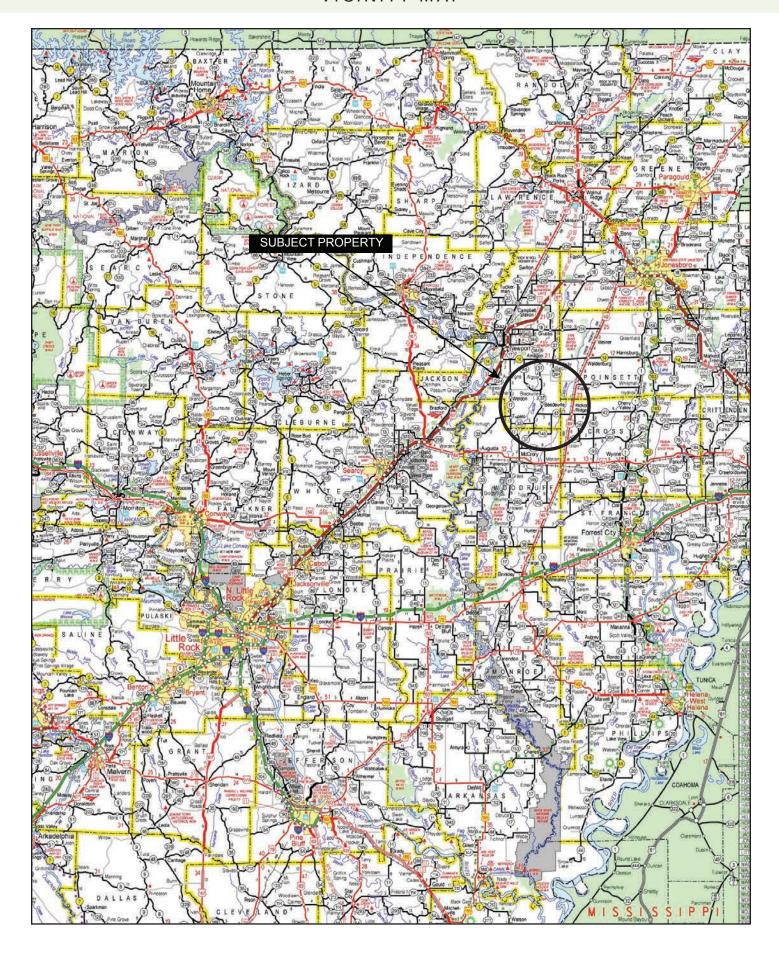
DISCLOSURE STATEMENT

Lile Real Estate, Inc. is the listing agency for the owner of the property described within this offering brochure.

A representative of Lile Real Estate, Inc. must be present to conduct a showing. The management of Lile Real Estate, Inc. respectfully requests that interested parties contact us in advance to schedule a proper showing and do not attempt to tour or trespass on the property on their own. Thank you for your cooperation.

Some images shown within this offering brochure are used for representative purposes and may not have been taken on location at the subject property.

This offering is subject to errors, omissions, change or withdrawal without notice. All information provided herein is intended as a general guideline and has been provided by sources deemed reliable, but the accuracy of which we cannot guarantee.



PROPERTY SUMMARY

Description:

The Beedeville Farm consists of approximately 720± acres in one contiguous tract located in Jackson County, Arkansas just east of the town of Beedeville. The farm has excellent access from Arkansas State Highways 37 and 42. The Farm Service Agency office reports a total of 576.95± cropland acres that are all irrigated by a total of five (5) wells and two (2) portable re-lifts in the slough. Portions of the farm have been leveled in the past and are considered improved. The farm has a crop historical crop rotation of rice, and soybeans. The tillable acreage is leased to Shawn Powell on a crop share for the 2024 and 2025 crop years. Additional annual income is produced by the 44.4± acres enrolled in the Conservation Reserve Program.

The farm is located between the Cache River and Bayou DeView which are both famous waterfowl flyways. Waterfowl hunting opportunities exist on the farm in both the agricultural fields and the 36± acre slough that runs through the farm. Historically the hunting rights have been leased out for additional annual income but could be retained for a new owner to enjoy.

For more information, or to schedule a property contact Gardner Lile (mobile: 501-658-9275), or Robert Moery (mobile: 501-516-5067) of Lile Real Estate. Inc.

Location:

Beedeville, Arkansas; Jackson County; Northeastern Region of Arkansas

Mileage Chart

Newport, AR	19 Miles
Bald Knob, AR	35 Miles
Brinkley, AR	45 Miles
Jonesboro, AR	45 Miles
Searcy, AR	48 Miles
Memphis, TN	80 Miles
Little Rock, AR	97 Miles

Acreage: 720± total acres

Access: Arkansas State Highway 42 and Jackson Road 148

Irrigation: All of the tillable acreage is irrigated by six wells. An irrigation map can

be found in this brochure.

Soils: Class II: 4%

Class III: 96%

Farm Bases: Farm Service Agency (FSA) 156EZ documents can be found in this bro-

chure.

PROPERTY SUMMARY

Farming Contract: The tillable acreage is leased to Shawn Powell for the 2024 and 2025

crop year on a crop share.

Real Estate Taxes: More information can be provided upon request.

Mineral Rights: All mineral rights owned by the Seller, if any, shall transfer to the Buyer.

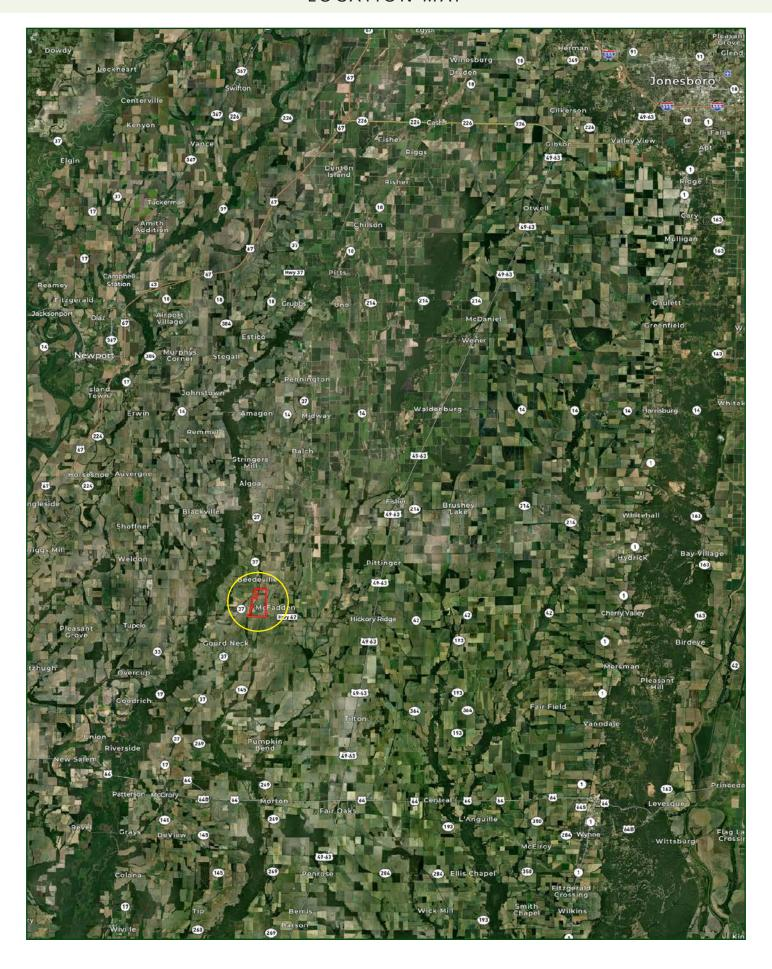
Offering Price: \$4,860,000.00 (\$6,750.00 per surveyed acre)

Questions concerning this offering or to schedule a property tour should be directed to Gardner Lile or Robert Moery of Lile Real Estate, Inc.

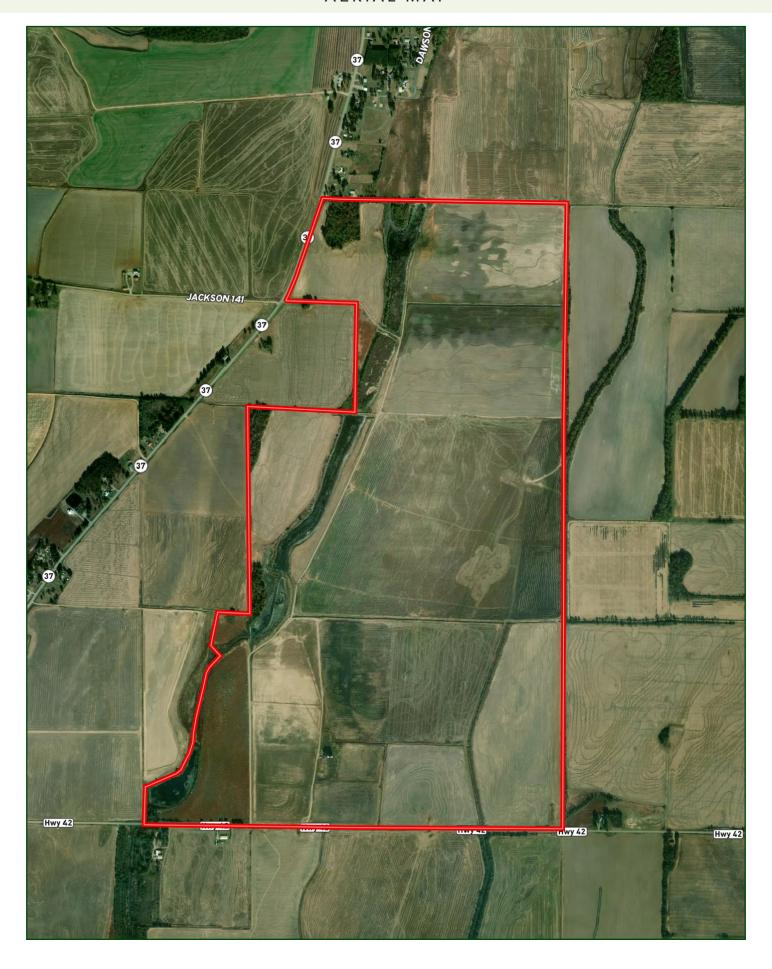
Gardner Lile 501-658-9275 (m) | gardner@lilerealestate.com

Robert Moery 501-516-5067 (m) | rmoery@lilerealestate.com

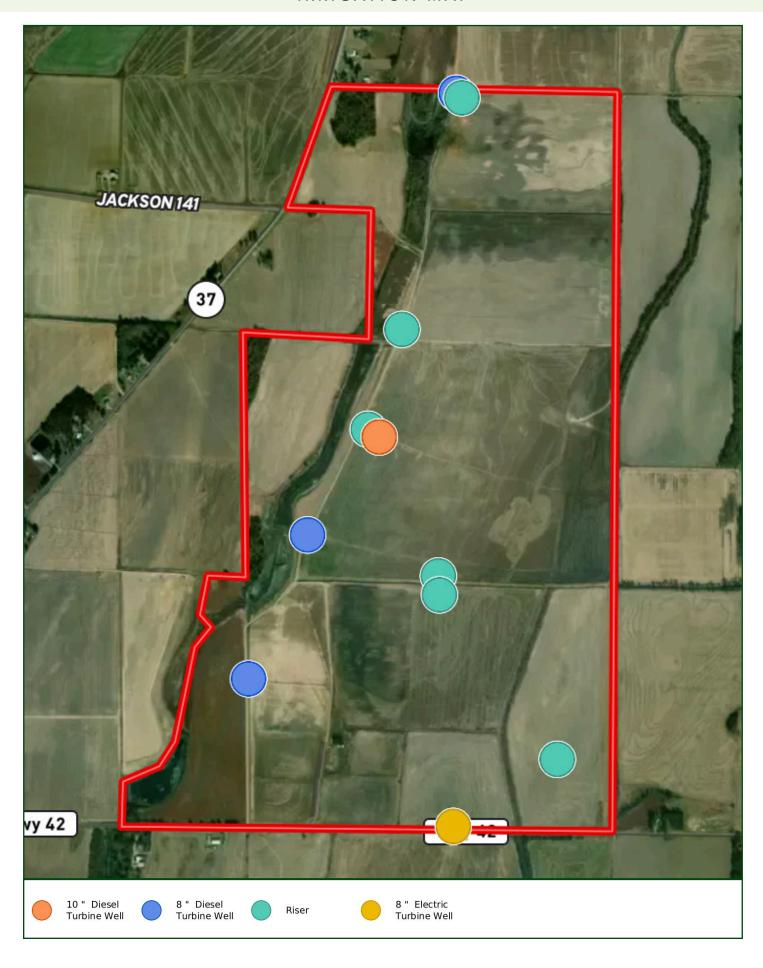
LOCATION MAP



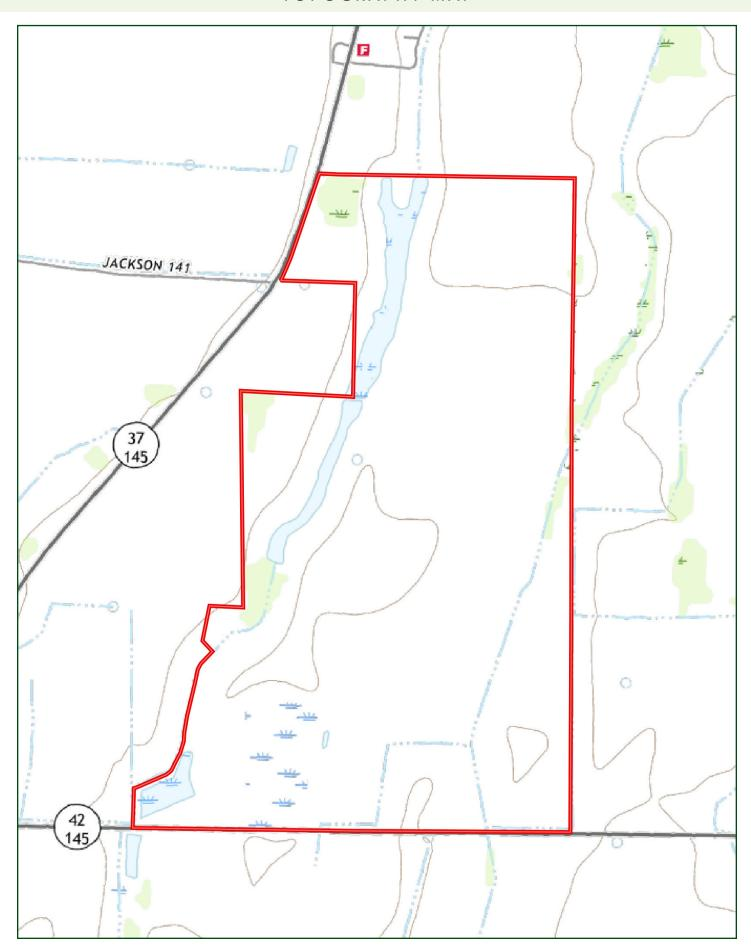
AERIAL MAP

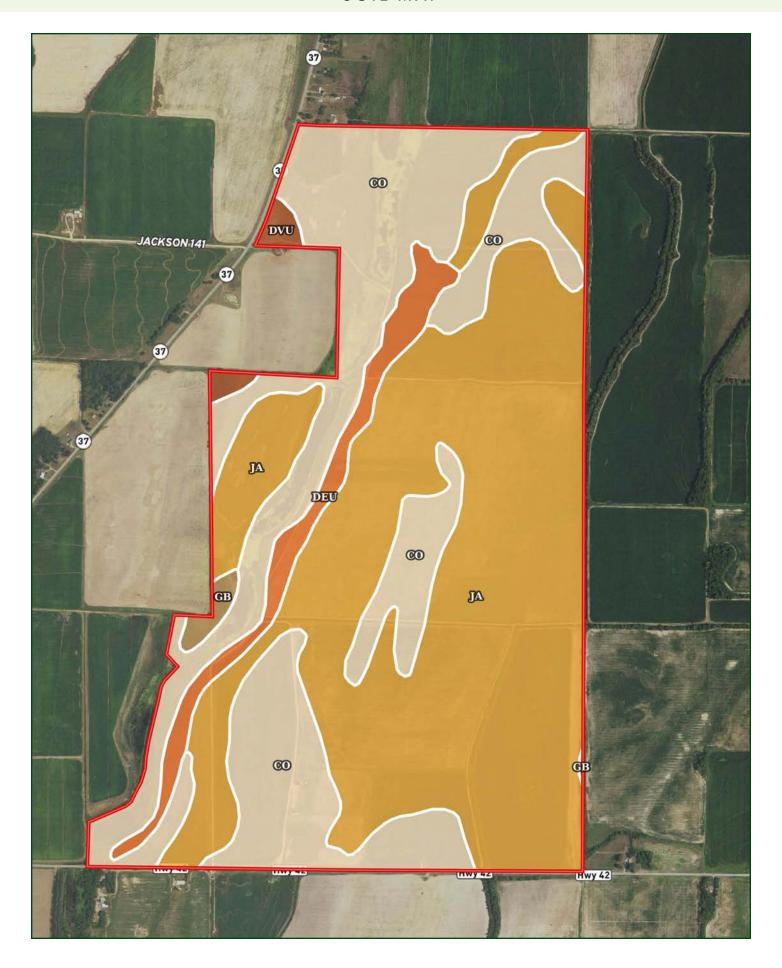


IRRIGATION MAP



TOPOGRAPHY MAP





SOIL MAP KEY

SOIL CODE	SOIL DESCRIPTION	ACRES	%	CPI	NCCPI	CAP
Ja	Jackport silty clay loam, 0 to 1 percent slopes	410.0 3	56.66	0	61	3w
Со	Crowley silt loam	265.5 1	36.69	0	72	3w
DeU	Dexter silt loam, undulating	36.03	4.98	0	84	2e
DvU	Dundee silt loam, undulating	6.73	0.93	0	85	2w
Gb	Grubbs silt loam	5.35	0.74	0	80	3w
TOTALS		723.6 5(*)	100%		66.54	2.94

(*) Total acres may differ in the second decimal compared to the sum of each acreage soil. This is due to a round error because we only show the acres of each soil with two decimal.



Grazing Cultivation

- (c) climatic limitations (e) susceptibility to erosion
- (s) soil limitations within the rooting zone (w) excess of water

FARM SERVICE AGENCY

ARKANSAS JACKSON

USDA

United States Department of Agriculture Farm Service Agency

FARM: 4789

Prepared: 2/5/24 2:39 PM CST

Crop Year: 2024

Form: FSA-156EZ

See Page 3 for non-discriminatory Statements.

Abbreviated 156 Farm Record

 Operator Name
 : SHAWN POWELL

 CRP Contract Number(s)
 : 406C, 407B

 Recon ID
 : 05-067-2020-9

Transferred From : None
ARCPLC G//F Eligibility : Eligible

Farm Land Data									
Farmland	Cropland	DCP Cropland	WBP	EWP	WRP	GRP	Sugarcane	Farm Status	Number Of Tracts
915.14	857.91	857.91	0.00	0.00	0.00	0.00	0.0	Active	3
State Conservation	Other Conservation	Effective DCP	Cropland	Double	Cropped	CRP	MPL	DCP Ag.Rel. Activity	SOD
0.00	0.00	776.91		75	.94	81.00	0.00	0.00	0.00

Crop Election Choice					
ARC Individual ARC County Price Loss Coverage					
None	SOYBN	SORGH, SNFLR, RICE-LGR, RICE-MGR			

DCP Crop Data						
Crop Name	Base Acres	CCC-505 CRP Reduction Acres	PLC Yield	HIP		
Grain Sorghum	27.21	0.00	55			
Sunflowers	7.94	0.00	576			
Soybeans	388.62	0.00	21	100		
Rice-Long Grain	410.02	0.00	4805			
Rice-Medium Grain	19.01	0.00	4680			

TOTAL 852.80 0.00

NOTES

Tract Number : 3835

 Description
 : P17/2A Sec 9/16 T 10N

 FSA Physical Location
 : ARKANSAS/JACKSON

 ANSI Physical Location
 : ARKANSAS/JACKSON

BIA Unit Range Number :

HEL Status : NHEL: No agricultural commodity planted on undetermined fields

Wetland Status : Wetland determinations not complete

WL Violations : None

 Owners
 : PEACOCK FARM TRUST

 Other Producers
 : THERESA POWELL

 Recon ID
 : 05-067-2007-18

FARM SERVICE AGENCY

ARKANSAS JACKSON

Form: FSA-156EZ

USDA United States Department of Agriculture Farm Service Agency

Abbreviated 156 Farm Record

FARM: 4789

Prepared: 2/5/24 2:39 PM CST

Crop Year: 2024

Tract Land Data

Tract 3835 (Continued
--------------	-----------

Farm Land	Cropland	DCP Cropland	WBP	EWP	WRP	GRP	Sugarcane
730.17	685.74	685.74	0.00	0.00	0.00	0.00	0.0
State Conservation	Other Conservation	Effective DCP Cropland	Double Cropped	CRP	MPL	DCP Ag. Rel Activity	SOD
0.00	0.00	641.34	63.50	44.40	0.00	0.00	0.00

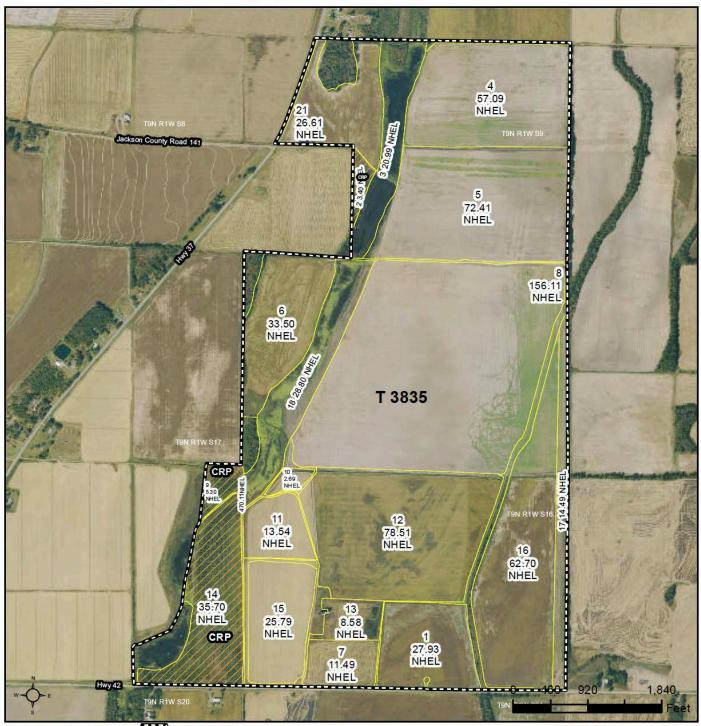
DCP Crop Data					
Crop Name	Base Acres	CCC-505 CRP Reduction Acres	PLC Yield		
Grain Sorghum	22.49	0.00	55		
Sunflowers	6.56	0.00	576		
Soybeans	321.17	0.00	21		
Rice-Long Grain	338.86	0.00	4805		
Rice-Medium Grain	15.71	0.00	4680		

TOTAL 704.79 0.00

NOTES



Jackson County, Arkansas



Common Land Unit Tract Boundary

Non-Cropland; Cropland

Imagery Year: 2023

2024 Program Year
Map Created April 18, 2024

Farm 4789 Tract 3835

Wetland Determination Identifiers

Restricted Use

7 Limited Restrictions

Exempt from Conservation Compliance Provisions

Tract Cropland Total: 685.74 acres

United States Department of Agriculture (USDA) Farm Service Agency (FSA) maps are for FSA Program administration only. This map does not represent a legal survey or reflect actual ownership; rather it depicts the information provided directly from the producer and/or National Agricultural Imagery Program (NAIP) imagery. The producer accepts the data 'as is' and assumes all risks associated with its use. USDA-FSA assumes no responsibility for actual or consequential damage incurred as a result of any user's reliance on this data outside FSA Programs. Wetland identifiers do not represent the size, shape, or specific determination of the area. Refer to your original determination (CPA-026 and attached maps) for exact boundaries and determinations or contact USDA Natural Resources Conservation Service (NRCS).









































401 Autumn Road | Little Rock, AR 72211 501.374.3411 (office) | 501.421.0031 (fax)

info@lilerealestate.com | www.lilerealestate.com



AGRICULTURE | RECREATION | TIMBERLAND

Traditional Brokerage + Sealed Bids + Consulting