

OFFERED FOR SALE

WEST MAGNOLIA 80

A Timberland and Recreational Investment Opportunity

80± Acres • Columbia County, Arkansas

OFFERED BY



AGRICULTURE | RECREATION | TIMBERLAND

Traditional Brokerage + Sealed Bids + Consulting



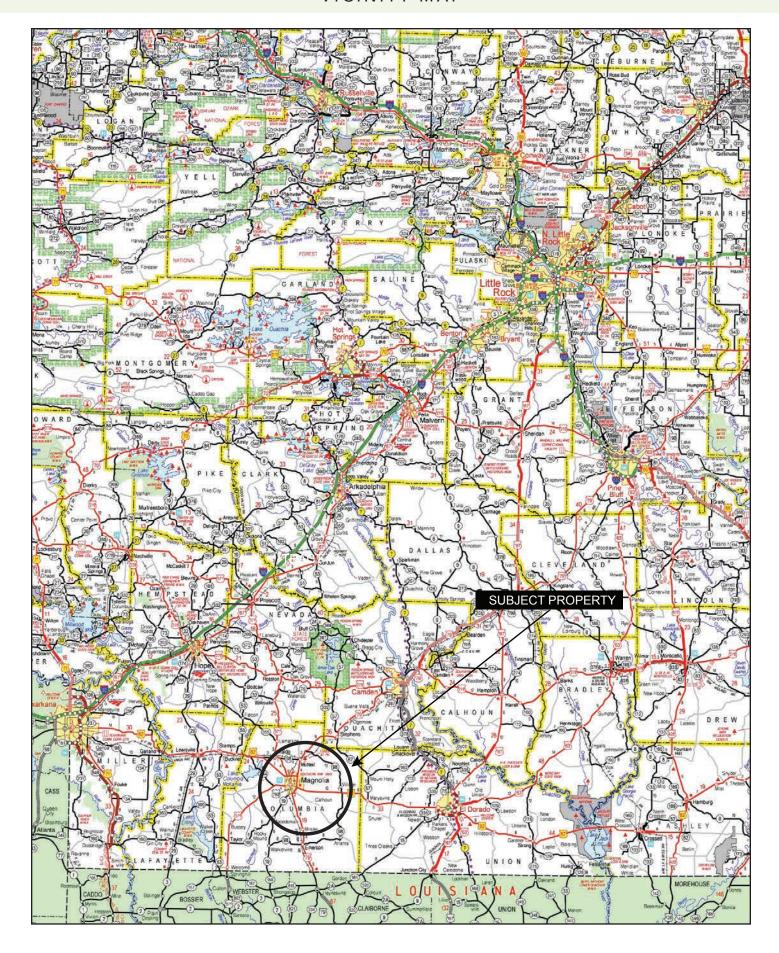
DISCLOSURE STATEMENT

Lile Real Estate, Inc. is the listing agency for the owner of the property described within this offering brochure.

A representative of Lile Real Estate, Inc. must be present to conduct a showing. The management of Lile Real Estate, Inc. respectfully requests that interested parties contact us in advance to schedule a proper showing and do not attempt to tour or trespass on the property on their own. Thank you for your cooperation.

Some images shown within this offering brochure are used for representative purposes and may not have been taken on location at the subject property.

This offering is subject to errors, omissions, change or withdrawal without notice. All information provided herein is intended as a general guideline and has been provided by sources deemed reliable, but the accuracy of which we cannot guarantee.



PROPERTY SUMMARY

Description: West Magnolia 80 offers an 80± acre timberland and recreational

investment opportunity in Columbia County, Arkansas. The property is two (2) miles west of Magnolia and easily accessible via Columbia County Road 145. Of the 80± acres, approximately 10± acres had a rotation harvest and is ready to be replanted. The remaining consists of 12± acres of pine sawtimber and pine chip-in-saw, 50± acres of mature

oak timber, and 8± acres in power line right of ways.

Deer, turkey, and small game hunting opportunities exist on the property. The power line right of ways act as shooting lanes for deer hunting and could also be planted in food plots to further improve hunting potential. The property could be used for other recreational opportunities such as ATV-riding, camping, and more - all just minutes

away from Magnolia.

Location: Magnolia, Arkansas; Columbia County; Southwestern Region of

Arkansas

Mileage Chart

Magnolia, AR	2 Miles
El Dorado, AR	37 Miles
Camden, AR	39 Miles
Hope, AR	45 Miles
Texarkana, AR	57 Miles
Shreveport, LA	79 Miles
Little Rock, AR	137 Miles
Dallas, TX	237 Miles

Acreage: 80± acres

Access: Columbia County Road 145

Recreation: Deer, turkey, and small game hunting opportunities exist.

Real Estate Taxes: \$95.86 (estimated)

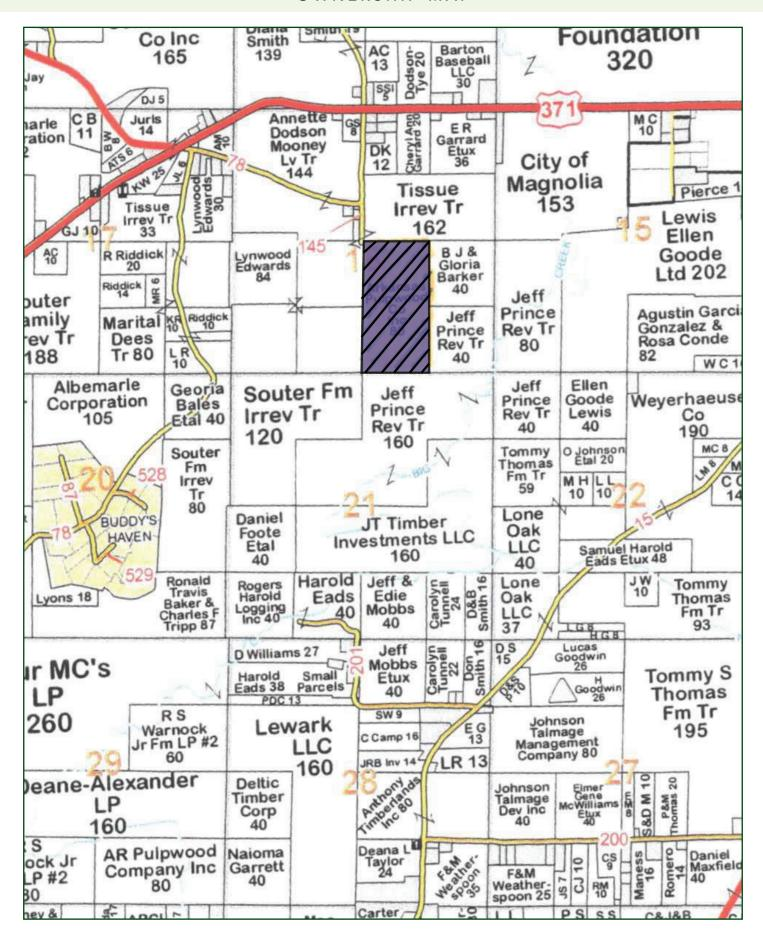
Mineral Rights: All mineral rights owned by the Seller, if any, shall not transfer to the

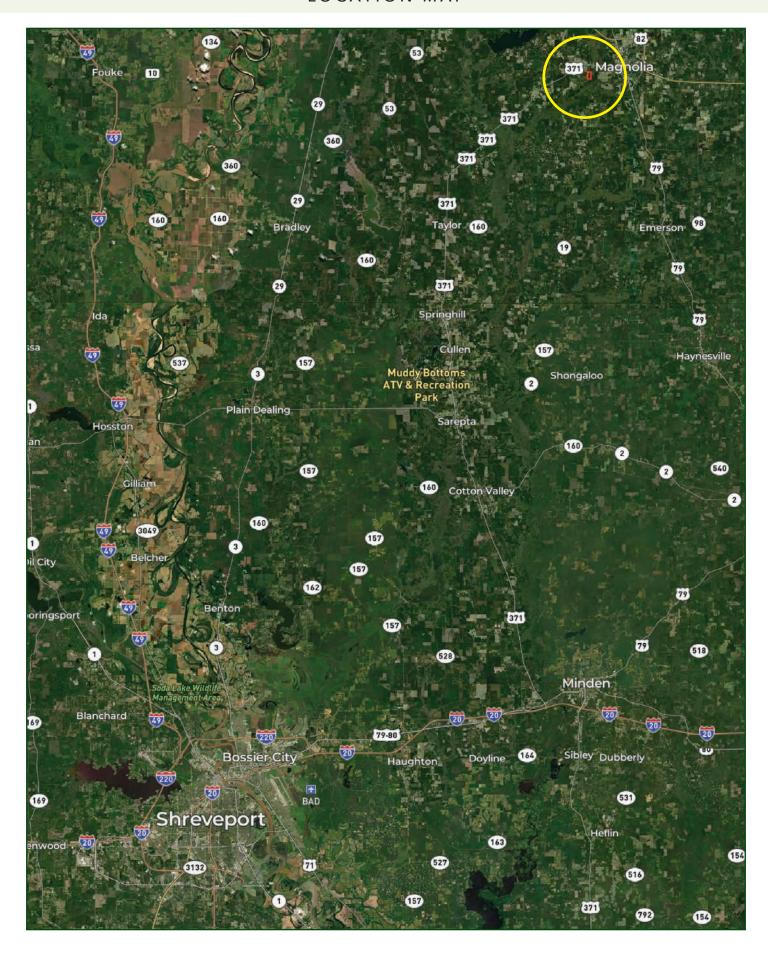
Buyer.

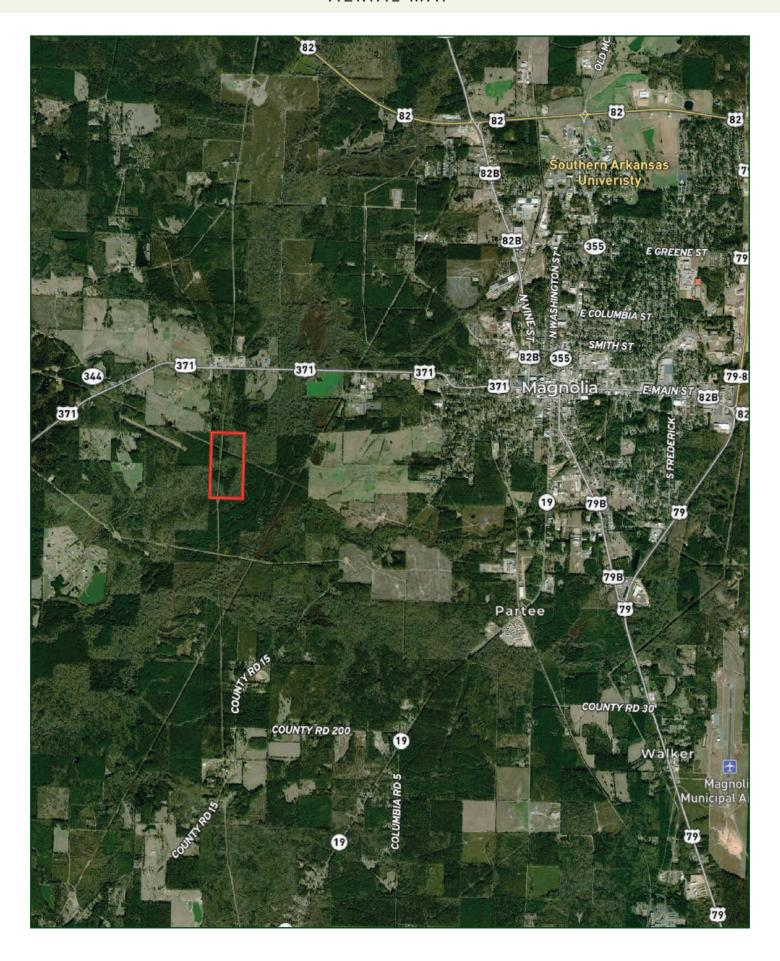
Offering Price: \$200,000.00

Questions concerning this offering or to schedule a property tour should be directed to Matt Stone or David Stone of Lile Real Estate, Inc.

Matt Stone | 870-818-0750 (m) | mstone@lilerealestate.com David Stone | 870-818-0751 (m) | dstone@lilerealestate.com

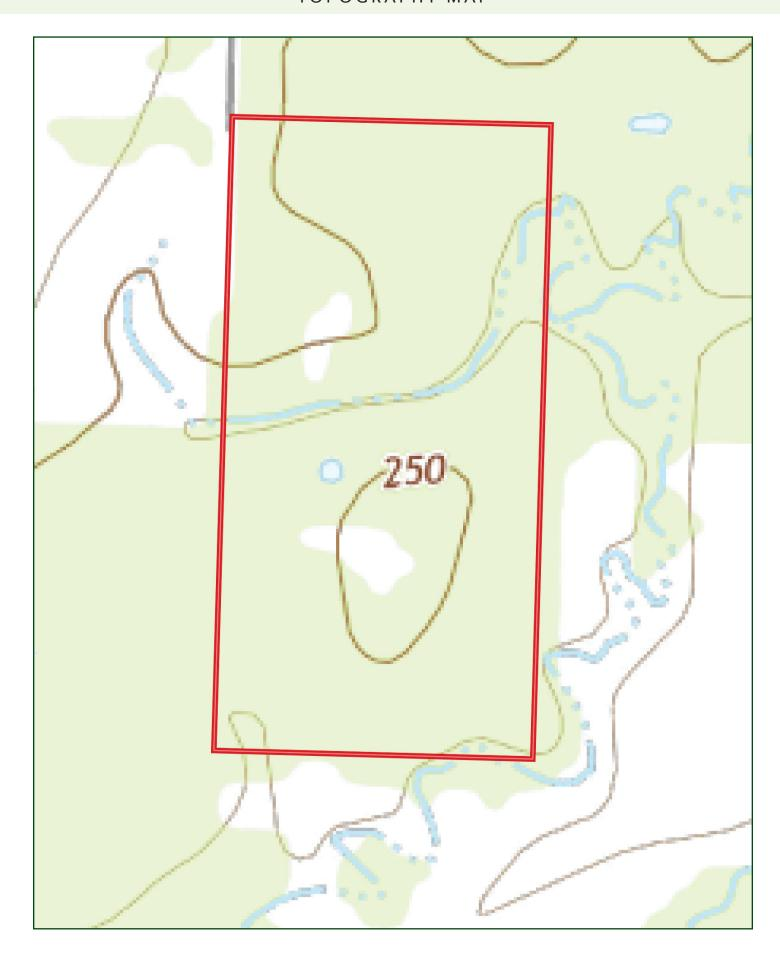






AERIAL MAP








SOIL MAP KEY


SOIL CODE SOIL DESCRIPTION ACRES % CPI NCCPI CAP 8 Bowie fine sandy loam, 1 to 3 percent slopes 33.63 42.25 0 70 2e 29.84 37.49 16 Guyton silt loam, 0 to 1 percent slopes, frequently flooded 0 48 5w 2 Amy silt loam, 0 to 1 percent slopes, frequently flooded 15.52 19.5 0 40 5w 0.77 0 74 18 Harleston very fine sandy loam, 3 to 8 percent slopes 0.61 3e **TOTALS** 79.6(* 100% 55.93 3.72

(*) Total acres may differ in the second decimal compared to the sum of each acreage soil. This is due to a round error because we only show the acres of each soil with two decimal.




(s) soil limitations within the rooting zone (w) excess of water





























401 Autumn Road | Little Rock, AR 72211 501.374.3411 (office) | 501.421.0031 (fax)

 $in fo @lile real estate.com \mid www.lile real estate.com$



AGRICULTURE | RECREATION | TIMBERLAND

Traditional Brokerage + Sealed Bids + Consulting