

OFFERED FOR SALE

# **POWER LINE 43**

A Recreational and Timberland Investment Opportunity

43± Acres • Lafayette County, Arkansas

**OFFERED BY** 



## AGRICULTURE | RECREATION | TIMBERLAND

Traditional Brokerage + Sealed Bids + Consulting



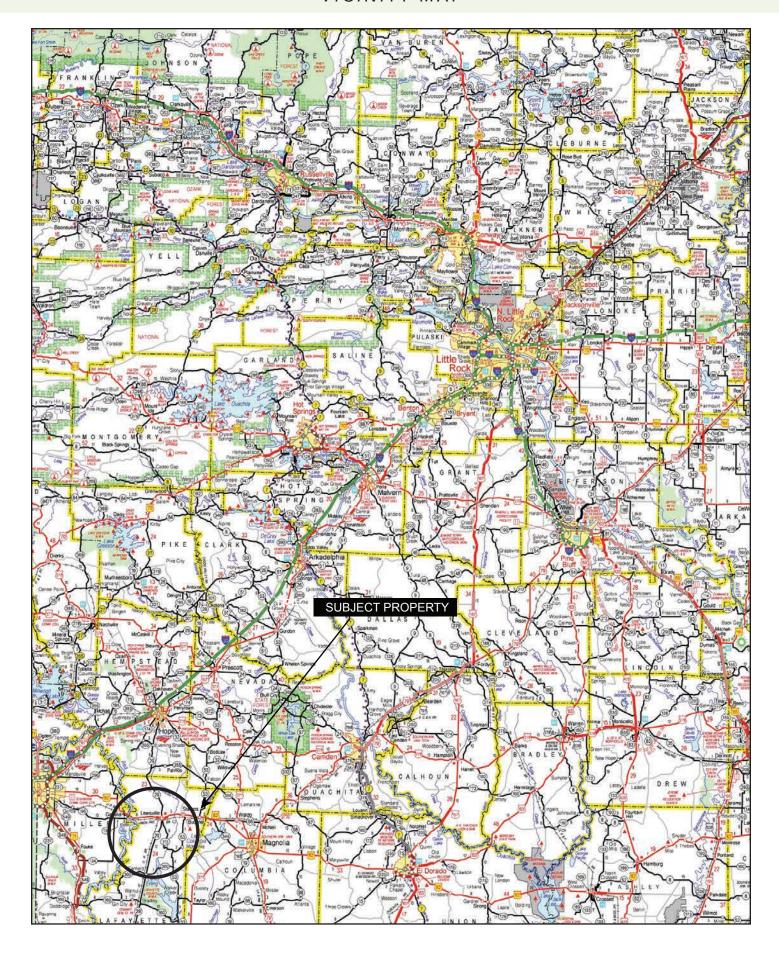
#### **DISCLOSURE STATEMENT**

Lile Real Estate, Inc. is the listing agency for the owner of the property described within this offering brochure.

A representative of Lile Real Estate, Inc. must be present to conduct a showing. The management of Lile Real Estate, Inc. respectfully requests that interested parties contact us in advance to schedule a proper showing and do not attempt to tour or trespass on the property on their own. Thank you for your cooperation.

Some images shown within this offering brochure are used for representative purposes and may not have been taken on location at the subject property.

This offering is subject to errors, omissions, change or withdrawal without notice. All information provided herein is intended as a general guideline and has been provided by sources deemed reliable, but the accuracy of which we cannot guarantee.



#### PROPERTY SUMMARY

**Description:** Power Line 43 is located in Lafayette County, Arkansas near the

community of Lewisville. The offering totals 43± acres split amongst two tracts, with the primary tract being 37.99± acres and the second tract 5.09± acres. Each tract had a rotation harvest completed on them in 2018, after which the land was bedded, sprayed, and replanted with pine seedlings. The pine plantation was replanted approximately five (5) years ago and has established a successful stand. The pines will

continue to mature and grow in the coming years.

In addition to the timberland opportunity, both tracts provide deer,

turkey, and small game hunting opportunities.

**Location:** Lewisville, Arkansas; Lafayette County; Southwestern Region of

Arkansas

Mileage Chart

| Magnolia, AR   | 25 Miles |
|----------------|----------|
| Hope, AR       | 25 Miles |
| Texarkana, AR  | 32 Miles |
| Camden, AR     | 53 Miles |
| El Dorado, AR  | 59 Miles |
| Homer, LA      | 61 Miles |
| Shreveport, LA | 66 Miles |

**Acreage:** 43.08±

**Access:** There is no deeded access to the tract.

**Recreation:** Hunting opportunities include deer, turkey, and small game.

**Real Estate Taxes:** \$54.60 (estimated)

**Mineral Rights:** All mineral rights owned by the Seller, if any, shall not transfer to the

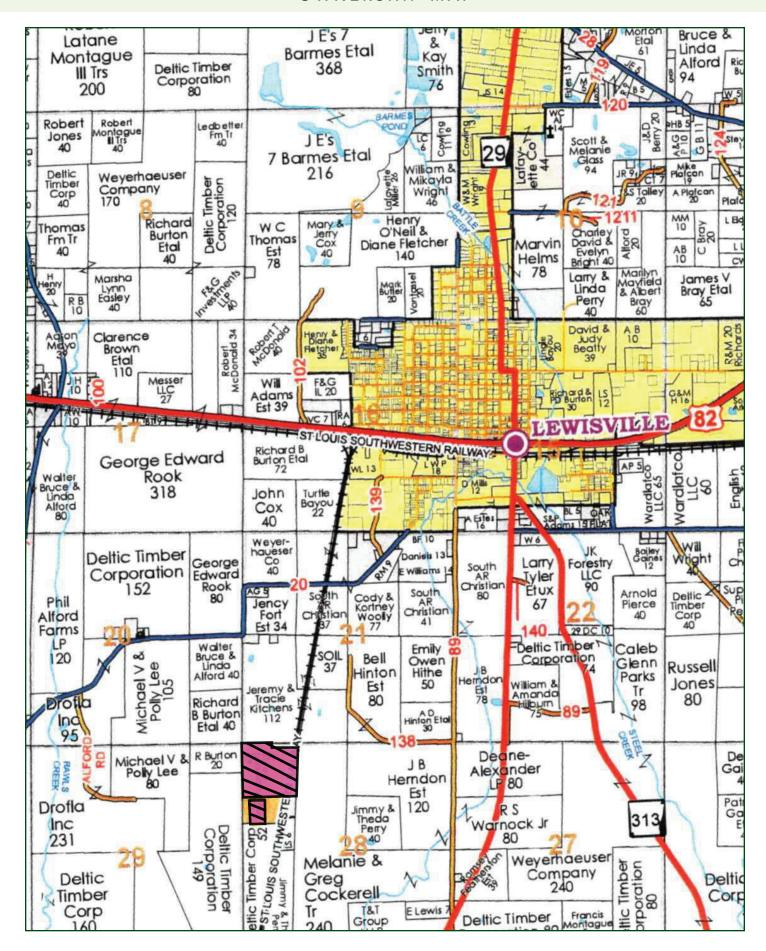
Buyer.

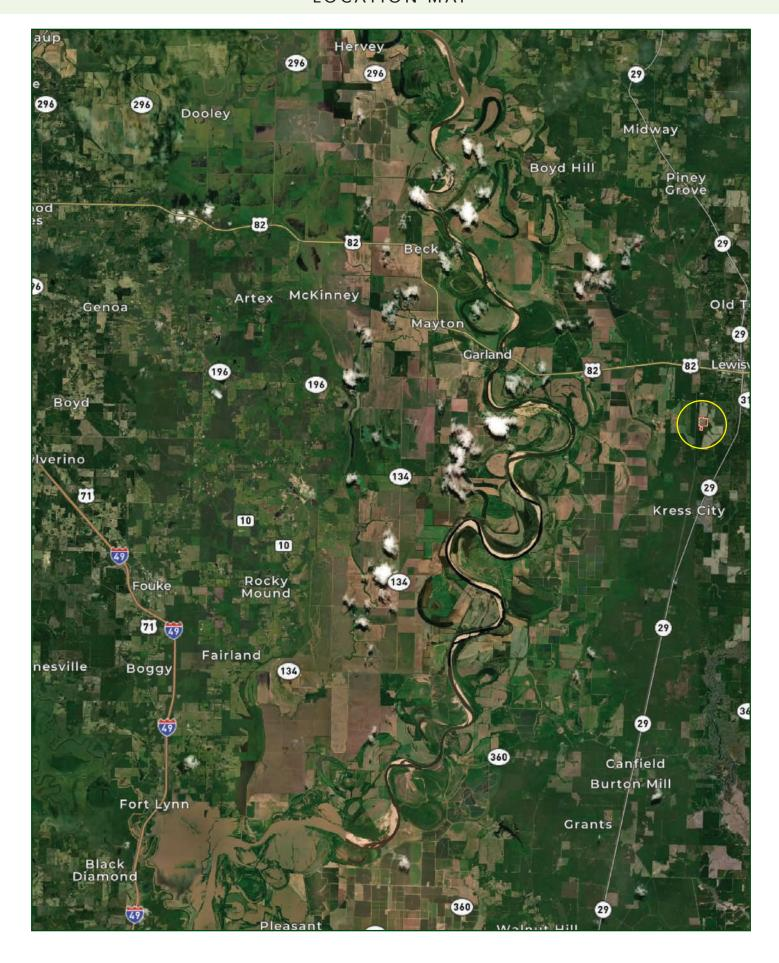
**Offering Price:** \$72,900.00

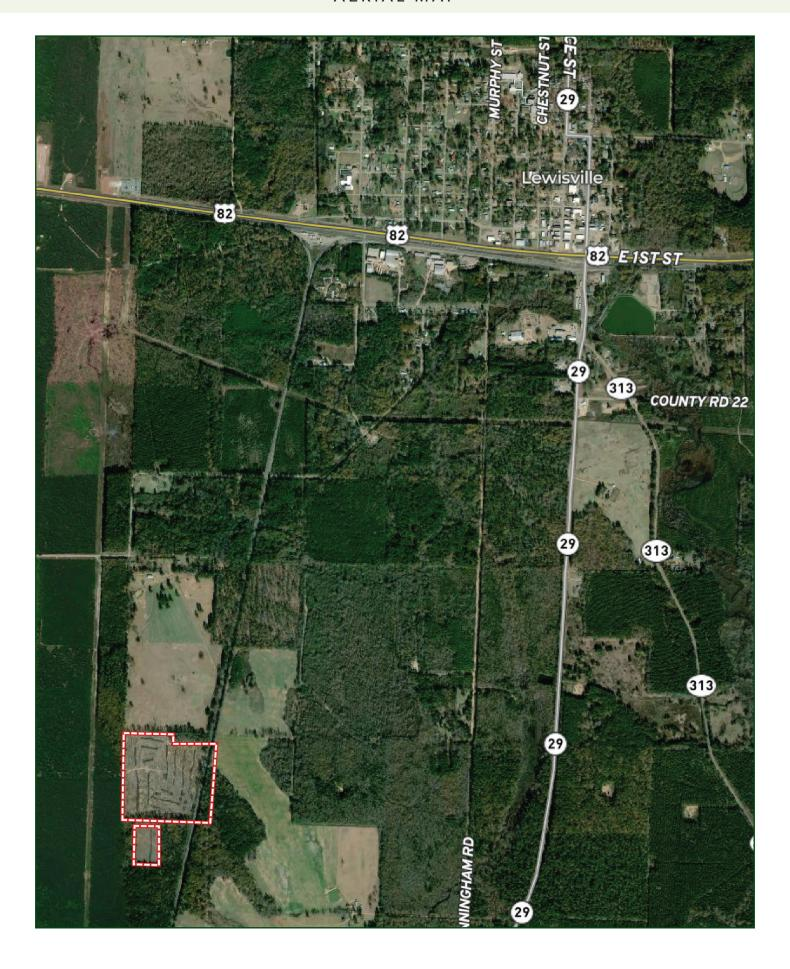
Questions concerning this offering or to schedule a property tour should be directed to Matt Stone or David Stone of Lile Real Estate, Inc.

Matt Stone 870-818-0750 (m) | mstone@lilerealestate.com

David Stone (870-818-0751 (m) | dstone@lilerealestate.com

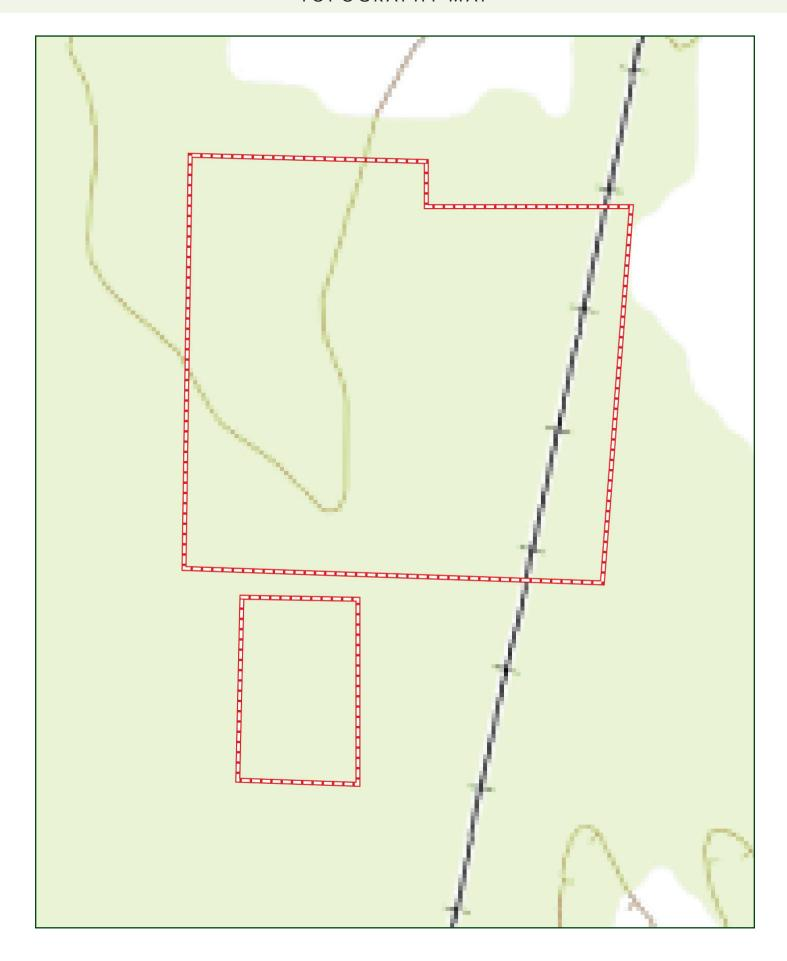






### AERIAL MAP








#### SOIL MAP KEY


| SOIL CODE | SOIL DESCRIPTION                              | ACRES        | %     | CPI | NCCPI | CAP  |
|-----------|---|--------------|-------|-----|-------|------|
| 82        | Wrightsville silt loam, 0 to 1 percent slopes | 35.75        | 80.75 | 0   | 57    | 3w   |
| 80        | Woden fine sandy loam, 1 to 3 percent slopes  | 8.52         | 19.25 | 0   | 77    | 2e   |
| TOTALS    |   | 44.27(<br>*) | 100%  | -   | 60.85 | 2.81 |

<sup>(\*)</sup> Total acres may differ in the second decimal compared to the sum of each acreage soil. This is due to a round error because we only show the acres of each soil with two decimal.















401 Autumn Road | Little Rock, AR 72211 501.374.3411 (office) | 501.421.0031 (fax)

info@lilerealestate.com | www.lilerealestate.com



### AGRICULTURE | RECREATION | TIMBERLAND

Traditional Brokerage + Sealed Bids + Consulting