

OFFERED FOR SALE

GOOSEHEAD AG

An Agricultural and Recreational Investment Opportunity

1,410± Acres • Lonoke County, Arkansas

OFFERED BY



AGRICULTURE | RECREATION | TIMBERLAND

Traditional Brokerage + Sealed Bids + Consulting



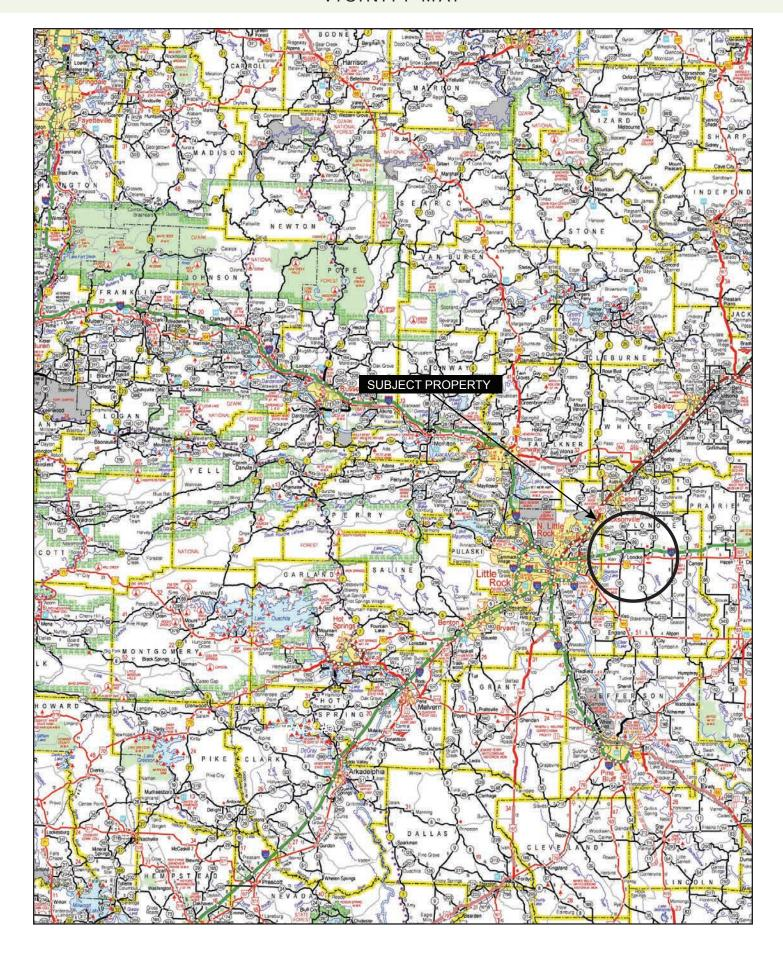
DISCLOSURE STATEMENT

Lile Real Estate, Inc. is the listing agency for the owner of the property described within this offering brochure.

A representative of Lile Real Estate, Inc. must be present to conduct a showing. The management of Lile Real Estate, Inc. respectfully requests that interested parties contact us in advance to schedule a proper showing and do not attempt to tour or trespass on the property on their own. Thank you for your cooperation.

Some images shown within this offering brochure are used for representative purposes and may not have been taken on location at the subject property.

This offering is subject to errors, omissions, change or withdrawal without notice. All information provided herein is intended as a general guideline and has been provided by sources deemed reliable, but the accuracy of which we cannot guarantee.



PROPERTY SUMMARY

Description:

Goosehead Ag is located in Lonoke County, Arkansas seven (7) miles southeast of the town of Lonoke and offers an excellent agricultural and recreational investment opportunity. The farm has good access from Bob Long Road and Henderson Road, both of which are graveled county-maintained roads. The farm is approximately 1,410± total acres in one contiguous block.

The farm has extensive irrigation systems in place and significant land leveling has been completed. The Farm Service Agency reports a total of 1,313.49± tillable acres of which all are irrigated. Of the tillable acres approximately 860.78± acres have been precision leveled with a fall, 173.71± acres have been leveled to a zero grade, 245.11± acres row water, and 33.89± acres levee water. The farm has ten (10) wells and seven (7) re-lifts that are, for the most part, connected by an extensive network of underground pipe. With over 5,000 feet of frontage along Bayou Meto, and three (3) tail water recovery pits that total approximately 25± acres, the farm has incredible surface water irrigation capabilities, allowing the producer to grow a strong amount of rice each year. The tillable acreage has historically been planted in soybean, corn, and rice. To complete this agricultural investment opportunity there is a headquarters site on Bob Long Road. The headquarters consists of a 3,500± square foot shop, of which 2,000± square feet is enclosed, and a 6,000± square foot equipment shed.

In addition to being a strong agricultural investment Goosehead Ag also provides outstanding waterfowl hunting opportunities in the fields. Part of the western portion of the farm borders Big Bayou Meto, and the eastern portion of the farm bordering the historic "Button Willow" club. The ownership has historically retained the hunting rights, but they could be leased to generate significant additional income to the landowner.

This investment grade farm is being offered for \$10,507,920.00. The final boundaries, legal description, and acreage will be determined by a new survey.

Location:

Lonoke, Arkansas; Arkansas County; Southeastern Region of Arkansas

Mileage Chart
England, AR
Little Rock, AR

Stuttgart, AR
Brinkley, AR

A 23 Miles
27 Miles
40 Miles
44 Miles

Access:

Bob Long Road and Henderson Road

PROPERTY SUMMARY

FSA Acreage: Numerous farms & tracts are being included. See spreadsheet in this

offering brochure for more details.

 Planted Acres:
 2023
 2022

 Rice
 790.75
 930

 Rice
 790.75
 930.48

 Corn
 136
 77.91

 Soybeans
 324.42
 305.10

 Idle
 62.32

Total 1,313.49 1,313.49

Irrigation: See irrigation map where the irrigation infrastructure is detailed in this

brochure.

Soils: Class II: 33%

Class III: 67%

Farm Bases: See attached Farm Service Agency (FSA) 156EZ in this brochure.

Farming Contract: There is a written 80 / 20 crop share lease in place that terminates

upon the harvest of the 2024 crop.

Real Estate Taxes: Taxes are approximately \$10.50 per acre, but range depending on the

parcel. Due to the ownership being divided it is not possible to pro-

vide a whole estimate.

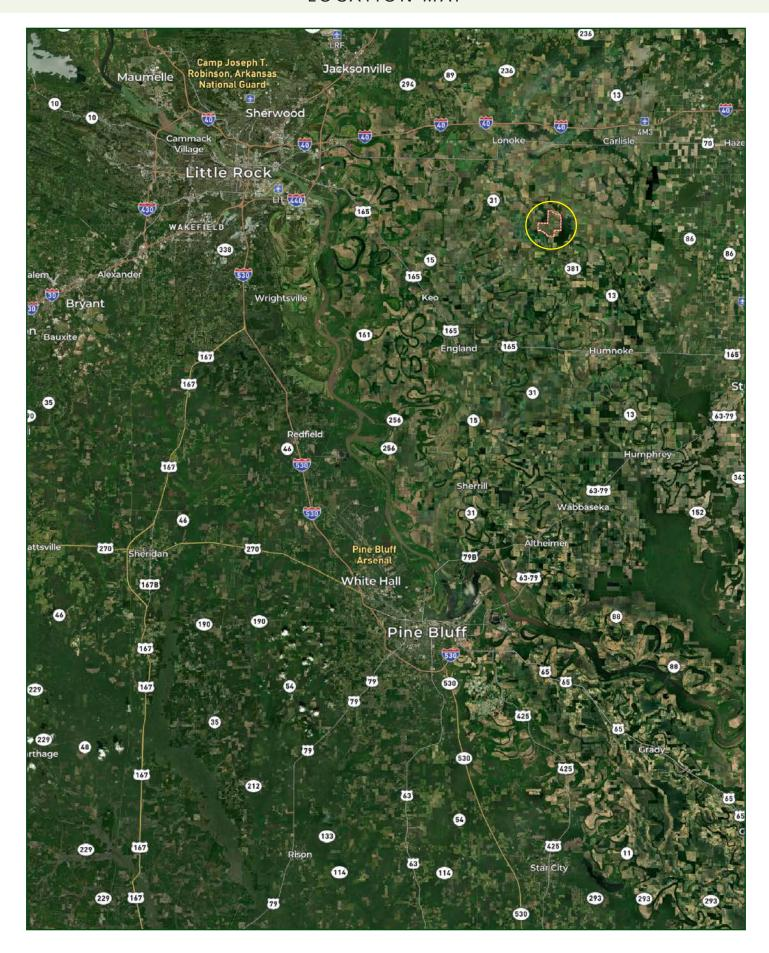
Mineral Rights: All mineral rights owned by the Seller, if any, shall transfer to the Buyer.

Offering Price: \$10,507,920.00

To learn more about Goosehead Ag or to schedule a property tour, contact Gar Lile or Gardner Lile of Lile Real Estate, Inc.

Gar Lile 501-920-7015 (m) | glile@lilerealestate.com

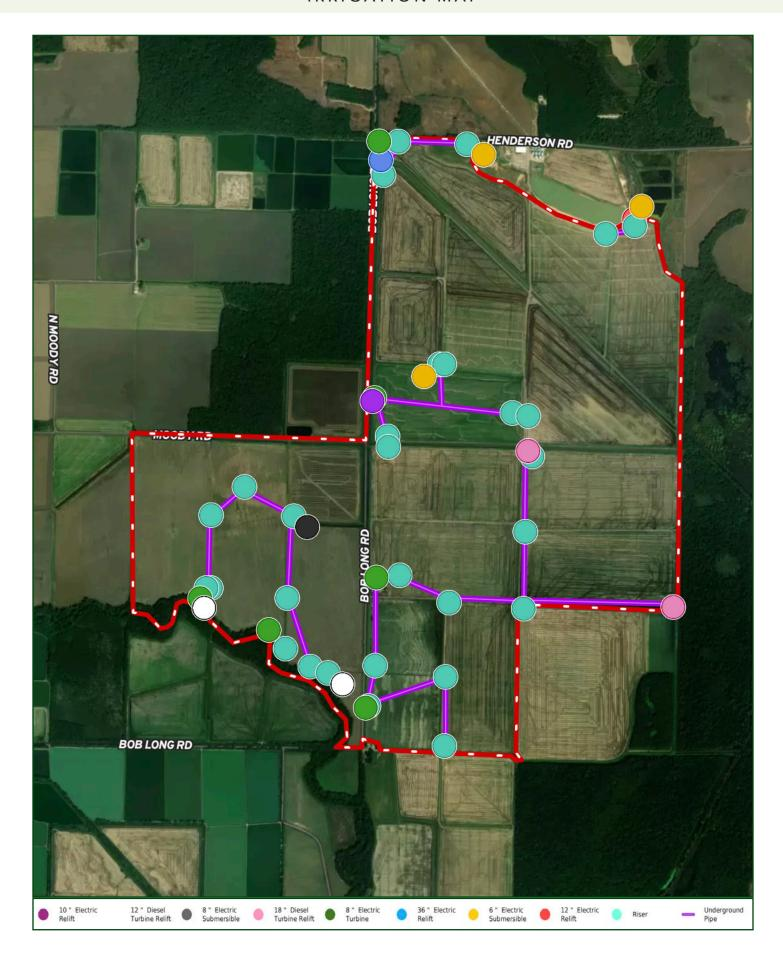
Gardner Lile 501-658-9275 (m) | gardner@lilerealestate.com



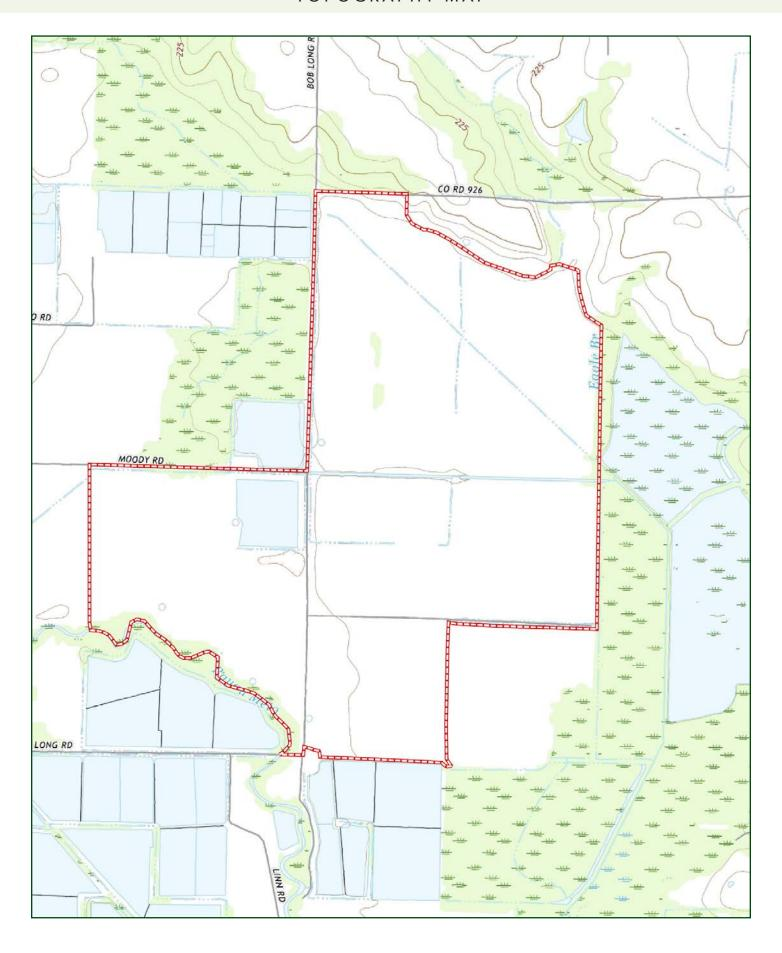
AERIAL MAP

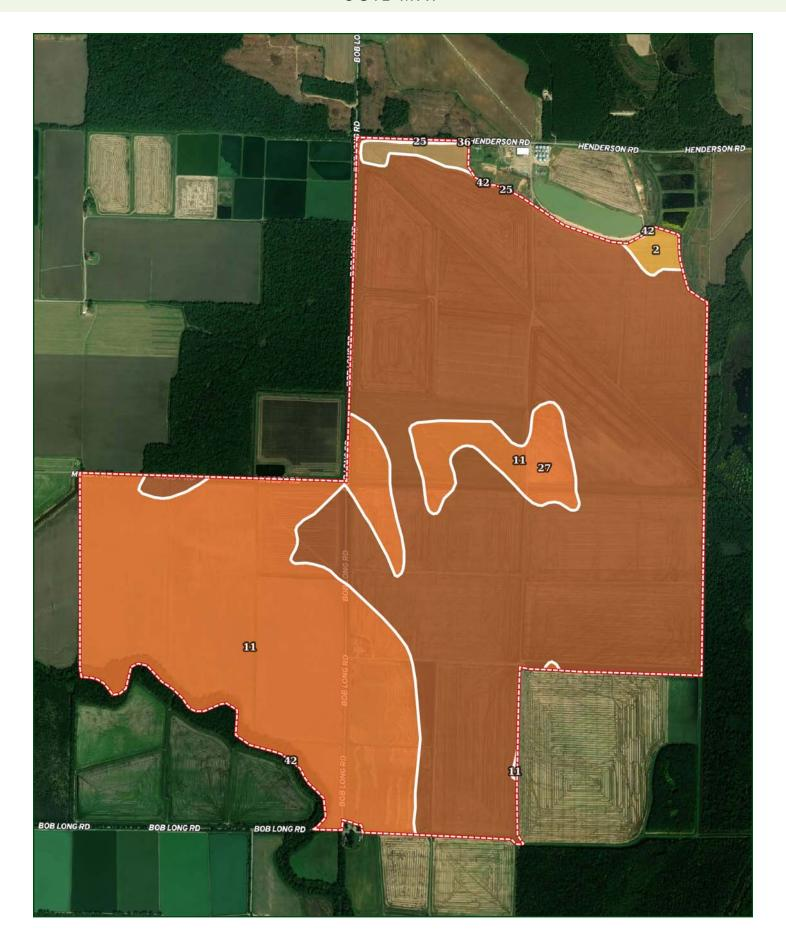


IRRIGATION MAP



TOPOGRAPHY MAP





SOIL MAP KEY

SOIL CODE	SOIL DESCRIPTION	ACRES	%	CPI	NCCPI	CAP
27	Perry silty clay, 0 to 1 percent slopes	900.8	63.67	0	48	3w
11	Hebert silt loam, 0 to 1 percent slopes	491.4 5	34.73	0	86	2w
42	Water	11.56	0.82	0	-	8
2	Calhoun silt loam, 0 to 1 percent slopes	9.69	0.68	0	62	3w
25	Muskogee silt loam, 3 to 8 percent slopes	1.32	0.09	0	70	Зе
36	Stuttgart silt loam, 1 to 3 percent slopes	0.08	0.01	0	66	2e
TOTALS		1414. 99(*)	100%	1.	60.92	2.69

(*) Total acres may differ in the second decimal compared to the sum of each acreage soil. This is due to a round error because we only show the acres of each soil with two decimal.



Grazing Cultivation

- (c) climatic limitations (e) susceptibility to erosion
- (s) soil limitations within the rooting zone (w) excess of water

ARKANSAS LONOKE

United States Department of Agriculture Farm Service Agency

Abbreviated 156 Farm Record

Form: FSA-156EZ

See Page 2 for non-discriminatory Statements.

FARM: 806

Prepared: 12/28/23 8:33 AM CST

Crop Year: 2024

: PETTUS FARMING GROUP **Operator Name**

CRP Contract Number(s) : None Recon ID : None Transferred From : None ARCPLC G/I/F Eligibility : Eligible

Farm Land Data										
Farmland	Cropland	DCP Cropland	WBP	EWP	WRP	GRP	Sugarcane	Farm Status	Number Of Tracts	
756.11	503.88	503.88	0.00	0.00	0.00	0.00	0.0	Active	1	
State Conservation	Other Conservation	Effective DCP	Effective DCP Cropland		Cropped	CRP	MPL	DCP Ag.Rel. Activity	SOD	
0.00	0.00	503.88		0.00		0.00	0.00	0.00	0.00	

Crop Election Choice					
ARC Individual	ARC County	Price Loss Coverage			
None	SOYBN	CORN, RICE-LGR			

DCP Crop Data									
Crop Name	Base Acres	CCC-505 CRP Reduction Acres	PLC Yield	HIP					
Corn	7.27	0.00	119						
Soybeans	104.63	0.00	25	100					
Rice-Long Grain	298.90	0.00	4977						

TOTAL 410.80 0.00

NOTES

: 2505 **Tract Number**

Description : J14/J15

: ARKANSAS/LONOKE FSA Physical Location : ARKANSAS/LONOKE ANSI Physical Location

BIA Unit Range Number

HEL Status : NHEL: No agricultural commodity planted on undetermined fields

: Wetland determinations not complete Wetland Status

WL Violations

: GOOSEHEAD FARM LLC Owners

Tract Land Data									
Farm Land	Cropland	DCP Cropland	WBP	EWP	WRP	GRP	Sugarcane		
756.11	503.88	503.88	0.00	0.00	0.00	0.00	0.0		

ARKANSAS LONOKE

USDA United States Department of Agriculture Farm Service Agency

FARM: 806

Prepared: 12/28/23 8:33 AM CST Crop Year: 2024

Form: FSA-156EZ

Abbreviated 156 Farm Record

Tract 2505 Continued ...

State Conservation	Other Conservation	Effective DCP Cropland	Double Cropped	CRP	MPL	DCP Ag. Rel Activity	SOD
0.00	0.00	503.88	0.00	0.00	0.00	0.00	0.00

DCP Crop Data								
Crop Name	Base Acres	CCC-505 CRP Reduction Acres	PLC Yield					
Corn	7.27	0.00	119					
Soybeans	104.63	0.00	25					
Rice-Long Grain	298.90	0.00	4977					

TOTAL 410.80 0.00

NOTES

In accordance with Federal civil rights law and U.S. Department of Agriculture (USDA) civil rights regulations and policies, the USDA, its Agencies, offices, and employees, and institutions participating in or administering USDA programs are prohibited from discriminating based on race, color, national origin, religion, sex, gender identity (including gender expression), sexual orientation, disability, age, marital status, family/parental status, income derived from a public assistance program, political beliefs, or reprisal or retailation for prior civil rights activity, in any program or activity conducted or funded by USDA (not all bases apply to all programs). Remedies and complaint filling deadlines vary by program or incident.

Persons with disabilities who require alternative means of communication for program information (e.g., Braille, large print, audiotape, American Sign Language, etc.) should contact the responsible Agency or USDA's TARGET Center at (202) 720-2600 (voice and TTY) or contact USDA through the Federal Relay Service at (800) 877-8339. Additionally, program information may be made available in languages other than English.

To file a program discrimination complaint, complete the USDA Program Discrimination Complaint Form, AD-3027, found online at http://www.ascr.usda.gov/complaint filing_cust.html and at any USDA office or write a letter addressed to USDA and provide in the letter all of the information requested in the form. To request a copy of the complaint form, call (866) 632-9992. Submit your completed form or letter to USDA by: (1) mail: U.S. Department of Agriculture Office of the Assistant Secretary for Civil Rights 1400 Independence Avenue, SW Washington, D.C. 20250-9410; (2) fax: (202) 690-7442; or (3) e-mail: program.inlake@usda.gov. USDA is an equal opportunity provider, employer, and lender.

ARKANSAS LONOKE

USDA United States Department of Agriculture Farm Service Agency

Abbreviated 156 Farm Record

Form: FSA-156EZ

See Page 3 for non-discriminatory Statements.

FARM: 4068

Prepared: 12/28/23 8:34 AM CST

Crop Year: 2024

Operator Name : PETTUS FARMING GROUP

CRP Contract Number(s) : None Recon ID : None Transferred From : None ARCPLC G/I/F Eligibility : Eligible

Farm Land Data										
Farmland	Cropland	DCP Cropland	WBP	EWP	WRP	GRP	Sugarcane	Farm Status	Number Of Tracts	
403.79	365.50	365.50	0.00	0.00	0.00	0.00	0.0	Active	2	
State Conservation	Other Conservation	Effective DCP	Effective DCP Cropland		Cropped	CRP	MPL	DCP Ag.Rel. Activity	SOD	
0.00	0.00	365.50	í	6.20		0.00	0.00	0.00	0.00	

	Crop Election Choice							
ARC Individual	ARC County	Price Loss Coverage						
None	None	RICE-LGR, RICE-MGR						

DCP Crop Data									
Crop Name	Base Acres	CCC-505 CRP Reduction Acres	PLC Yield	HIP					
Rice-Long Grain	200.10	0.00	5179						
Rice-Medium Grain	13.90	0.00	5179						

TOTAL 214.00 0.00

NOTES

Tract Number : 4024

Description : J14

: ARKANSAS/LONOKE FSA Physical Location ANSI Physical Location : ARKANSAS/LONOKE

BIA Unit Range Number

: HEL determinations not completed for all fields on the tract **HEL Status**

Wetland Status : Wetland determinations not complete

WL Violations : None

: GOOSEHEAD FARM LLC Owners

Tract Land Data									
Farm Land	Cropland	DCP Cropland	WBP	EWP	WRP	GRP	Sugarcane		
322.87	284.58	284.58	0.00	0.00	0.00	0.00	0.0		

ARKANSAS LONOKE

Form: FSA-156EZ

USDA United Sta

United States Department of Agriculture Farm Service Agency

FARM: 4068

Prepared: 12/28/23 8:34 AM CST

Crop Year: 2024

Abbreviated 156 Farm Record

Tract 4024 Continued ...

State Conservation	Other Conservation	Effective DCP Cropland	Double Cropped	CRP	MPL	DCP Ag. Rel Activity	SOD
0.00	0.00	284.58	4.90	0.00	0.00	0.00	0.00

DCP Crop Data						
Crop Name	Base Acres	CCC-505 CRP Reduction Acres	PLC Yield			
Rice-Long Grain	128.40	0.00	5179			
Rice-Medium Grain	7.10	0.00	5179			

TOTAL 135.50 0.00

NOTES

Tract Number : 4025

Description : J14

FSA Physical Location : ARKANSAS/LONOKE

ANSI Physical Location : ARKANSAS/LONOKE

BIA Unit Range Number :

HEL Status : HEL determinations not completed for all fields on the tract

Wetland Status : Wetland determinations not complete

WL Violations : None

Owners : GOOSEHEAD FARM LLC

Other Producers : None Recon ID : None

Tract Land Data					Data			
Farm Land	Cropland	DCP Cropland	WBP	EWP	WRP	GRP	Sugarcane	
80.92	80.92	80.92	0.00	0.00	0.00	0.00	0.0	
State Conservation	Other Conservation	Effective DCP Cropland	Double Cropped	CRP	MPL	DCP Ag. Rel Activity	SOD	
0.00	0.00	80.92	1.30	0.00	0.00	0.00	0.00	

	DCP Crop Data					
Crop Name	Base Acres	CCC-505 CRP Reduction Acres	PLC Yield			
Rice-Long Grain	71.70	0.00	5179			
Rice-Medium Grain	6.80	0.00	5179			

TOTAL 78.50 0.00

ı	1C	Ш	E	S
---	----	---	---	---

ARKANSAS LONOKE

USDA

United States Department of Agriculture Farm Service Agency FARM: 4068 Prepared: 12/28/23 8:34 AM CST

Crop Year: 2024

Form: FSA-156EZ

Abbreviated 156 Farm Record

In accordance with Federal civil rights law and U.S. Department of Agriculture (USDA) civil rights regulations and policies, the USDA, its Agencies, offices, and employees, and institutions participating in or administering USDA programs are prohibited from discriminating based on race, color, national origin, religion, sex, gender identity (including gender expression), sexual orientation, disability, age, marital status, family/parental status, income derived from a public assistance program, political beliefs, or reprisal or retailation for prior civil rights activity, in any program or activity conducted or funded by USDA (not all bases apply to all programs). Remedies and complaint filing deadlines vary by program or incident.

Persons with disabilities who require alternative means of communication for program Information (e.g., Braille, large print, audiotape, American Sign Language, etc.) should contact the responsible Agency or USDA's TARGET Center at (202) 720-2600 (voice and TTY) or contact USDA through the Federal Relay Service at (800) 877-8339. Additionally, program information may be made available in languages other than English.

To file a program discrimination complaint, complete the USDA Program Discrimination Complaint Form, AD-3027, found online at http://www.ascr.usda.gov/ioomplaint_filing_cust.html and at any USDA office or write a letter addressed to USDA and provide in the letter all of the information requested in the form. To request a copy of the complaint form, call (866) 632-9992. Submit your completed form or letter to USDA by: (1) mail: U.S. Department of Agriculture Office of the Assistant Secretary for Civil Rights 1400 Independence Avenue, SW Washington, D.C. 20250-9410; (2) fax: (202) 690-7442; or (3) e-mail: program_intake@usda.gov. USDA is an equal opportunity provider, employer, and lender.

ARKANSAS LONOKE

USDA United States Department of Agriculture Farm Service Agency

FARM: 4896

Prepared: 12/28/23 8:35 AM CST

Crop Year: 2024

Form: FSA-156EZ

See Page 3 for non-discriminatory Statements.

Abbreviated 156 Farm Record

: PETTUS FARMING GROUP **Operator Name**

CRP Contract Number(s) : None

Recon ID : 05-085-2012-107

Transferred From : None ARCPLC G/I/F Eligibility : Eligible

	Farm Land Data								
Farmland	Cropland	DCP Cropland	WBP	EWP	WRP	GRP	Sugarcane	Farm Status	Number Of Tracts
757.25	703.60	703.60	0.00	0.00	0.00	0.00	0.0	Active	2
State Conservation	Other Conservation	Effective DCP	Cropland	Double	Cropped	CRP	MPL	DCP Ag.Rel. Activity	SOD
0.00	0.00	703.60		54	.50	0.00	0.00	0.00	0.00

	Crop Election Choice	
ARC Individual	ARC County	Price Loss Coverage
None	SOYBN	WHEAT, CORN, SUP, RICE-LGR

	DCP Crop Data					
Crop Name	Base Acres	CCC-505 CRP Reduction Acres	PLC Yield	HIP		
Wheat	18.46	0.00	37			
Corn	119.25	0.00	122			
Soybeans	185.46	0.00	27	100		
Seed Cotton	103.36	0.00	0			
Unassigned Generic Base	25.84	0.00	0			
Rice-Long Grain	264.83	0.00	5116			

TOTAL 717.20 0.00

NOTES

Tract Number : 3788

: G13 Description

FSA Physical Location : ARKANSAS/LONOKE : ARKANSAS/LONOKE ANSI Physical Location

BIA Unit Range Number

HEL Status : NHEL: No agricultural commodity planted on undetermined fields

Wetland Status : Wetland determinations not complete

WL Violations : None

: CHRISTOPHER W ROBERTSON JR Owners

ARKANSAS

Form: FSA-156EZ

LONOKE

USDA United States Department of Agriculture Farm Service Agency

FARM: 4896

Prepared: 12/28/23 8:35 AM CST

Crop Year: 2024

Abbreviated 156 Farm Record

Tract 3788 Continued ...

Farm Land	Cropland	DCP Cropland	WBP	EWP	WRP	GRP	Sugarcane
416.80	393.49	393.49	0.00	0.00	0.00	0.00	0.0
State Conservation	Other Conservation	Effective DCP Cropland	Double Cropped	CRP	MPL	DCP Ag. Rel Activity	SOD
0.00	0.00	393.49	49.40	0.00	0.00	0.00	0.00

Tract Land Data

	DCP Crop Data						
Crop Name	Base Acres	CCC-505 CRP Reduction Acres	PLC Yield				
Wheat	9.21	0.00	37				
Corn	59.48	0.00	122				
Soybeans	92.51	0.00	27				
Seed Cotton	103.36	0.00	0				
Unassigned Generic Base	25.84	0.00	0				
Rice-Long Grain	132.10	0.00	5116				

TOTAL 422.50 0.00

NOTES

Tract Number : 4023

Description : J14

: ARKANSAS/LONOKE FSA Physical Location : ARKANSAS/LONOKE **ANSI Physical Location**

BIA Unit Range Number :

HEL Status : NHEL: No agricultural commodity planted on undetermined fields

: Wetland determinations not complete Wetland Status

: None **WL Violations**

: CHRISTOPHER W ROBERTSON JR Owners

	Tract Land Data						
Farm Land	Cropland	DCP Cropland	WBP	EWP	WRP	GRP	Sugarcane
340.45	310.11	310.11	0.00	0.00	0.00	0.00	0.0
State Conservation	Other Conservation	Effective DCP Cropland	Double Cropped	CRP	MPL	DCP Ag. Rel Activity	SOD
0.00	0.00	310.11	5.10	0.00	0.00	0.00	0.00

ARKANSAS LONOKE

Form: FSA-156EZ

USDA

United States Department of Agriculture Farm Service Agency FARM: 4896

Prepared: 12/28/23 8:35 AM CST

Crop Year: 2024

Abbreviated 156 Farm Record

DCP Crop Data

Tract 4023 Continued ...

Crop Name	Base Acres	CCC-505 CRP Reduction Acres	PLC Yield
Wheat	9.25	0.00	37
Corn	59.77	0.00	122
Soybeans	92.95	0.00	27
Rice-Long Grain	132.73	0.00	5116

TOTAL 294.70 0.00

NOTES

In accordance with Federal civil rights law and U.S. Department of Agriculture (USDA) civil rights regulations and policies, the USDA, its Agencies, offices, and employees, and institutions participating in or administering USDA programs are prohibited from discriminating based on race, color, national origin, religion, sex, gender identity (including gender expression), sexual orientation, disability, age, marital status, formed everted from a public assistance program, political beliefs, or reprisal or retaliation for prior civil rights activity, in any program or activity conducted or funded by USDA (not all bases apply to all programs). Remedies and complaint filing deadlines vary by program or incident.

Persons with disabilities who require alternative means of communication for program information (e.g., Braille, large print, audiotape, American Sign Language, etc.) should contact the responsible Agency or USDA's TARGET Center at (202) 720-2600 (voice and TTY) or contact USDA through the Federal Relay Service at (800) 877-8339. Additionally, program information may be made available in languages other than English.

To file a program discrimination complaint, complete the USDA Program Discrimination Complaint Form, AD-3027, found online at http://www.ascr.usda.gov/complaint-filing_cust.html and at any USDA office or write a letter addressed to USDA and provide in the letter all of the information requested in the form. To request a copy of the complaint form, call (866) 632-9992. Submit your completed form or letter to USDA by: (1) mail: U.S. Department of Agriculture Office of the Assistant Secretary for Civil Rights 1400 Independence Avenue, SW Washington, D.C. 20250-9410; (2) fax: (202) 690-7442; or (3) e-mail: program.intake@usda.gov. USDA is an equal opportunity provider, employer, and lender.

ARKANSAS LONOKE

USDA United States Department of Agriculture Farm Service Agency

Prepared: 12/28/23 8:35 AM CST

Crop Year: 2024

FARM: 5157

Form: FSA-156EZ

See Page 5 for non-discriminatory Statements.

Abbreviated 156 Farm Record

: PETTUS FARMING GROUP **Operator Name**

CRP Contract Number(s) : None

: 05-085-2016-48 Recon ID

Transferred From : None ARCPLC G/I/F Eligibility : Eligible

	Farm Land Data									
Farmland	Cropland	DCP Cropland	WBP	EWP	WRP	GRP	Sugarcane	Farm Status	Number Of Tracts	
397.77	357.96	357.96	0.00	0.00	0.00	0.00	0.0	Active	5	
State Conservation	Other Conservation	Effective DCP	Cropland	Double	Cropped	CRP	MPL	DCP Ag.Rel. Activity	SOD	
0.00	0.00	357.96	6	52	.11	0.00	0.00	0.00	0.00	

	Crop Election Choice						
ARC Individual	ARC County	Price Loss Coverage					
None	SOYBN	CORN, RICE-LGR					

DCP Crop Data								
Crop Name	Base Acres	CCC-505 CRP Reduction Acres	PLC Yield	HIP				
Corn	9.04	0.00	55					
Soybeans	141.27	0.00	30	100				
Rice-Long Grain	238.09	0.00	6494					

TOTAL 388.40 0.00

NOTES

Tract Number : 2867

: 1-14 Description

: ARKANSAS/LONOKE FSA Physical Location ANSI Physical Location : ARKANSAS/LONOKE

BIA Unit Range Number

HEL Status : NHEL: No agricultural commodity planted on undetermined fields

Wetland Status : Wetland determinations not complete

WL Violations : None

: E & G FARMS LLC Owners

	Tract Land Data									
Farm Land	Cropland	DCP Cropland	WBP	EWP	WRP	GRP	Sugarcane			
44.11	38.15	38.15	0.00	0.00	0.00	0.00	0.0			

ARKANSAS LONOKE

Form: FSA-156EZ

USDA United States Department of Agriculture Farm Service Agency

FARM: 5157 Prepared: 12/28/23 8:35 AM CST

Crop Year: 2024

Abbreviated 156 Farm Record

Tract 2867 Continued ...

State Conservation	Other Conservation	Effective DCP Cropland	Double Cropped	CRP	MPL	DCP Ag. Rel Activity	SOD
0.00	0.00	38.15	0.00	0.00	0.00	0.00	0.00

DCP Crop Data								
Crop Name Base Acres CCC-505 CRP Reduction Acres PLC Y								
Corn	0.84	0.00	55					
Soybeans	13.14	0.00	30					
Rice-Long Grain	22.15	0.00	6494					

TOTAL 36.13 0.00

NOTES

Tract Number : 2959

Description : 1-14

FSA Physical Location : ARKANSAS/LONOKE ANSI Physical Location : ARKANSAS/LONOKE

BIA Unit Range Number

HEL Status : NHEL: No agricultural commodity planted on undetermined fields

: Wetland determinations not complete **Wetland Status**

WL Violations : None

: E&GFARMSLLC Owners

Other Producers : None Recon ID : None

Tract Land Data								
Farm Land	Cropland	DCP Cropland	WBP	EWP	WRP	GRP	Sugarcane	
36.16	33.89	33.89	0.00	0.00	0.00	0.00	0.0	
State Conservation	Other Conservation	Effective DCP Cropland	Double Cropped	CRP	MPL	DCP Ag. Rel Activity	SOD	
0.00	0.00	33.89	5.60	0.00	0.00	0.00	0.00	

DCP Crop Data								
Crop Name	Base Acres	CCC-505 CRP Reduction Acres	PLC Yield					
Corn	0.87	0.00	55					
Soybeans	13.60	0.00	30					
Rice-Long Grain	22.92	0.00	6494					

TOTAL 37.39 0.00

NOTES

ARKANSAS LONOKE

Form: FSA-156EZ

USDA

United States Department of Agriculture Farm Service Agency

FARM: 5157 Prepared: 12/28/23 8:35 AM CST

Crop Year: 2024

Abbreviated 156 Farm Record

Tract Number : 2960

Description : 1-14

: ARKANSAS/LONOKE FSA Physical Location : ARKANSAS/LONOKE ANSI Physical Location

BIA Unit Range Number :

HEL Status : NHEL: No agricultural commodity planted on undetermined fields

Wetland Status : Wetland determinations not complete

WL Violations : None

Owners : E & G FARMS LLC

: None Other Producers Recon ID : None

Tract Land Data								
Farm Land	Cropland	DCP Cropland	WBP	EWP	WRP	GRP	Sugarcane	
84.61	78.56	78.56	0.00	0.00	0.00	0.00	0.0	
State Conservation	Other Conservation	Effective DCP Cropland	Double Cropped	CRP	MPL	DCP Ag. Rel Activity	SOD	
0.00	0.00	78.56	12.80	0.00	0.00	0.00	0.00	

DCP Crop Data								
Crop Name	Base Acres	CCC-505 CRP Reduction Acres	PLC Yield					
Corn	2.01	0.00	55					
Soybeans	31.47	0.00	30					
Rice-Long Grain	53.06	0.00	6494					

TOTAL 86.54 0.00

NOTES

Tract Number : 3551

Description : I-14

FSA Physical Location : ARKANSAS/LONOKE : ARKANSAS/LONOKE ANSI Physical Location

BIA Unit Range Number :

HEL Status : NHEL: No agricultural commodity planted on undetermined fields

Wetland Status : Wetland determinations not complete

WL Violations : None

Owners : E & G FARMS LLC

ARKANSAS LONOKE

Form: FSA-156EZ

USDA United States Department of Agriculture Farm Service Agency

FARM: 5157

Prepared: 12/28/23 8:35 AM CST

Crop Year: 2024

Abbreviated 156 Farm Record

Tract 3551 Continued ...

Farm Land	Cropland	DCP Cropland	WBP	EWP	WRP	GRP	Sugarcane
191.71	167.20	167.20	0.00	0.00	0.00	0.00	0.0
State Conservation	Other Conservation	Effective DCP Cropland	Double Cropped	CRP	MPL	DCP Ag. Rel Activity	SOD
0.00	0.00	167.20	27.00	0.00	0.00	0.00	0.00

Tract Land Data

DCP Crop Data								
Crop Name	Base Acres	CCC-505 CRP Reduction Acres	PLC Yield					
Corn	4.26	0.00	55					
Soybeans	71.14	0.00	30					
Rice-Long Grain	112.78	0.00	6494					

TOTAL 188.18 0.00

NOTES

Tract Number : 4715

Description

FSA Physical Location : ARKANSAS/LONOKE : ARKANSAS/LONOKE **ANSI Physical Location**

BIA Unit Range Number

HEL Status : HEL determinations not completed for all fields on the tract

Wetland Status : Wetland determinations not complete

WL Violations : None

Owners : E & G FARMS LLC

Other Producers : None

: 05-085-2016-33 Recon ID

Tract Land Data WRP GRP Farm Land **DCP Cropland** WBP EWP Sugarcane Cropland 41.18 40.16 40.16 0.00 0.00 0.00 0.00 0.0 Other Conservation State Effective DCP Cropland **Double Cropped** CRP MPL DCP Ag. Rel Activity SOD Conservation 0.00 0.00 40.16 6.71 0.00 0.00 0.00 0.00

DCP Crop Data				
Crop Name	Base Acres	CCC-505 CRP Reduction Acres	PLC Yield	
Corn	1.06	0.00	55	
Soybeans	11.92	0.00	30	

ARKANSAS LONOKE

USDA United States Department of Agriculture Farm Service Agency

FARM: 5157 Prepared: 12/28/23 8:35 AM CST

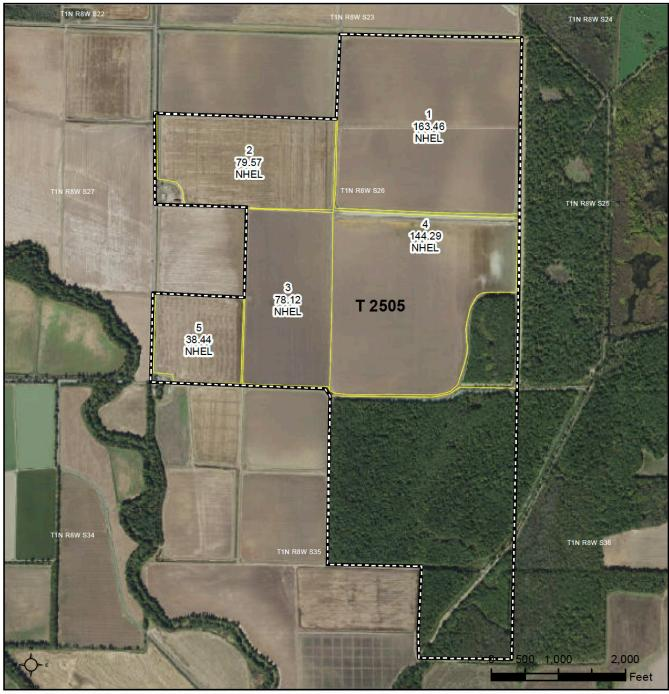
Form: FSA-156EZ

Abbreviated 156 Farm Record

Crop Year: 2024

Rice-Long Grain	27.18	0.00	6494
OTAL	40.16	0.00	
	NOTES		
ministering USDA programs are prohibited from	S. Department of Agriculture (USDA) civil rights regulations discriminating based on race, color, national origin, religion, s, c assistance program, political beliefs, or reprisal or retaliation g deadlines vary by program or incident.	sex, gender identity (including gender expression), s	exual orientation, disability, age, marital st
rsons with disabilities who require alternative mea	ans of communication for program information (e.g., Braille, larg or contact USDA through the Federal Relay Service at (800) 8	ge print, audiotape, American Sign Language, etc.) si 77-8339. Additionally, program information may be m	nould contact the responsible Agency or US ade available in languages other than Engli
file a program discrimination complaint, complete	e the USDA Program Discrimination Complaint Form, AD-3027 or all of the information requested in the form. To request a co	, found online at http://www.ascr.usda.gov/complaint	filing_cust.html and at any USDA office or
eller addressed to USDA and provide in the lette il: U.S. Department of Agriculture Office of logram.intake@usda.gov. USDA is an equal oppor	the Assistant Secretary for Civil Rights 1400 Independent	py of the complaint form, call (866) 632-9992. Submidence Avenue, SW Washington, D.C. 20250-94	it your completed form or letter to OSDA by 10; (2) fax: (202) 690-7442; or (3) e-
	20.7 Per (10) 10 1.2 mile 2.7 mile 100		





Common Land Unit

Non-Cropland; Cropland
Tract Boundary

Wetland Determination Identifiers

Restricted Use

Limited Restrictions

Exempt from Conservation Compliance Provisions

Imagery Year: 2021

2023 Program Year
Map Created February 13, 2023

Farm **806** Tract **2505**

Tract Cropland Total: 503.88 acres





Common Land Unit

Non-Cropland; Cropland Tract Boundary

Wetland Determination Identifiers

Restricted Use

7 Limited Restrictions

Exempt from Conservation Compliance Provisions

Imagery Year: 2021

2023 Program Year Map Created February 13, 2023

Farm **4068** Tract **4024**

Tract Cropland Total: 284.58 acres





Common Land Unit

Non-Cropland; Cropland Tract Boundary

Wetland Determination Identifiers

Restricted Use

Limited Restrictions

Exempt from Conservation Compliance Provisions

Imagery Year: 2021

2023 Program Year
Map Created February 13, 2023

Farm **4068** Tract **4025**

Tract Cropland Total: 80.92 acres





Common Land Unit

Non-Cropland; Cropland Tract Boundary

Wetland Determination Identifiers

Restricted Use

Limited Restrictions

Exempt from Conservation Compliance Provisions Imagery Year: 2021

2023 Program Year
Map Created February 13, 2023

Farm **4896** Tract **4023**

Tract Cropland Total: 310.11 acres





Common Land Unit

Non-Cropland; Cropland Tract Boundary

Wetland Determination Identifiers

Restricted UseLimited Restrictions

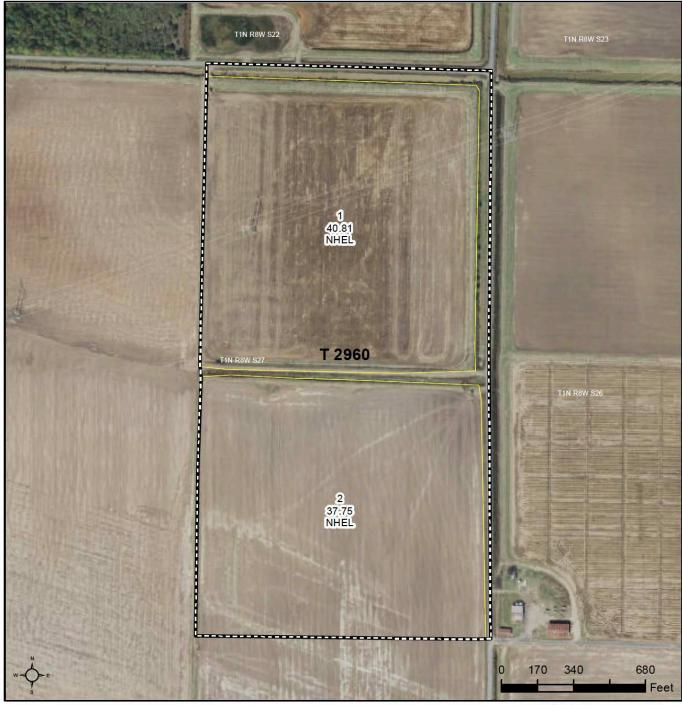
Exempt from Conservation Compliance Provisions Imagery Year: 2021

2023 Program Year
Map Created February 13, 2023

Farm **5157** Tract **2959**

Tract Cropland Total: 33.89 acres





Common Land Unit

Non-Cropland; Cropland Tract Boundary

Wetland Determination Identifiers

Restricted Use

Limited Restrictions

Exempt from Conservation

Compliance Provisions

Imagery Year: 2021

2023 Program Year Map Created February 13, 2023

Farm 5157 Tract 2960

Tract Cropland Total: 78.56 acres





Common Land Unit

Non-Cropland; Cropland Tract Boundary

Wetland Determination Identifiers

Restricted Use

Exempt from Conservation Compliance Provisions

▼ Limited Restrictions

Exempt from Conservation

Imagery Year: 2021

2023 Program Year

Map Created February 13, 2023

Farm **5157** Tract **3551**

Tract Cropland Total: 167.20 acres





Common Land Unit

Non-Cropland; Cropland
Tract Boundary

Wetland Determination Identifiers

Restricted Use

Limited Restrictions

Exempt from Conservation Compliance Provisions

Imagery Year: 2021

2023 Program Year Map Created February 13, 2023

> Farm **5157** Tract **4715**

Tract Cropland Total: 40.16 acres




















































401 Autumn Road | Little Rock, AR 72211 501.374.3411 (office) | 501.421.0031 (fax)

info@lilerealestate.com | www.lilerealestate.com



AGRICULTURE | RECREATION | TIMBERLAND

Traditional Brokerage + Sealed Bids + Consulting