

# OFFERED FOR SALE **ROLAND HOBBY FARM** An Agricultural and Recreational Investment Opportunity

230± Acres • Pulaski County, Arkansas

OFFERED BY



# AGRICULTURE | RECREATION | TIMBERLAND

Traditional Brokerage + Sealed Bids + Consulting

LICENSED IN ARKANSAS, LOUISIANA, MISSISSIPPI, AND TENNESSEE

# **LITERAL ESTATE**

# **DISCLOSURE STATEMENT**

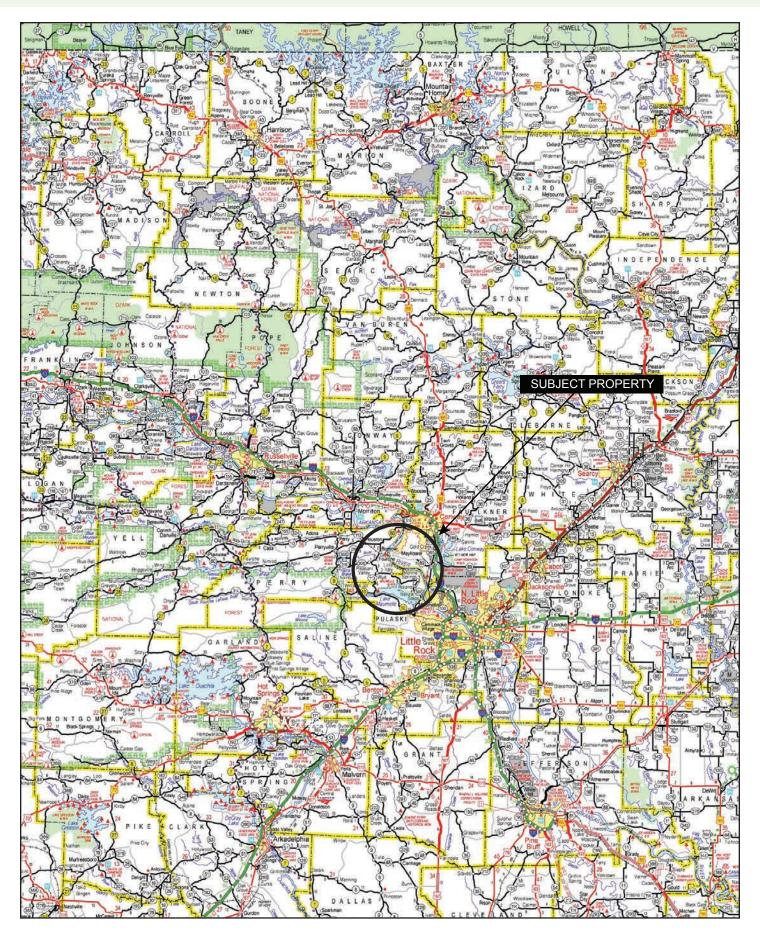
Lile Real Estate, Inc. is the listing agency for the owner of the property described within this offering brochure.

A representative of Lile Real Estate, Inc. must be present to conduct a showing. The management of Lile Real Estate, Inc. respectfully requests that interested parties contact us in advance to schedule a proper showing and do not attempt to tour or trespass on the property on their own. Thank you for your cooperation.

Some images shown within this offering brochure are used for representative purposes and may not have been taken on location at the subject property.

This offering is subject to errors, omissions, change or withdrawal without notice. All information provided herein is intended as a general guideline and has been provided by sources deemed reliable, but the accuracy of which we cannot guarantee.

# VICINITY MAP



# PROPERTY SUMMARY

Description:	in Pulaski County, An Farm Service Agence that are all non-irrig rent to Heard Farms protected side of th of purposes. Some of the property to a ha eastern portion of th levee and has 1,500 its location, this part River. The entire farm offe fishing. While the pr is a potential for enr Program. This enroll income while furthe	rkansas east of the cy office reports a ated and rented for . The western por e levee and the la use case possibility y farm, cattle ope the farm, approxim the feet of frontage is subject to seas rs recreational op roperty hasn't bee colling the acreage ment would still p r the property's ha	pproximately 230± acres located e community of Roland. The total of 192.96± cropland acres or the 2024 crop year on a cash tion of the property is on the nd could be used for a number cies are converting this portion of ration, or an equestrian farm. The ately 135± acres, is inside the e along the Arkansas River. Due to onal flooding from the Arkansas portunities with deer hunting and n developed for hunting there e in the Conservation Reserve provide the landowner annual abitat for wildlife.
	Mileage Chart Little Rock, AR	22 Miles	
		33 Miles	
	<i>,</i>	59 Miles	
		63 Miles	
		67 Miles	
		70 Miles	
		78 Miles	
Access:	Arkansas River levee	5	
Soils:	Class I: 85%		
	Class III: 12%		
	Water: 3%		
Real Estate Taxes:	Parcel Number	Acreage	Estimated Tax
	52R0140000800	104.21	\$522.8
	52R0140000900	60.09	\$523.4
	52R0150001600	18.89	\$177.3
	52R0150001700	37.78	\$292.5
	52R0230000500	10	\$109.8
		230.97	\$1,625.9
Mineral Rights:	All mineral rights ov	vned by the Seller	; if any, shall transfer to the Buyer.
Irrigation:	All of the tillable acr	eage is non-irriga	ted.

# PROPERTY SUMMARY

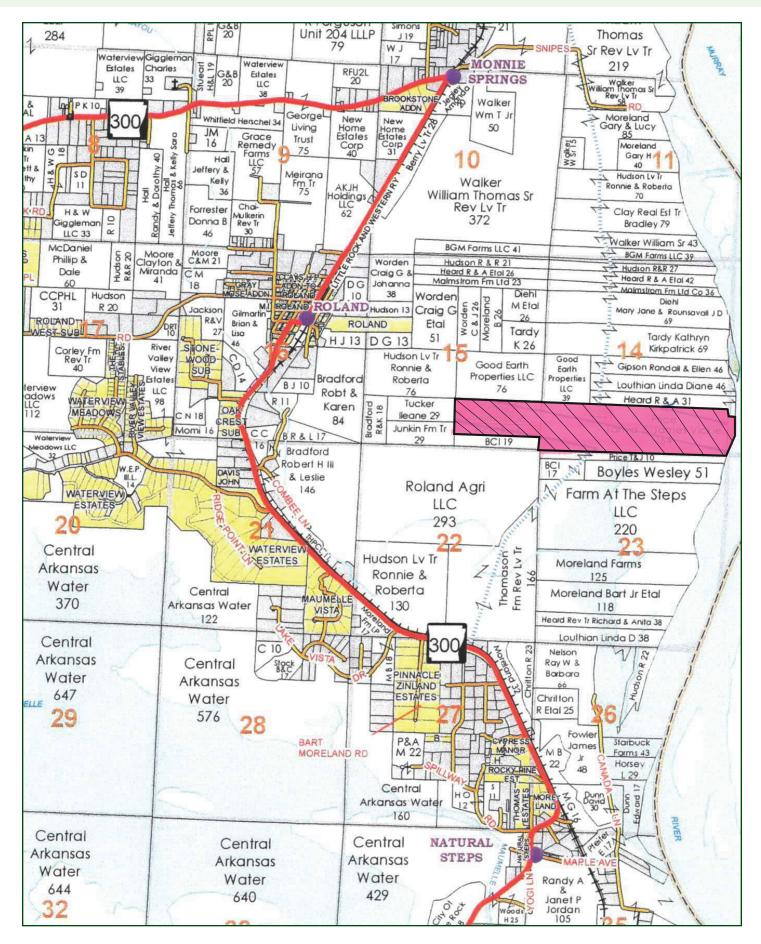
Farm Bases:	Please see attached Farm Service Agency (FSA) 156EZ in this brochure.
Farming Contract:	The tillable acreage is leased for the 2024 crop year on a cash rent.
Offering Price:	\$862,500.00 (\$3,750.00 per surveyed acre)

# To find out more about Roland Hobby Farm or to schedule a property tour, contact Gardner Lile or Jeryl Jones of Lile Real Estate, Inc.

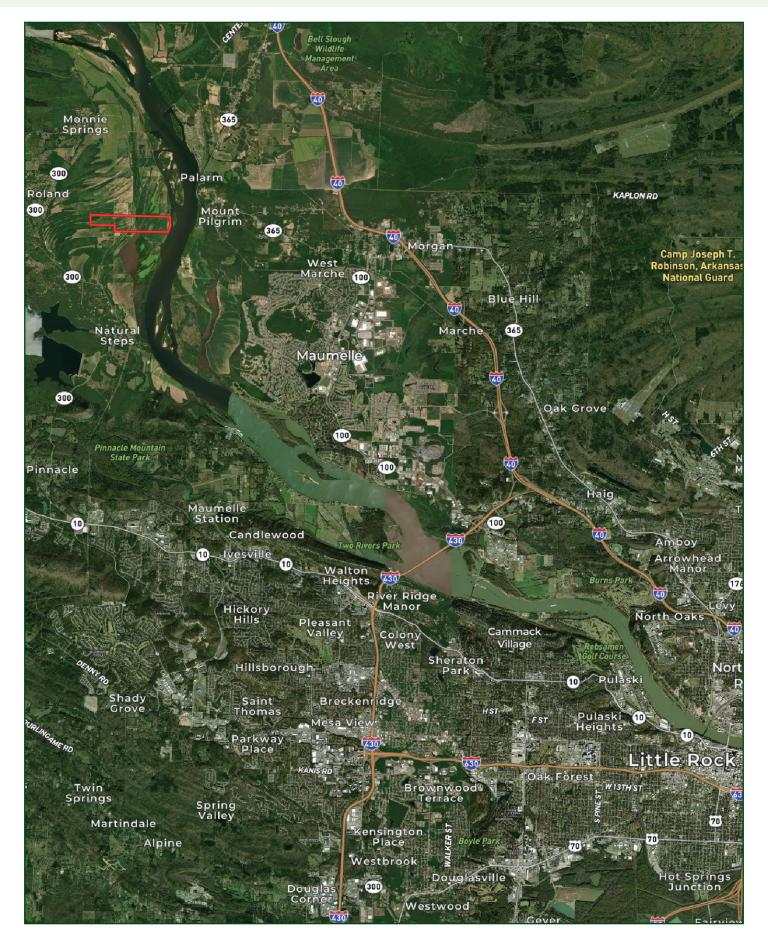
Gardner Lile 501-658-9275 (m) | gardner@lilerealestate.com

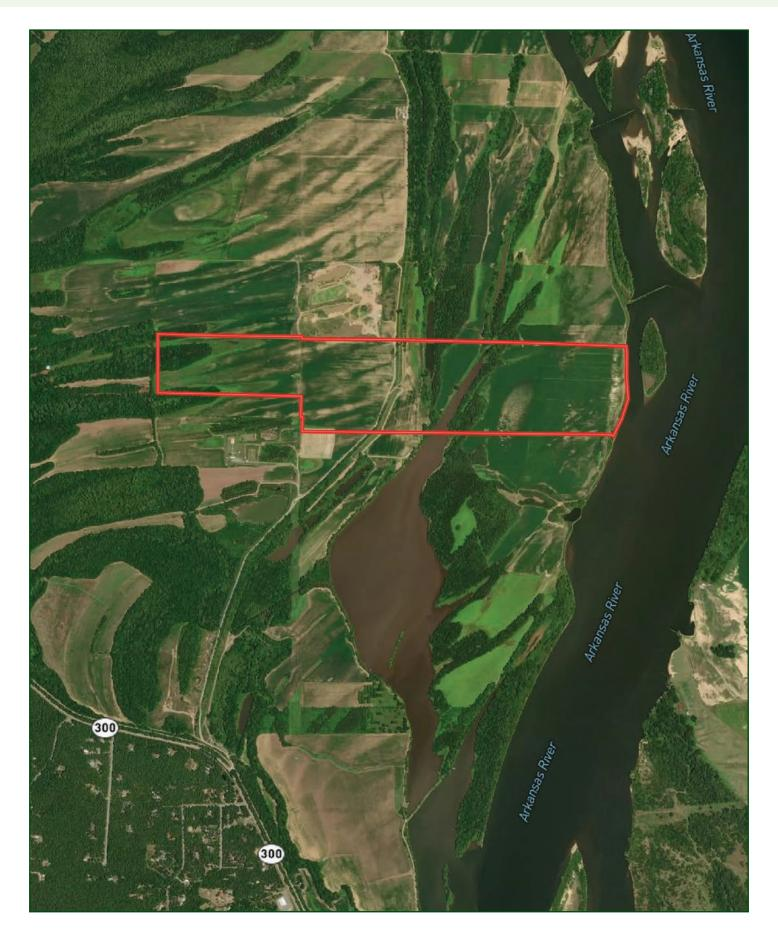
Jeryl Jones 870-672-1365 (m) | jjones@lilerealestate.com

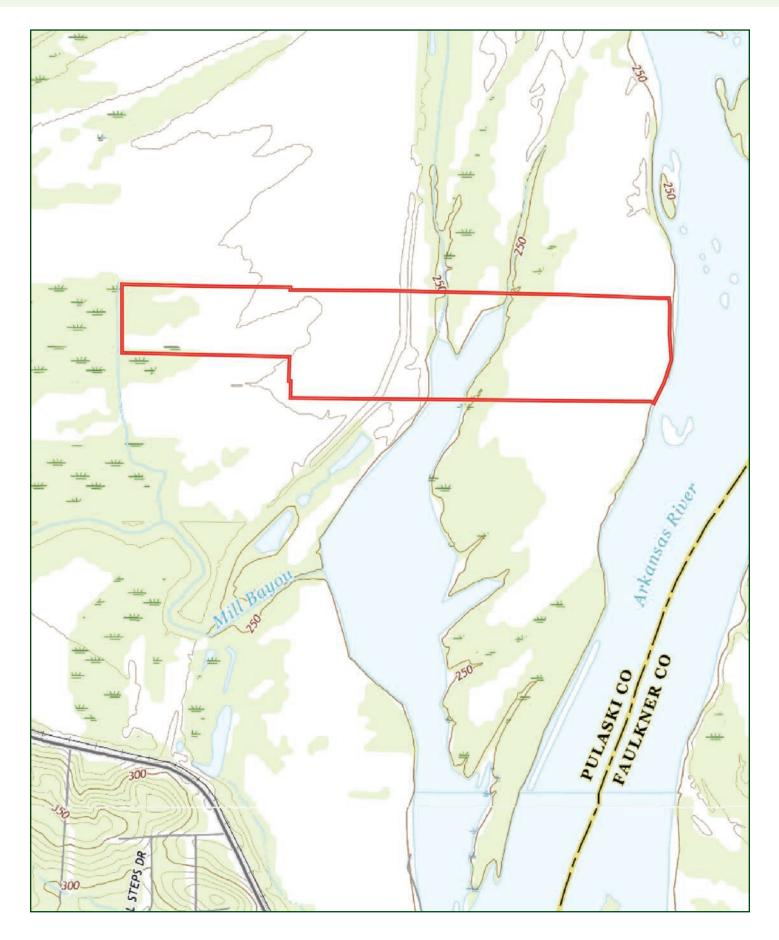
# OWNERSHIP MAP



# LOCATION MAP







SOIL MAP



SOIL CODE	SOIL DESCRIPTION	ACRES	%	CPI	NCCPI	CAP
No	Norwood silty clay loam	205.5 9	<mark>83.77</mark>	0	90	1
Bs	Bruno fine sandy loam	24.33	9.91	0	43	3s
W	Water	6.15	<mark>2.51</mark>	0	-	8
Pe	Perry clay, 0 to 1 percent slopes, rarely flooded	5.09	2.07	0	48	<mark>3w</mark>
La	Latanier silty clay	4.28	1.74	0	74	Зw
TOTALS		245.4 4(*)	100%	8 8 <u>-</u> 20	81.94	<mark>1</mark> .45

(\*) Total acres may differ in the second decimal compared to the sum of each acreage soil. This is due to a round error because we only show the acres of each soil with two decimal.

# **Capability Legend**

Increased Limitations and Hazards

Decreased Adaptability and Freedom of Choice Users

Land, Capability								
	1	2	3	4	5	6	7	8
'Wild Life'		٠	٠	٠	•	•	•	•
Forestry	٠	•	•	•	•	•	٠	
Limited	٠	•	٠	٠	•	•	•	
Moderate	٠	•	•	٠	•	٠		
Intense	٠	٠	•	٠	•			
Limited	٠	٠	٠	٠				
Moderate	٠	•	•					
Intense	٠	•						
Very Intense	٠							

# Grazing Cultivation

- (c) climatic limitations (e) susceptibility to erosion
- (s) soil limitations within the rooting zone (w) excess of water

## ARKANSAS

### PULASKI

Form: FSA-156EZ

See Page 2 for non-discriminatory Statements.

USDA United States Department of Agriculture Farm Service Agency

FARM : 1553 Prepared : 1/23/24 10:02 AM CST Crop Year: 2024

### Abbreviated 156 Farm Record

Operator Name	: TWO RIVERS PLANTING COMPANY, LLC	
CRP Contract Number(s)	: None	
Recon ID	: 05-119-2020-6	
Transferred From	: None	
ARCPLC G/I/F Eligibility	: Eligible	

			F	arm Land D	ata				
Farmland	Cropland	DCP Cropland	WBP	EWP	WRP	GRP	Sugarcane	Farm Status	Number Of Tracts
107.36	91.80	91.80	0.00	0.00	0.00	0.00	0.0	Active	1
State Conservation	Other Conservation	Effective DCP Cropland		Double	Cropped	CRP	MPL	DCP Ag.Rel. Activity	SOD
0.00	0.00	91.80	1	0.	00	0.00	0.00	0.00	0.00

Crop Election Choice						
ARC Individual	ARC County	Price Loss Coverage				
None	SOYBN	WHEAT				

DCP Crop Data							
Crop Name	Base Acres	CCC-505 CRP Reduction Acres	PLC Yield	HIP			
Wheat	14.03	0.00	27				
Soybeans	72.84	0.00	16	0			
TOTAL	86.87	0.00	-				

Ν		

Tract Number	: 1746
Description	: E-5A, E-5B; S15 R14W T3N
FSA Physical Location	: ARKANSAS/PULASKI
ANSI Physical Location	: ARKANSAS/PULASKI
BIA Unit Range Number	
HEL Status	: HEL determinations not completed for all fields on the tract
Wetland Status	: Wetland determinations not complete
WL Violations	: None
Owners	: TANYA JO PRICE, VICKIE MARIA JAMES
Other Producers	: None
Recon ID	: 05-119-2020-5

				Haor Lana Dat				
2	Farm Land	Cropland	DCP Cropland	WBP	EWP	WRP	GRP	Sugarcane
~	107.36	91.80	91.80	0.00	0.00	0.00	0.00	0.0

# ARKANSAS

PULASKI

Form: FSA-156EZ



United States Department of Agriculture Farm Service Agency

FARM : 1553 Prepared: 1/23/24 10:02 AM CST Crop Year: 2024

Abbreviated 156 Farm Record

Tract 1746 Continued				
	Tract	1746	Continued	

State Conservation	Other Conservation	Effective DCP Cropland	Double Cropped	CRP	MPL	DCP Ag. Rel Activity	SOD
0.00	0.00	91.80	0.00	0.00	0.00	0.00	0.00

DCP Crop Data								
Crop Name	Base Acres	CCC-505 CRP Reduction Acres	PLC Yield					
Wheat	14.03	0.00	27					
Soybeans	72.84	0.00	16					
TOTAL	86.87	0.00						

NOTES

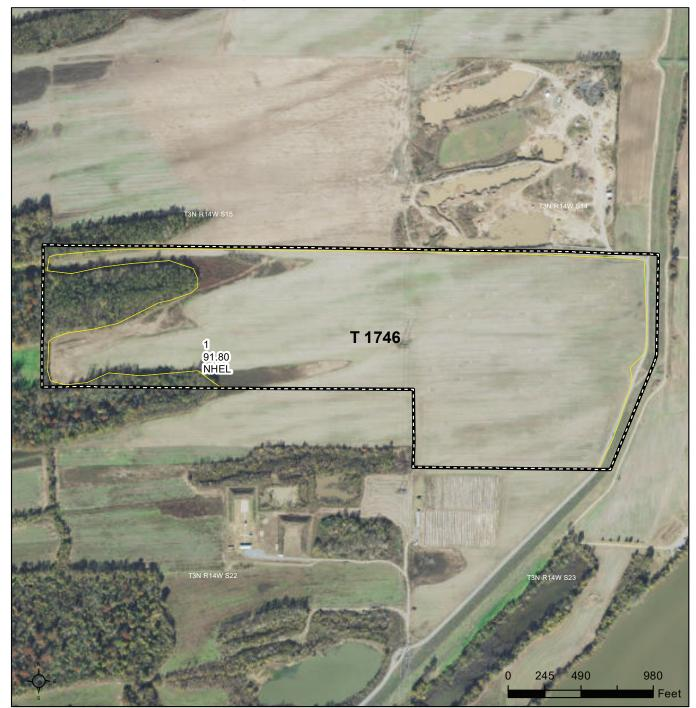
In accordance with Federal civil rights law and U.S. Department of Agriculture (USDA) civil rights regulations and policies, the USDA, its Agencies, offices, and employees, and institutions participating in or administering USDA programs are prohibited from discriminating based on race, color, national origin, religion, sex, gender identity (including gender expression), sexual orientation, disability, age, marital status, family/parental status, income derived from a public assistance program, political beliefs, or reprisal or retaliation for prior civil rights activity, in any program or activity conducted or funded by USDA (not all bases apply to all programs). Remedies and complaint filing deadlines vary by program or incident.

Persons with disabilities who require alternative means of communication for program information (e.g., Braille, large print, audiotape, American Sign Language, etc.) should contact the responsible Agency or USDA's TARGET Center at (202) 720-2600 (voice and TTY) or contact USDA through the Federal Relay Service at (800) 877-8339. Additionally, program information may be made available in languages other than English.

To file a program discrimination complaint, complete the USDA Program Discrimination Complaint Form, AD-3027, found online at <a href="http://www.ascr.usda.gov/complaint\_filing\_cust.thml">http://www.ascr.usda.gov/complaint\_filing\_cust.thml</a> and at any USDA office or write a letter addressed to USDA and provide in the letter all of the information requested in the form. To request a copy of the complaint form, call (866) 632-9992. Submit your completed form or letter to USDA by: (1) mail: U.S. Department of Agriculture Office of the Assistant Secretary for Civil Rights 1400 Independence Avenue, SW Washington, D.C. 20250-9410; (2) fax: (202) 690-7442; or (3) e-mail: program.intake@usda.gov/</a>.



Department of Agriculture Pulaski County, Arkansas



### **Common Land Unit**

Non-Cropland; Cropland

### Wetland Determination Identifiers

- Restricted Use
- V Limited Restrictions
- Exempt from Conservation
- Compliance Provisions

# Imagery Year: 2021

2023 Program Year Map Created February 13, 2023

> Farm **1553** Tract **1746**

### Tract Cropland Total: 91.80 acres

United States Department of Agriculture (USDA) Farm Service Agency (FSA) maps are for FSA Program administration only. This map does not represent a legal survey or reflect actual ownership; rather it depicts the information provided directly from the producer and/or National Agricultural Imagery Program (NAIP) imagery. The producer accepts the data 'as is' and assumes all risks associated with its use. USDA-FSA assumes no responsibility for actual or consequential damage incurred as a result of any user's reliance on this data outside FSA Programs. Wetland identifiers do not represent the size, shape, or specific determination of the area. Refer to your original determination (CPA-026 and attached maps) for exact boundaries and determinations or contact USDA Natural Resources Conservation Service (NRCS).

Abbreviated 156 Farm Record

### ARKANSAS

### PULASKI

Form: FSA-156EZ



USDA United States Department of Agriculture Farm Service Agency

FARM : 1554 Prepared : 1/23/24 9:45 AM CST Crop Year: 2024

See Page 2 for non-discriminatory Statements.

Farmland	Cropland	DCP Cropland	WBP	EWP	WRP	GRP	Sugarcane	Farm Status	N
			F	arm Land D	ata				
ARCPLC G/I/F Elig	gibility : Eli	gible							
Transferred From	: No	one							
Recon ID	: 05	-119-2020-6							
CRP Contract Nur	mber(s) : No	one							
<b>Operator Name</b>	: TV	VO RIVERS PLANTIN	NG COMPAN	IY, LLC					

Farmland	Cropland	DCP Cropland	WBP	EWP	WRP	GRP	Sugarcane	Farm Status	Number Of Tracts
151.06	101.16	101.16	0.00	0.00	0.00	0.00	0.0	Active	1
State Conservation	Other Conservation	Effective DCP	Cropland	Double	Cropped	CRP	MPL	DCP Ag.Rel. Activity	SOD
0.00	0.00	101.16		0.	00	0.00	0.00	0.00	0.00

Crop Election Choice					
ARC Individual	ARC County	Price Loss Coverage			
None	SOYBN	WHEAT			

DCP Crop Data								
Crop Name	Base Acres	CCC-505 CRP Reduction Acres	PLC Yield	HIP				
Wheat	15.47	0.00	27					
Soybeans	80.26	0.00	16	0				
TOTAL	95.73	0.00						

Tract Number	: 1747
Description	: E-5A, E-5B; S15 R14W T3N
FSA Physical Location	: ARKANSAS/PULASKI
ANSI Physical Location	: ARKANSAS/PULASKI
BIA Unit Range Number	1
HEL Status	: HEL determinations not completed for all fields on the tract
Wetland Status	: Wetland determinations not complete
WL Violations	: None
Owners	: TANYA JO PRICE, VICKIE MARIA JAMES
Other Producers	: None
Recon ID	: 05-119-2020-5

Tract Land Data								
Farm Land	Cropland	DCP Cropland	WBP	EWP	WRP	GRP	Sugarcane	
151.06	101.16	101.16	0.00	0.00	0.00	0.00	0.0	

### ARKANSAS

PULASKI

Form: FSA-156EZ



United States Department of Agriculture Farm Service Agency FARM : 1554 Prepared : 1/23/24 9:45 AM CST Crop Year : 2024

### Abbreviated 156 Farm Record

Tract 1747 Continued ...

State Conservation	Other Conservation	Effective DCP Cropland	Double Cropped	CRP	MPL	DCP Ag. Rel Activity	SOD
0.00	0.00	101.16	0.00	0.00	0.00	0.00	0.00

DCP Crop Data								
Crop Name	Base Acres	CCC-505 CRP Reduction Acres	PLC Yield					
Wheat	15.47	0.00	27					
Soybeans	80.26	0.00	16					
TOTAL	95.73	0.00						

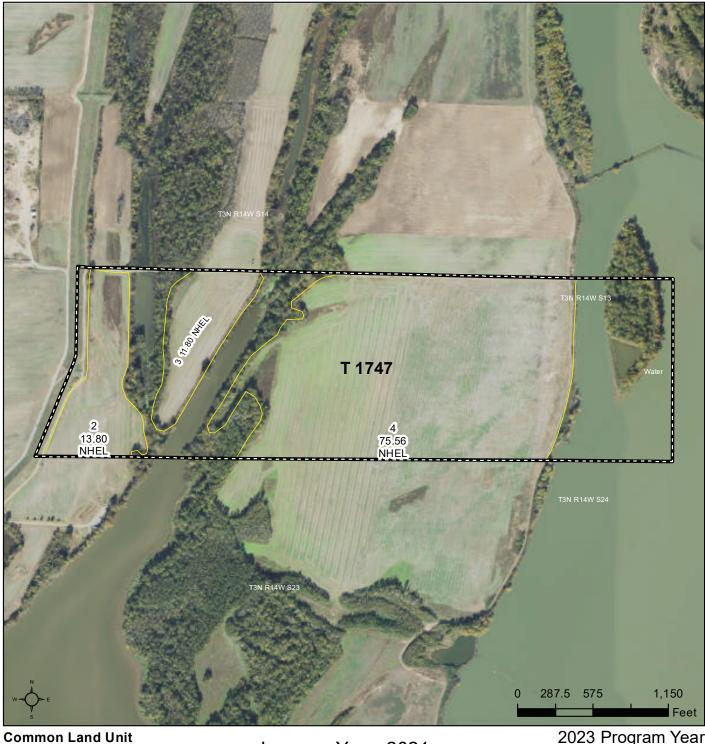
NOTES

In accordance with Federal civil rights law and U.S. Department of Agriculture (USDA) civil rights regulations and policies, the USDA, its Agencies, offices, and employees, and institutions participating in or administering USDA programs are prohibited from discriminating based on race, color, national origin, religion, sex, gender identity (including gender expression), sexual orientation, disability, age, marital status, family/parental status, income derived from a public assistance program, political beliefs, or reprisal or retaliation for prior civil rights activity, in any program or activity conducted or funded by USDA (not all bases apply to all programs). Remedies and complaint filing deadlines vary by program or incident.

Persons with disabilities who require alternative means of communication for program information (e.g., Braille, large print, audiotape, American Sign Language, etc.) should contact the responsible Agency or USDA's TARGET Center at (202) 720-2600 (voice and TTY) or contact USDA through the Federal Relay Service at (800) 877-8339. Additionally, program information may be made available in languages other than English.

To file a program discrimination complaint, complete the USDA Program Discrimination Complaint Form, AD-3027, found online at <a href="http://www.ascr.usda.gov/complaint\_filing\_cust.html">http://www.ascr.usda.gov/complaint\_filing\_cust.html</a> and at any USDA office or write a letter addressed to USDA and provide in the letter all of the information requested in the form. To request a copy of the complaint form, call (866) 632-9992. Submit your completed form or letter to USDA by: (1) mail: U.S. Department of Agriculture Office of the Assistant Secretary for Civil Rights 1400 Independence Avenue, SW Washington, D.C. 20250-9410; (2) fax: (202) 690-7442; or (3) e-mail: program.intake@usda.gov.





Non-Cropland; Cropland Tract Boundary

### Wetland Determination Identifiers

- Restricted Use
- Limited Restrictions  $\bigtriangledown$ Exempt from Conservation
- Compliance Provisions

# Imagery Year: 2021

2023 Program Year Map Created February 13, 2023

Farm 1554 Tract 1747

# Tract Cropland Total: 101.16 acres

United States Department of Agriculture (USDA) Farm Service Agency (FSA) maps are for FSA Program administration only. This map does not represent a legal survey or reflect actual ownership; rather it depicts the information provided directly from the producer and/or National Agricultural Imagery Program (NAIP) imagery. The producer accepts the data 'as is' and assumes all risks associated with its use. USDA-FSA assumes no responsibility for actual or consequential damage incurred as a result of any user's reliance on this data outside FSA Programs. Wetland identifiers do not represent the size, shape, or specific determination of the area. Refer to your original determination (CPA-026 and attached maps) for exact boundaries and determinations or contact USDA Natural Resources Conservation Service (NRCS).



































401 Autumn Road | Little Rock, AR 72211 501.374.3411 (office) | 501.421.0031 (fax)

info@lilerealestate.com | www.lilerealestate.com

f 🗹 🞯

# AGRICULTURE | RECREATION | TIMBERLAND

Traditional Brokerage + Sealed Bids + Consulting

LICENSED IN ARKANSAS, LOUISIANA, MISSISSIPPI, AND TENNESSEE