

OFFERED FOR SALE **RUSS FARM** An Agricultural Investment Opportunity 103.41± Surveyed Acres • Drew County, Arkansas

OFFERED BY



AGRICULTURE | RECREATION | TIMBERLAND

Traditional Brokerage + Sealed Bids + Consulting

LICENSED IN ARKANSAS, LOUISIANA, MISSISSIPPI, AND TENNESSEE

LILLE ESTATE

DISCLOSURE STATEMENT

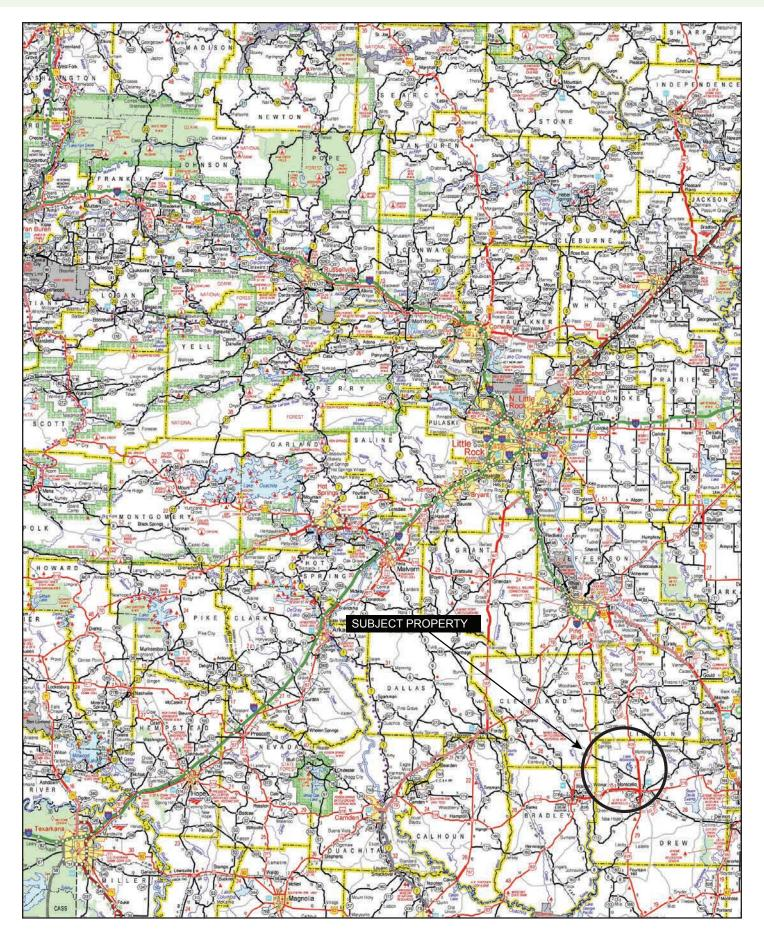
Notwithstanding any preprinted language to the contrary, this opinion is not an appraisal of the market value of the property. If an appraisal is desired, the services of a licensed or certified appraiser must be obtained. Pursuant to Ark. Code. Ann. § 17-42-110(d), a broker price opinion or market analysis issued by a real estate licensee shall not contain the terms "market value", "appraised value", or "appraisal".

Any reference in the report to a specific marketing time period is for illustrative purposes only and does not obligate the licensee or broker to sell the property within the stated time frame or act as a representation or guarantee that the property will be sold within such time frame.

Unless otherwise indicated, the broker price opinion assumes without investigation a fee simple title ownership interest without any reservation of minerals, subsurface rights, or otherwise.

This broker price opinion report is to be used solely for purposes allowed by state and federal law. If the report is to be used for any purpose not specifically allowed by state and federal law, legal counsel should be consulted.

VICINITY MAP

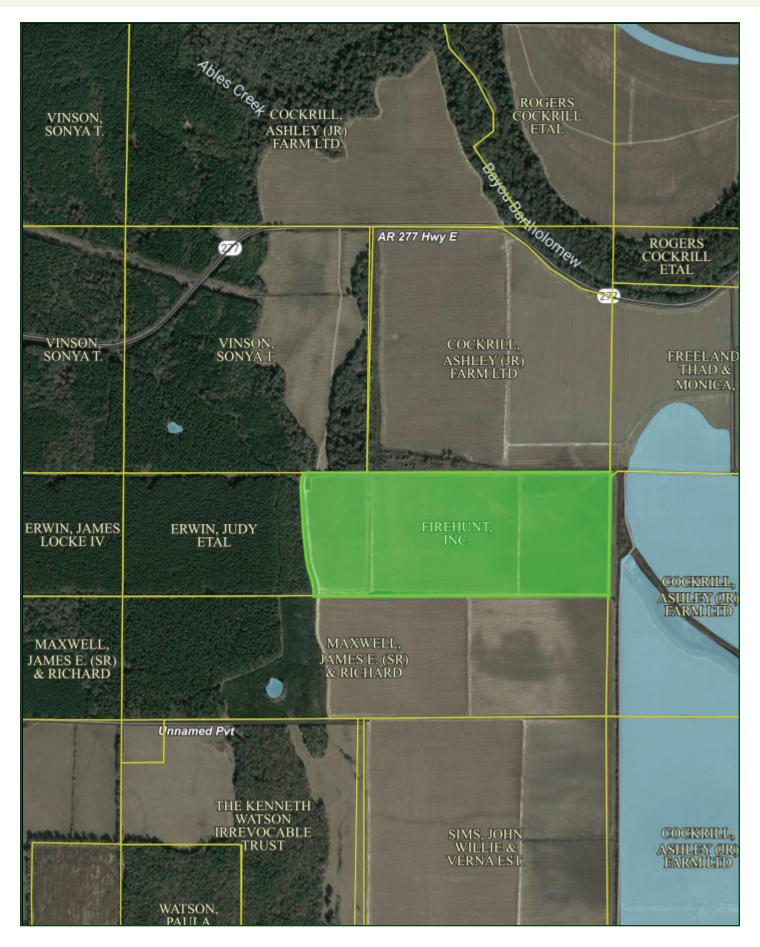


PROPERTY SUMMARY

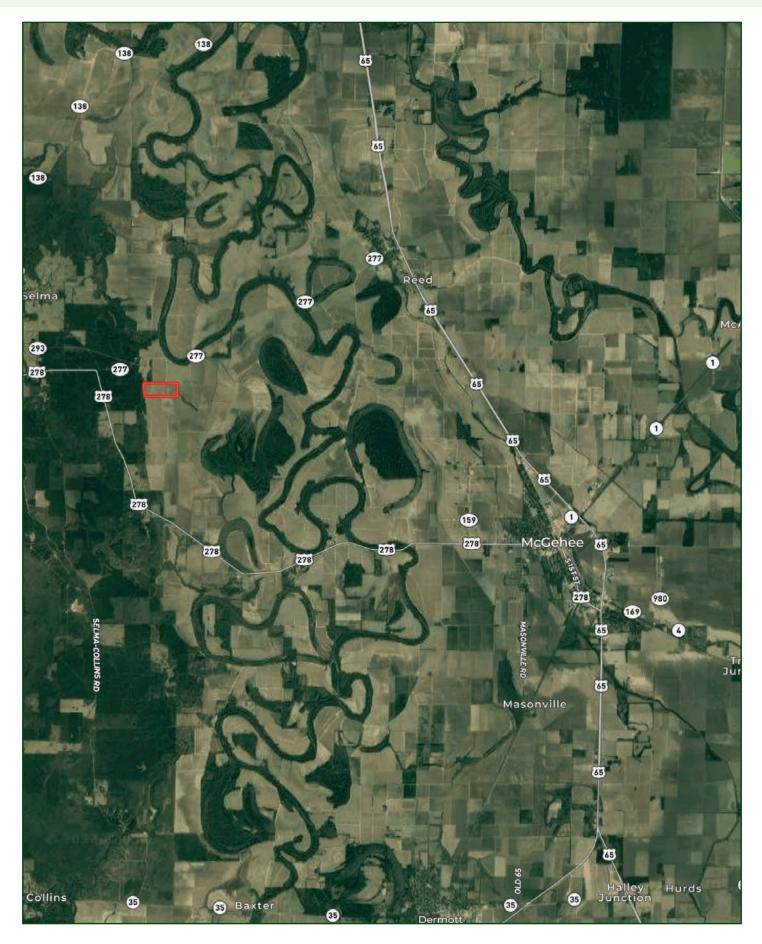
Description:	The Russ Farm is 103.41± surveyed acres located in Drew County, Arkansas near the community of Tillar. The property presents the opportunity to purchase an irrigated, light soil complex farm that is located in a great farming area. The Farm Service Agency reports a total of 103.05 cropland acres with a historical crop mix of soybeans and cotton. The area offers easy access to two (2) cotton gins and multiple grain elevators. Access is provided via an improved field road from U.S. Highway 278. A copy of the survey can be found in this brochure.						
Location:	Tillar, Arkansas; Dre	ew County; So	utheastern Region of Arkansas				
	Mileage Chart Monticello, AR Greenville, MS Pine Bluff, AR Monroe, LA	17 Miles 55 Miles 56 Miles 118 Miles					
Acreage:	103.41± surveyed	acres					
Access:	Accessible via an ir	nproved field	road.				
Soils:	Class II: 93% Class III: 6% Class IV: 1%						
Irrigation:	One (1) 8-inch disc	harge gearhea	ad well				
Farm Bases:	See attached Farm	Service Agen	cy (FSA) 156EZ in this brochure.				
Farming Lease:	Open for 2024						
Real Estate Taxes:							
	Parcel Number	Acreage	Estimated Tax				
	001-01885-000	103.41	\$942.59				
Mineral Rights:	All mineral rights o	wned by the S	seller, if any, shall transfer to the Buyer.				
Offering Price:	\$675,000.00						
To find out more about Russ Farm or to schedule a property tour, contact Brandon Stafford of Lile Real Estate, Inc. 501-416-9748 (m) bstafford@lilerealestate.com							

501-416-9748 (m) | bstafford@lilerealestate.com

OWNERSHIP MAP



LOCATION MAP

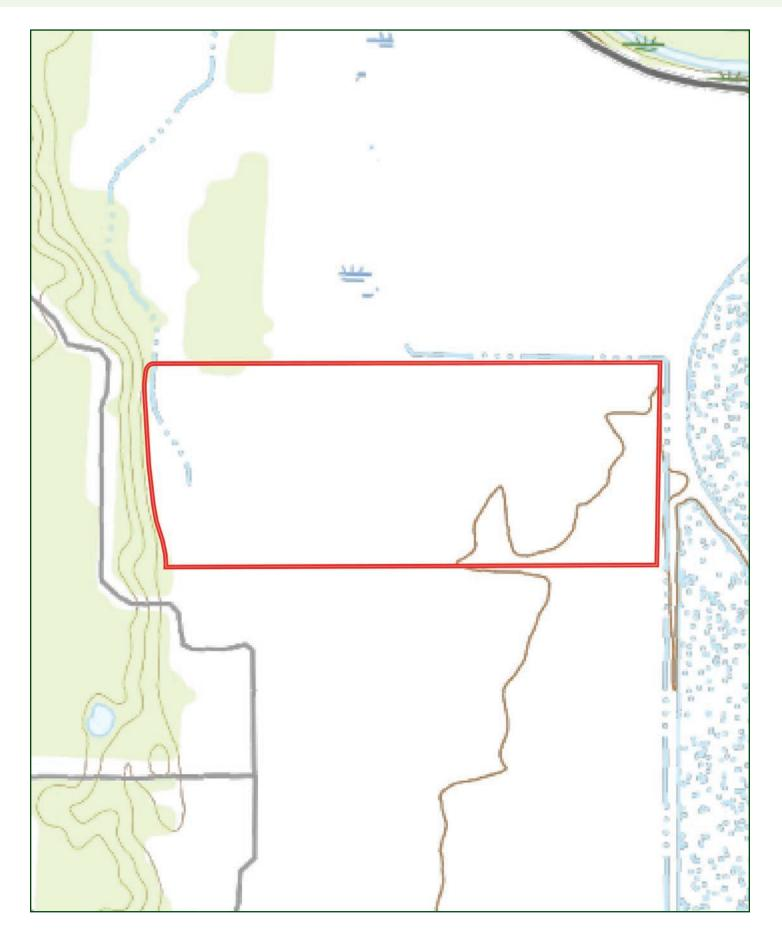


AERIAL MAP



IRRIGATION MAP





SOIL MAP



SOIL CODE	SOIL DESCRIPTION	ACRES	%	CPI	NCCPI	CAP
Ha	Hebert silt loam, 0 to 1 percent slopes	66.01	65.39	0	86	2w
RaA	Rilla silt loam, 0 to 1 percent slopes	27.56	27.3	0	85	2e
Pr	Portland clay, 0 to 1 percent slopes	5.94	<mark>5.88</mark>	0	56	Зw
GaD	Grenada silt loam, 8 to 12 percent slopes	1.44	1.43	0	62	4e
TOTALS		100.9 5(*)	100%		83.62	2.09

(*) Total acres may differ in the second decimal compared to the sum of each acreage soil. This is due to a round error because we only show the acres of each soil with two decimal.

Capability Legend

Increased Limitations and Hazards

Decreased Adaptability and Freedom of Choice Users

Land, Capability									
	1	2	3	4	5	6	7	8	
'Wild Life'	•	٠	•	•	•	٠	•	•	
Forestry		٠	٠	٠	٠	٠	•		
Limited	•	•	•	•	•	•	•		
Moderate	•	•	٠	•	•	•			
Intense	•	•	•	•	•				
Limited		•	٠						
Moderate	•	•	٠						
Intense	•	•							
Very Intense	٠								

Grazing Cultivation

- (c) climatic limitations (e) susceptibility to erosion
- (s) soil limitations within the rooting zone (w) excess of water

FARM SERVICE AGENCY

RKANSAS REW orm: FSA-156EZ dee Page 2 for non-dia	scriminatory Statements		Farm	d States Depart Service Agency ed 156 Farm	/	ulture			1:3089 d:1/10/248: nr:2024	25 AM CST
Operator Name		M FARMING C								
CRP Contract Nu										
Recon ID		043-2024-2								
Transferred From										
ARCPLC G/I/F Eli	gibility : Elig	ible								
				Farm Land Da	ata					
Farmland	Cropland	DCP Croplan	d WBP	EWP	WRP	GI	RP	Sugarcane	Farm Status	Number Of Tracts
161.16	103.05	161.16	0.00	0.00	0.00	0.	00	0.0	Active	1
State Conservation	Other Conservation	Effective D	CP Cropland	Double (Cropped	CI	RP	MPL	DCP Ag.Rel. Activity	SOD
0.00	0.00	16	1.16	0.0	00	0.	00	0.00	58.11	0.00
			Cr	op Election C	hoice					
	ARC Individual			ARC County				Price	Loss Coverage	•
	None			None			SOYBN, SUP			
				DCP Crop Da	ita					
Crop Name		Base	Acres	CCC-505 CRP Acre			PLC	Yield	1	HIP
Soybeans		24	24.40 0.00			34			100	
Seed Cotton		59	9.30	0	.00		23	314		
TOTAL		83	.70	0.	00					
				NOTES						
Fract Number	: 5602									
Description	:									
SA Physical Loc	ation : ARKA	NSAS/DREW								
ANSI Physical Lo	cation : ARKA	NSAS/DREW								
	umber :									
BIA Unit Range N	HEL Status : NHEL: No agricultural commodity planted on undetermined fields									
HEL Status	: Wetla	: No agricultural nd determinatior								
HEL Status Wetland Status	: Wetla : None	nd determinatior								
HEL Status Wetland Status WL Violations	: Wetla : None : FIRE									
HEL Status Wetland Status WL Violations Dwners	: Wetla : None : FIREF	nd determinatior								
HEL Status Wetland Status NL Violations Dwners Dther Producers	: Wetla : None : FIREF	nd determinatior	is not complete							
Wetland Status WL Violations Owners Other Producers Recon ID	: Wetla : None : FIREH : None : 05-04	nd determination HUNT INC 3-2024-1	ns not complete	Tract Land D				_		
HEL Status Wetland Status WL Violations Dwners Other Producers	: Wetla : None : FIREH : None	nd determinatior	opland		ata EWP 0.00		WRP 0.00	_	GRP 0.00	Sugarcane

FARM SERVICE AGENCY

ARKANSAS DREW Form: FSA-156EZ United States Department of Agriculture Farm Service Agency Abbreviated 156 Farm Record

FARM: 3089 Prepared: 1/10/24 8:25 AM CST

Crop Year: 2024

Tract 5602 Continued								
State Conservation	Other Conservation	Effective DCP Cropland	Double Cropped	CRP	MPL	DCP Ag. Rel Activity	SOD	
0.00	0.00	161.16	0.00	0.00	0.00	58.11	0.00	

DCP Crop Data								
Crop Name	Base Acres	CCC-505 CRP Reduction Acres	PLC Yield					
Soybeans	24.40	0.00	34					
Seed Cotton	59.30	0.00	2314					
TOTAL	83.70	0.00						

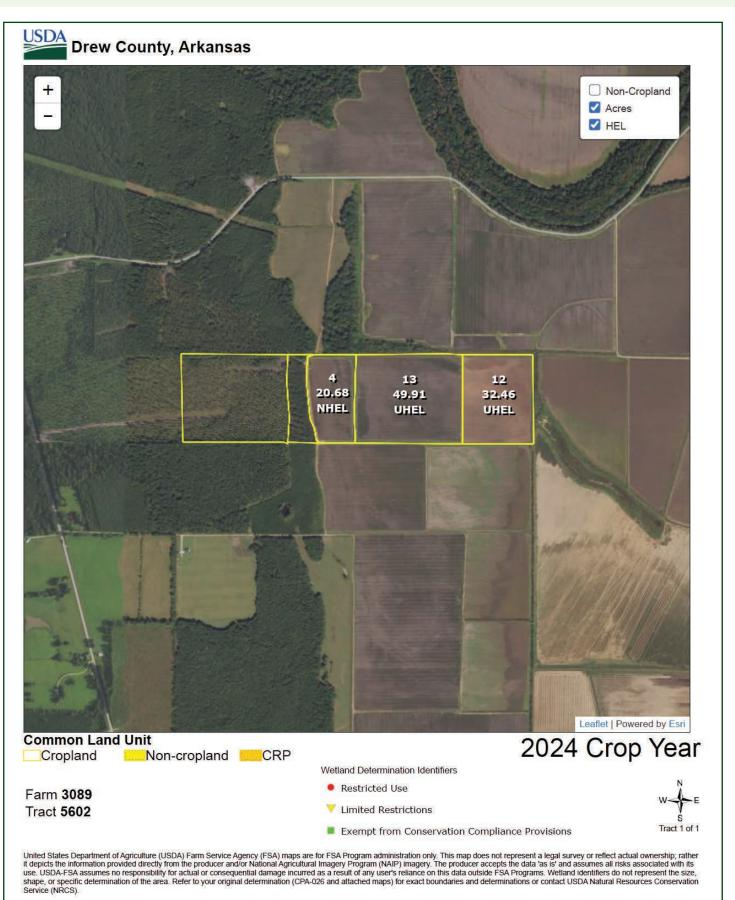
NOTES

In accordance with Federal civil rights law and U.S. Department of Agriculture (USDA) civil rights regulations and policies, the USDA, its Agencies, offices, and employees, and institutions participating in or administering USDA programs are prohibited from discriminating based on race, color, national origin, religion, sex, gender identity (including gender expression), sexual orientation, disability, age, marital status, family/parental status, income derived from a public assistance program, political beliefs, or reprisal or retaliation for prior civil rights activity, in any program or activity conducted or funded by USDA (not all bases apply to all programs). Remedies and complaint filing deadlines vary by program or incident.


Persons with disabilities who require alternative means of communication for program information (e.g., Braille, large print, audiotape, American Sign Language, etc.) should contact the responsible Agency or USDA's TARGET Center at (202) 720-2600 (voice and TTY) or contact USDA through the Federal Relay Service at (800) 877-8339. Additionally, program information may be made available in languages other than English.

To file a program discrimination complaint, complete the USDA Program Discrimination Complaint Form, AD-3027, found online at http://www.ascr.usda.gov/complaint_filing_cust.html and at any USDA office or write a letter addressed to USDA and provide in the letter all of the information requested in the form. To request a copy of the complaint form, call (866) 632-9992. Submit your completed form or letter to USDA by: (1) mail: U.S. Department of Agriculture Office of the Assistant Secretary for Civil Rights 1400 Independence Avenue, SW Washington, D.C. 20250-9410; (2) fax: (202) 690-7442; or (3) e-mail: program.intake@usda.gov. USDA is an equal opportunity provider, employer, and lender.

FARM SERVICE AGENCY



SURVEY







401 Autumn Road | Little Rock, AR 72211 501.374.3411 (office) | 501.421.0031 (fax)

info@lilerealestate.com | www.lilerealestate.com

f 🗹 🞯

AGRICULTURE | RECREATION | TIMBERLAND

Traditional Brokerage + Sealed Bids + Consulting

LICENSED IN ARKANSAS, LOUISIANA, MISSISSIPPI, AND TENNESSEE