

OFFERED FOR SALE

WHITE FARM

An Agricultural Investment Opportunity

67.84± Acres • Lonoke County, Arkansas

OFFERED BY



AGRICULTURE | RECREATION | TIMBERLAND

Traditional Brokerage + Sealed Bids + Consulting



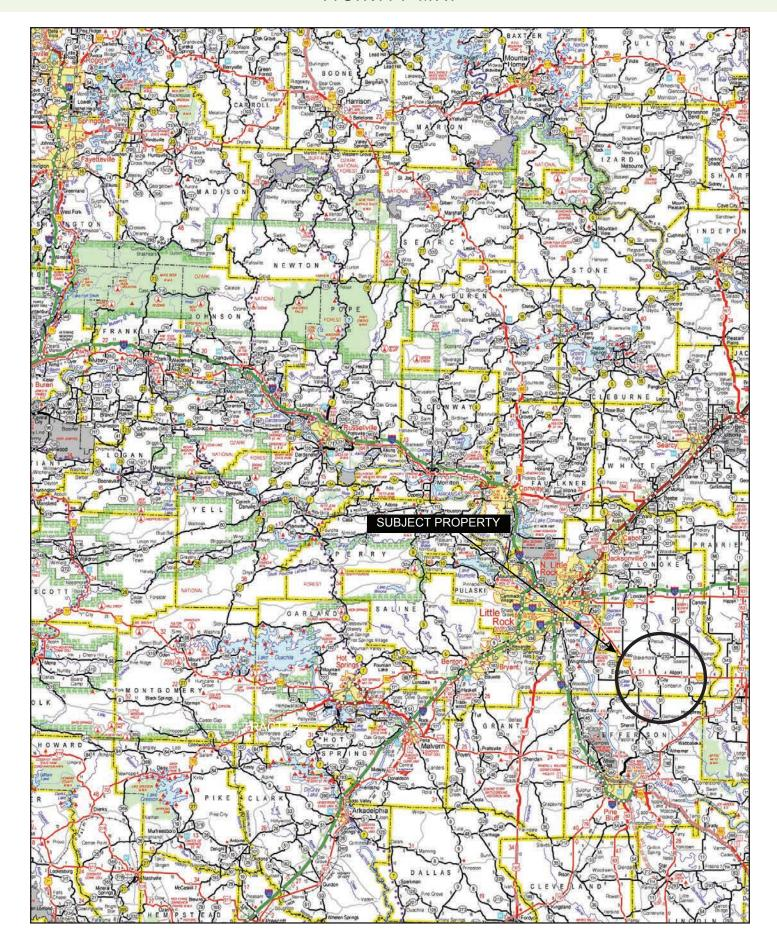
DISCLOSURE STATEMENT

Notwithstanding any preprinted language to the contrary, this opinion is not an appraisal of the market value of the property. If an appraisal is desired, the services of a licensed or certified appraiser must be obtained. Pursuant to Ark. Code. Ann. § 17-42-110(d), a broker price opinion or market analysis issued by a real estate licensee shall not contain the terms "market value", "appraised value", or "appraisal".

Any reference in the report to a specific marketing time period is for illustrative purposes only and does not obligate the licensee or broker to sell the property within the stated time frame or act as a representation or guarantee that the property will be sold within such time frame.

Unless otherwise indicated, the broker price opinion assumes without investigation a fee simple title ownership interest without any reservation of minerals, subsurface rights, or otherwise.

This broker price opinion report is to be used solely for purposes allowed by state and federal law. If the report is to be used for any purpose not specifically allowed by state and federal law, legal counsel should be consulted.



PROPERTY SUMMARY

Description: The White Farm consists of 67.84± acres right outside of Coy in

Lonoke County, Arkansas. The location is considered excellent due to its close proximity to both Stuttgart and Little Rock. The northern border of the property has frontage along U.S. Highway 165 making

the property easily accessible.

The Farm Service Agency a total of 55.32 tillable acres, all of which are leveled to a zero grade. All of the tillable acreage is irrigated and has historically been planted in rice. Recreational opportunities are primarily waterfowl hunting, which is improved by the farm's Bakers Bayou frontage. An added bonus of the property is that both the hunting lease and farming lease are open for 2024. The White Farm presents an opportunity to acquire an improved farm that offers both an agricultural and recreational investment opportunity.

an agricultural and recreational investment opportunity.

Location: Coy, Arkansas; Lonoke County; Eastern Region of Arkansas

Mileage Chart

Stuttgart, AR 21 Miles Little Rock, AR 34 Miles Pine Bluff, AR 29 Miles

Acreage: 67.84± acres

Access: U.S. Highway 165

Soils: Class II: 50%

Class III: 48% Class IV: 2%

Irrigation: The entire farm is irrigated by an eight-inch turbine re-lift and eight-

inch turbine well that are connected by a network of underground

pipe. Both are powered by natural gas.

Farm Bases: See attached Farm Service Agency (FSA) 156EZ in this brochure.

Farming Lease: Open for 2024

Recreation: Waterfowl hunting opportunities exist in the fields. To the north of the

tailwater recovery pit is a small field that would make a perfect water-

fowl food plot.

Hunting Lease: Open for 2024

PROPERTY SUMMARY

Real Estate Taxes: Parcel Number Acreage Estimated Tax

001-01885-000 67.84 \$665.61

Mineral Rights: All mineral rights owned by the Seller, if any, shall transfer to the Buyer.

Offering Price: \$450,000.00


To find out more about the White Farm or to schedule a property tour, contact Brandon Stafford of Lile Real Estate, Inc.

Brandon Stafford 501-416-9748 (m) | bstafford@lilerealestate.com

OWNERSHIP MAP

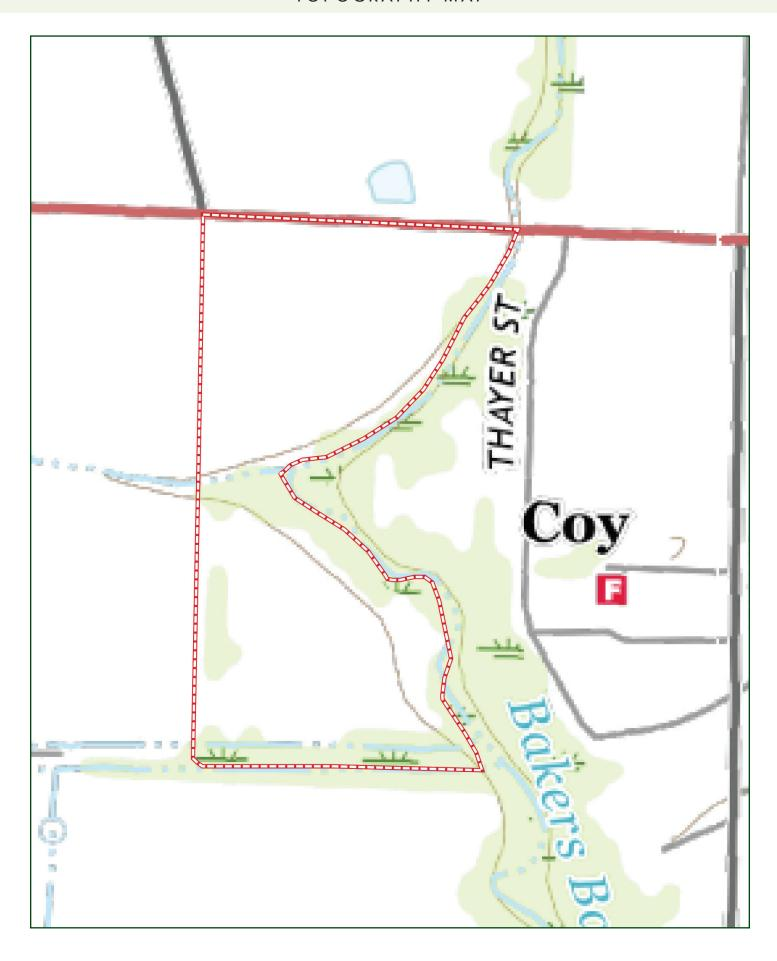


LOCATION MAP











SOIL MAP KEY

SOIL CODE	SOIL DESCRIPTION	ACRES	%	CPI	NCCPI	CAP
11	Hebert silt loam, 0 to 1 percent slopes	23.42	34.64	0	86	2w
27	Perry silty clay, 0 to 1 percent slopes	18.72	27.69	0	48	3w
29	Portland silty clay, 0 to 1 percent slopes	13.29	19.66	0	56	3w
31	Rilla silt loam, 1 to 3 percent slopes	10.83	16.02	0	86	2e
28	Perry silty clay, 0 to 1 percent slopes, frequently flooded	1.34	1.98	0	28	4w
TOTALS		67.6(*)	100%	3	68.42	2.51

(*) Total acres may differ in the second decimal compared to the sum of each acreage soil. This is due to a round error because we only show the acres of each soil with two decimal.



Grazing Cultivation

- (c) climatic limitations (e) susceptibility to erosion
- (s) soil limitations within the rooting zone (w) excess of water

FARM SERVICE AGENCY

ARKANSAS JEFFERSON

United States Department of Agriculture

FARM: 3903

Crop Year: 2022

Form: FSA-156EZ

Farm Service Agency

Prepared: 3/9/22 9:42 AM

See Page 2 for non-discriminatory Statements.

Farms Associated with Operator:

Abbreviated 156 Farm Record

C AND D FARMS **Operator Name**

05-069-91, 05-085-1355, 05-085-1360, 05-085-1362, 05-085-1379, 05-085-1420, 05-085-2887, 05-069-3779, 05-085-1420, 05-085-1360, 05-08

05-069-3903, 05-085-4452, 05-085-5396

CRP Contract Number(s) None Recon ID None

Transferred From 2022-05-085-0005395

ARCPLC G/I/F Eligibility Eligible

Farm Land Data									
Farmland	Cropland	DCP Cropland	WBP	WRP	CRP	GRP	Sugarcane	Farm Status	Number C Tracts
74.11	55.31	55.31	0.00	0.00	0.00	0.00	0.00	Active	1
State Conservation	Other Conservation	Effective DCP Cropland	Double	Cropped	MPL	Acre Election	EWP	DCP Ag.Rel. Activity	Broken From Nativ Sod
0.00	0.00	55.31	0.	.00	0.00		0.00	0.00	0.00

Crop Election Choice					
ARC Individual	ARC County	Price Loss Coverage			
None	None	CORN, SOYBN, SUP, RICE-LGR			

DCP Crop Data						
Crop Name	Base Acres	CCC-505 CRP Reduction Acres	PLC Yield	HIP		
Corn	4.52	0.00	152			
Soybeans	2.36	0.00	29			
Rice-Long Grain	23.86	0.00	5771			

0.00 30.74 TOTAL

NOTES

Tract Number 8954

: H19 Description

FSA Physical Location : ARKANSAS/LONOKE ANSI Physical Location : ARKANSAS/LONOKE

BIA Unit Range Number :

: NHEL: No agricultural commodity planted on undetermined fields **HEL Status**

Wetland Status : Tract contains a wetland or farmed wetland

WL Violations : None

: G & L FARMS AND INVESTMENTS LLC Owners

Other Producers : None Recon ID : None

Tract Land Data							
Farm Land	Cropland	DCP Cropland	WBP	WRP	CRP	GRP	Sugarcane
74.11	55.31	55.31	0.00	0.00	0.00	0.00	0.00
State Conservation	Other Conservation	Effective DCP Cropland	Double Cropped	MPL	EWP	DCP Ag. Rel Activity	Broken From Native Sod
0.00	0.00	55.31	0.00	0.00	0.00	0.00	0.00

FARM SERVICE AGENCY

ARKANSAS

JEFFERSON

Form: FSA-156EZ

United States Department of Agriculture Farm Service Agency

FARM: 3903

Prepared: 3/9/22 9:42 AN

Crop Year: 2022

Abbreviated 156 Farm Record

DCP Crop Data

Tract 8954 Continued ...

Crop Name	Base Acres	CCC-505 CRP Reduction Acres	PLC Yield
Corn	4.52	0.00	152
Soybeans	2.36	0.00	29
Rice-Long Grain	23.86	0.00	5771

TOTAL

30.74

0.00

NOTES

In accordance with Federal civil rights law and U.S. Department of Agriculture (USDA) civil rights regulations and policies, the USDA, its Agencies, offices, and employees, and institutions participating in administering USDA programs are prohibited from discriminating based on race, color, national origin, religion, sex, gender identity (including gender expression), sexual orientation, disability, age, marital status family/parental status, income derived from a public assistance program, political beliefs, or reprisal or retailation for prior civil rights activity, in any program or activity conducted or funded by USDA (not all bas apply to all programs). Remedies and complaint filing deadlines vary by program or incident.

Persons with disabilities who require alternative means of communication for program information (e.g., Braille, large print, audiotape, American Sign Language, etc.) should contact the responsible Agency or USD/TARGET Center at (202) 720-2600 (voice and TTY) or contact USDA through the Federal Relay Service at (800) 877-8339. Additionally, program information may be made available in languages other than English

To file a program discrimination complaint, complete the USDA Program Discrimination Complaint Form, AD-3027, found online at http://www.ascr.usda.gov/complaint_filing_cust.html and at any USDA office or wr a letter addressed to USDA and provide in the letter all of the information requested in the form. To request a copy of the complaint form, call (866) 632-9992. Submit your completed form or letter to USDA by: | mail: U.S. Department of Agriculture Office of the Assistant Secretary for Civil Rights 1400 Independence Avenue, SW Washington, D.C. 20250-9410; (2) fax: (202) 690-7442; or (3) e-mp. program.intake@usda.gov. USDA is an equal opportunity provider, employer, and lender.



Lonoke County, Arkansas



Common Land Unit

Non-Cropland; Cropland
Tract Boundary

Wetland Determination Identifiers

Restricted UseLimited Restrictions

Exempt from Conservation Compliance Provisions

Imagery Year: 2019

2021 Program Yea
Map Created June 04, 202

Farm 539! Tract 2784

Tract Cropland Total: 55.31 acres

United States Department of Agriculture (USDA) Farm Service Agency (FSA) maps are for FSA Program administration only. This map does not represent a legal survey or reflect actual ownership; rather it depicts the information provided directly from the producer and/or National Agricultural Imagery Program (NAIP) imagery. The producer accepts the data 'as is' and assumes all risks associated with its use. USDA-FSA assumes no responsibility for actual or consequential damage incurred as a result of any user's reliance on this data outside FSA Programs. Wetland identifiers do not represent the size, shape, or specific determination of the area. Refer to your original determination (CPA-026 and attached maps) for exact boundaries and determinations or contact USDA Natural Resources Conservation Service (NRCS).








































401 Autumn Road | Little Rock, AR 72211 501.374.3411 (office) | 501.421.0031 (fax)

 $in fo @lile real estate.com \mid www.lile real estate.com$



AGRICULTURE | RECREATION | TIMBERLAND

Traditional Brokerage + Sealed Bids + Consulting